

## CITY COUNCIL REGULAR MEETING AGENDA June 15, 2021 at 6:30 p.m. City's Website

City Council temporarily designated the location for regular, special and study session meetings to a virtual location until termination of the state of emergency or until rescinded.

The City of Kennewick broadcasts City Council meetings on the City's website at <u>https://www.go2kennewick.com/CouncilMeetingBroadcasts</u>. The City will be providing options for citizen comment via Zoom and the City's website (see more information under Visitors on the agenda.)

# 1. CALL TO ORDER

Roll Call/Pledge of Allegiance/Welcome

# HONORS & RECOGNITIONS

 Retirees Recognition - Neil Hines (36-years), Fernando Garcia (30-years), Scott Child (26-years), Tony Valdez (26-years) and Greg McCormick (11years)

# 2. APPROVAL OF AGENDA

# 3. CONSENT AGENDA

All matters listed within the Consent Agenda have been distributed to each member of the Kennewick City Council for reading and study, are considered to be routine, and will be enacted by one motion of the Council with no separate discussion.

- a. Minutes of Regular Meeting of June 1, 2021.
- b. Motion to approve Claims Rosters for the Toyota Center Operations Account for April 2021.
- c. Motion to approve Payroll Roster for May 31, 2021.
- d. Motion to authorize the Mayor to sign a revised Local Agency Agreement and Project Prospectus with the Washington State Department of Transportation (WSDOT) for P2111 Pedestrian Crossing Improvements Project.
- e. Motion the Mayor to sign the revised Local Agency Agreement and Project Prospectus with the Washington State Department of Transportation (WSDOT) for P2110 Photometric Data Collection & Study.
- f. Motion to authorize the Mayor (or in his absence Mayor Pro Tem) to sign the Final Plat of Southridge Estates Phase 4 contingent upon payment of fees and bodning for incomplete sidewalk and landscape work.
- g. Motion to authorize the Mayor (or in his absence the Mayor Pro Tem) to sign the final plat of Southridge Phase 10, contingent upon payment of fees and bonding for incomplete street and landscape work.
- h. Motion to authorize the Mayor to sign Addendum No.3 to the Purchase and Sale Agreement between the City of Kennewick and A.-1 Pearl Development Group, LLC.

# 4. VISITORS

The City asks all members of the public that would like to comment under the Visitors section of the agenda to fill out an online form at <a href="https://www.go2kennewick.com/VisitorsComments">https://www.go2kennewick.com/VisitorsComments</a> no later than 5:00 p.m. on Monday, June 14<sup>th</sup> to be included in the Council packet.

Interested parties may also submit written comments to P.O. Box 6108, Kennewick, WA 99336; or e-mail <u>clerkinfo@ci.kennewick.wa.us</u> no later than 5:00 p.m. on Monday, June 14<sup>th</sup> to be included in the Council packet.

If you wish to comment under the Visitors section during the meeting, please register at <u>https://us02web.zoom.us/webinar/register/WN\_xoMPGSGzQNW6vsiGGTD\_Cg</u>. Registrations must be received by 4:00 p.m. on Tuesday, June 15<sup>th</sup>.

# 5. ORDINANCES/RESOLUTIONS

a. (1) <u>Ordinance 5917</u>: Amending KMC 9.32.020 Relating to Drugs and Drug Paraphernalia
 (2) Ordinance 5918: Adding KMC 9.32.040 Relating to Drugs and Drug

Paraphernalia

# 6. PUBLIC HEARINGS/MEETINGS

The City asks all members of the public that would like to comment regarding items under Public Hearings/Meetings fill out an online form at <a href="https://www.go2kennewick.com/PublicHearing">https://www.go2kennewick.com/PublicHearing</a> no later than 4:30 p.m. on Monday, June 14<sup>th</sup> to be included in the Council packet.

Interested parties may also submit written comments to P.O. Box 6108, Kennewick, WA 99336; or e-mail <u>clerkinfo@ci.kennewick.wa.us</u> no later than 4:30 p.m. on Monday, June 14<sup>th</sup> to be included in the Council packet.

If you wish to comment on the public hearing during the meeting, please register at <u>https://us02web.zoom.us/webinar/register/WN\_xoMPGSGzQNW6vsiGGTD\_Cg</u>. Registrations must be received by 4:00 p.m. on Tuesday, June 15, 2021.

- a. <u>Resolution 21-08</u>: Six-Year Transportation Improvement Plan (2022-2027)
- 7. NEW BUSINESS
- 8. UNFINISHED BUSINESS
- 9. COUNCIL COMMENTS/DISCUSSION
- 10. ADJOURNMENT

#### 1. CALL TO ORDER

Mayor Don Britain called the meeting to order at 6:30 p.m.

Meeting was conducted through an online, virtual meeting platform. Councilmembers and staff joined remotely. City Council temporarily designated the location for regular, special and study session meetings to a virtual location until termination of the state of emergency or until rescinded.

City Council and Staff Present:

John Trumbo	Marie Mosley	Dan Legard	Bruce Mills
Bill McKay	Greg McCormick	lan Dezember	Krystal Townsend
Chuck Torelli	Christina Palmer	Chris Guerrero	Alisha Piper
Jim Millbauer	Lisa Beaton	Chad Michael	Steve Donovan
Brad Beauchamp	Cary Roe	Evelyn Lusignan	Matt Halitsky
Mayor Don Britain	Terri Wright	Corey Osborn	

Mr. Millbauer moved, seconded by Mr. Torelli to excuse the absence of Mayor Pro Tem Steve Lee. The motion passed.

Mayor Britain led the Pledge of Allegiance.

#### 2. APPROVAL OF AGENDA

Mr. Torelli moved, seconded by Mr. Millbauer to approve the Agenda as presented. The motion passed.

#### 3. APPROVAL OF CONSENT AGENDA

- a. Minutes of Regular Meeting of May 18, 2021.
- b. Motion to approve Claims Roster.
  - (1) General Claims Roster for April 24, 2021 to May 14, 2021.
  - (2) Columbia Park Golf Course Account for April 2021.
- c. Motion to approve Payroll Roster for May 15, 2021.
- d. Motion to set the date of June 15, 2021 for a public hearing to consider adoption of the Six-Year Transportation Improvement Plan (2022-2027).
- e. Motion to authorize the City Manager to sign the Amended and Restated Tri-Cities HOME Consortium Agreement for Program year 2020-2021-2022 and continuing.
- f. Motion to authorize the City Manager to sign the third Bi-Pin restated interlocal cooperation agreement.
- g. Motion to authorize the Mayor to sign the Final Plat Village at Southridge Phase 3 contingent upon the completion of outstanding Public Works and Planning requirements.
- h. Motion to authorize the City Manager to enter into and sign the Flag Plaza License Agreement with the Historic Downtown Kennewick Partnership.

Mr. Millbauer moved, seconded by Mr. Torelli to approve the Consent Agenda. The motion passed.

- 4. VISITORS None
- 5. ORDINANCE/RESOLUTIONS
  - a. <u>Ordinance 5913</u>: Change of Zone (COZ) 21-03 from Residential, Medium Density to Residential, High Density located west of S. Sherman Street & north of I-82. Greg McCormick, Planning Director reported.

#### ORDINANCE NO. 5913

AN ORDINANCE AMENDING THE ZONING CLASSIFICATION OF CERTAIN REAL PROPERTY WITHIN THE CITY OF KENNEWICK LOCATED AT WEST OF S SHERMAN STREET AND NORTH OF I-82 FROM RESIDENTIAL, MEDIUM DENSITY (RM) TO RESIDENTIAL, HIGH DENSITY (RH) (COZ 21-03, BENTON PUBLIC UTILITY DISTRICT, C/O EVAN EDWARDS)

Mr. Torelli moved, seconded by Mr. Millbauer to adopt Ordinance No. 5913. The motion passed.

b. <u>Ordinance 5914</u>: Change of Zone (COZ) 21-04 from Commercial, Community & Business Park to Residential, Medium Density located at 9757 W. Clearwater Avenue. Greg McCormick, Planning Director reported.

#### ORDINANCE NO. 5914

AN ORDINANCE AMENDING THE ZONING CLASSIFICATION OF CERTAIN REAL PROPERTY WITHIN THE CITY OF KENNEWICK LOCATED AT 9757 W CLEARWATER AVENUE AND W 10TH AVENUE FROM COMMERICAL, COMMUNITY (CC) AND BUSINESS PARK (BP) TO RESIDENTIAL, MEDIUM DENSITY TO (RM) (COZ 21-04, KNUTZEN ENGINEERING, C/O NATHAN MACHIELA)

Mr. Torelli moved, seconded by Mr. Millbauer to adopt Ordinance No. 5914. The motion passed.

c. <u>Ordinance 5915</u>: Change of Zone (COZ) 21-07 from Low Density Residential to Commercial located at 8541 & 8637 Bob Olson Pkwy. Greg McCormick, Planning Director reported.

#### ORDINANCE NO. 5915

AN ORDINANCE AMENDING THE ZONING CLASSIFICATION OF CERTAIN REAL PROPERTY WITHIN THE CITY OF KENNEWICK LOCATED AT 8541 & 8637 BOB OLSON PKWY FROM RESIDENTIAL, LOW DENSITY (RL) TO COMMERICAL, COMMUNITY (CC) (COZ 21-07, BAUDER YOUNG)

Mr. Millbauer moved, seconded by Mr. Torelli to adopt Ordinance No. 5915. The motion passed.

d. <u>Ordinance 5916</u>: Change of Zone (COZ) 21-06 from Low Density Residential to High Density Residential located 324 N Arthur St. Greg McCormick, Planning Director reported.

#### ORDINANCE NO. 5916

AN ORDINANCE AMENDING THE ZONING CLASSIFICATION OF CERTAIN REAL PROPERTY WITHIN THE CITY OF KENNEWICK LOCATED 324 N ARTHUR ST FROM RESIDENTIAL, LOW (RL) TO RESIDENTIAL, HIGH (RH) (COZ 21-06, EUGENE CRAMER)

Mr. Torelli moved, seconded by Mr. Millbauer to adopt Ordinance No. 5916. The motion passed.

- 6. PUBLIC HEARINGS/MEETINGS None
- 7. NEW BUSINESS
  - a. Comprehensive Plan Amendments Docket. Steve Donovan, Senior Planner reported.

<u>CPA 21-01</u> - Change 0.6887 acres from Low Density Residential (LDR) to Medium Density Residential (MDR) at 1831 W 19th Ave. Steve Donovan, Senior Planner reported.

Mr. Torelli moved, seconded by Mr. Millbauer to process CPA 21-01. The motion passed.

<u>CPA 21-02</u> - Change 0.96 acres from Low Density Residential (LDR) to Medium Density Residential (MDR) at 3321 W 10th Avenue. Steve Donovan, Senior Planner reported.

Mr. Millbauer moved, seconded by Mr. Torelli to process CPA 21-02. The motion passed.

<u>CPA 21-03</u> - Change 1.36 acres from Commercial (C) to High Density Residential (HDR) Address undetermined, parcel number 1-3399-201-1560-002. Steve Donovan, Senior Planner reported.

Mr. Torelli moved, seconded by Mr. Millbauer to process CPA 21-03. The motion passed.

<u>CPA 21-04</u> - Change 3.12 acres from Industrial (I) to Commercial (C) Address undetermined, parcel number 1-0689-201-1788-006, 1-0689-201-1788-003, and the western half of 1-0689-201-1788-002. Steve Donovan, Senior Planner reported.

Mr. Millbauer moved, seconded by Mr. Torelli to process CPA 21-04. The motion passed.

<u>CPA 21-05</u> - Change 0.46 acres from Commercial (C) to Medium Density Residential (MDR) located at 107 E 16th Avenue. Steve Donovan, Senior Planner reported.

Mr. Torelli moved, seconded by Mr. Millbauer to process CPA 21-05. The motion passed.

<u>CPA 21-06</u> - Change 14.60 acres from Commercial (C) to High Density Residential (HDR) located at 9496 W Clearwater Avenue. Steve Donovan, Senior Planner reported.

Mr. Millbauer moved, seconded by Mr. Torelli to process CPA 21-06. The motion passed.

<u>CPA 21-07</u> - Change 1.77 acres from Commercial (C) to Low Density Residential (LDR) at 1221, 1213 and 1201 N Irving Place. Steve Donovan, Senior Planner reported.

Mr. Torelli moved, seconded by Mr. Millbauer to process CPA 21-07. The motion passed.

<u>CPA 21-08</u> - Change 2.95 acres from Commercial (C) to High Density Residential (HDR) located at 18 W 12TH Place. Steve Donovan, Senior Planner reported.

Mr. Millbauer moved, seconded by Mr. Torelli to process CPA 21-08. The motion passed.

<u>CPA 21-09</u> - Change 4.58 acres from High Density Residential (HDR) to Commercial (C) located at 8125 Bob Olson Parkway. Steve Donovan, Senior Planner reported.

Mr. Torelli moved, seconded by Mr. Millbauer to process CPA 21-09. The motion passed.

<u>CPA 21-10</u> - Change 8.6 acres from Low Density Residential (LDR) to Commercial (C) located at 7723 Bob Olson Parkway. Steve Donovan, Senior Planner reported.

Mr. Millbauer moved, seconded by Mr. Torelli to process CPA 21-10. The motion passed.

<u>CPA 21-11</u> - Change 24.04 acres from Low Density Residential (LDR) to High Density Residential (HDR) located South of 7723 Bob Olson Parkway, Parcels 1-1889-100-0001-003 and 1-1889-100-0001-008. Steve Donovan, Senior Planner reported.

Mr. Torelli moved, seconded by Mr. Millbauer to process CPA 21-11. The motion passed.

<u>CPA 21-12</u> - Text amendments addressing nexus and rough proportionality related to required development regulations and mitigation of impacts Steve Donovan, Senior Planner reported.

Mr. Torelli moved, seconded by Mr. Millbauer to process CPA 21-12. The motion passed.

- 8. UNFINISHED BUSINESS None
- 9. COUNCIL COMMENTS/DISCUSSION

Council members reported on their respective activities.

10. ADJOURNMENT

Regular Meeting Minutes – June, 1, 2021 – Page 3

Meeting adjourned at 8:03 p.m.

Terri L. Wright, CMC City Clerk

Council Agend	<b>a</b> Agenda Item Number	3.b.	Council Date	06/15/2021	Consent Agenda 🗶
Coversheet	Agenda Item Type	General Busi			1
	Subject		r/Arena Accoun	ts	Ordinance/Reso
	Ordinance/Reso #		Contract #		Public Mtg / Hrg
	Project #		Permit #		Other
KENNEWICK	Department	Finance			Quasi-Judicial
Recommendation					<u></u>
Staff recommends that April 2021.	Council approve the Claim	s Rosters for th	ne Toyota Cente	er Operations and Box (	Office Accounts for
Motion for Considerat				( A 10004 ; 4	
of \$175,815.02, compri the amount of \$53,072.	Claims Rosters for the Toyc ised of check number 2179 .98. There was no Box Offi	5-21836 in the	amount of \$122	2,742.04 and electronic	
Summary None.					
Alternatives					
None.					
Fiscal Impact					
Total \$175,815.02.					
Through	Denise W Jun 09, 08:29:18 C			Attachments: Roster	
Dept Head Approval	Dan Le Jun 09, 09:19:25 (	-			
City Mgr Approval	Dan Le Jun 10, 11:06:37 (	-	1	Recording Required?	

Num	Date Name	Memo	Account	Paid Amount
21795	04/05/2021 Active Network- Maximum Solutions	Arena scheduling software update 2020	1006.1 · Sterling Operating Account	
4100169258	05/28/2020	Arena scheduling software update 2020	8005.20 · Computer and Other IT	-1,172.88
4100103200	00/20/2020	Alena solicading soliware aparte 2020	0000.20 Computer and Oaler II	-1,172.88
21796	04/05/2021 Adamson, Janine	LTS Coach-March 2021	1006.1 · Sterling Operating Account	
LTS-March 2021	03/01/2021	LTS Coach-March 2021	8065 · Contracted Labor	-100.00
				-100.00
21797	04/05/2021 Advanced Protection Services, Inc.		1006.1 · Sterling Operating Account	
R 127080	03/01/2021	Temperature Monitoring 3/1/21-3/31/21	8039FB · Sec & Fire Alarm, Food & Bev	-43.39
R 127081	03/01/2021	Vault Monitoring 3/1/21-3/31/21	8039 · Security & Fire Alarm System	-43.39
R 127079	03/01/2021	Fire Monitoring 3/1/21-3/31/21	8039 · Security & Fire Alarm System	-73.79
R 127078	03/01/2021	Ammonia Monitoring 3/1/21-3/31/21	8039 · Security & Fire Alarm System	-52.07
R 127077	03/01/2021	Fire Monitoring 3/1/21-3/31/21-Toyota Arena	8039 · Security & Fire Alarm System	-46.64
R 127625	04/01/2021	Toyota Arena Fire Monitoring 4/1/21-4/30/21	8039 · Security & Fire Alarm System	-46.64
R 127627	04/01/2021	Toyota Center Fire Monitoring 4/1/21-4/30/21	8039 · Security & Fire Alarm System	-73.79
R 127626	04/01/2021	Toyota Center Ammonia Monitoring 4/1/21-4/30/21	8039 · Security & Fire Alarm System	-52.07
R 127628	04/01/2021	Walk-In Temp Monitoring 4/1/21-4/30/21	8039FB · Sec & Fire Alarm, Food & Bev	-43.39
R 1027629	04/01/2021	Vault Security Monitoring 4/1/21-4/30/21	8039 · Security & Fire Alarm System	-43.39
				-518.56
21798	04/05/2021 Amerigas	0910002962	1006.1 · Sterling Operating Account	
3119808248	03/20/2021	Propane 105.4 @ 5.79 a Gallon	8033 · Propane	-623.06
				-623.06
21799	04/05/2021 Apollo Inc		1006.1 · Sterling Operating Account	
940033063	03/12/2021	Repair Circulation Pump	8041 · Repairs & Maintenance-Building	-933.89
940033222	03/24/2021	Add Refrigerant and Find Leak	8041 Repairs & Maintenance-Building	-379.13
940033266	03/29/2021	Work on Walk-In	8041FB · Repr & Maint Bldg, Food & Bev	-165.07
940033363	04/01/2021	HVAC Maintenance Contract	8038 · Repairs & Maintenance-HVAC	-1,902.67
54000000	04012021			-3,380.76
21800	04/05/2021 Avis Rent A Car System, Inc	Van Rental 3/12/19	1006.1 · Sterling Operating Account	
U318789951	03/01/2021	Van Rental 3/12/19	5073 · Reimbursed Outside Services	-149.76
				-149.76
21801	04/05/2021 Batteries Plus		1006.1 · Sterling Operating Account	
P37513432	03/10/2021	Batteries PO#3408	8098 · Supplies & Equipment	-281.14
P37716679	03/16/2021	Batteries PO#3409	8098 · Supplies & Equipment	-68.81
				-349.95
21802	04/05/2021 Benton PUD		1006.1 · Sterling Operating Account	
LGS-2/8/21-3/8/21	03/11/2021	Large General Services 2/8/21-3/8/21	8036.3 · Electricity	-11,164.73
SGS-2/8/21-3/8/21	03/11/2021	Small General Services 2/8/21-3/8/21		-11,164.73 -319.13
363-2/0/21-3/0/21	03/11/2021	Small General Services 2/6/21-3/6/21	8036.3 · Electricity	-319.13
				-11,403.00
21803	04/05/2021 Berry, Timothy	LTS Coach-March 2021	1006.1 · Sterling Operating Account	
MArch 2021	03/01/2021	LTS Coach-March 2021	8065 · Contracted Labor	-105.00
				-105.00
21804	04/05/2021 Bond, Craig	LTS Coach-March 2021	1006.1 · Sterling Operating Account	
March 2021	03/01/2021	LTS Coach-March 2021	8065 · Contracted Labor	-370.00
24995				-570.00
21805	04/05/2021 Bond, Jennifer		1006.1 · Sterling Operating Account	
LTS-March 2021	03/01/2021	Learn To Skate Administration-March 2021	8065 · Contracted Labor	-1,000.00
March 2021	03/01/2021	LTS Coach-March 2021	8065 · Contracted Labor	-340.00
				-1,340.00

Date Name Memo Paid Amount Num Account 04/05/2021 Brashear Electric, Inc. 21806 1006.1 · Sterling Operating Account 35749 03/02/2021 Troubleshoot and Replace Breaker 8041 · Repairs & Maintenance-Building -999.12 35784 03/04/2021 Replaced 2 Ballasts and a Breaker 8041 · Repairs & Maintenance-Building -296.21 -1,295.33 21807 04/05/2021 Canon Solutions America (Oce) BHA806 1006.1 · Sterling Operating Account 4035622336 03/01/2021 QHM07777-Maintenance and Usage 2/24/21-3/23/21 8007 · Printing & Copiers -87.78 -87.78 21808 04/05/2021 Cascade Natural Gas - COL TC Natural Gas Services 2/9/21-3/10/21 1006.1 · Sterling Operating Account 2/9/21-3/10/21 03/11/2021 TC Natural Gas Services 2/9/21-3/10/21 8036.2 · Natural Gas -820.98 -820.98 21809 04/05/2021 Cascade Natural Gas - ICE TA Natural Gas Services 2/9/21-3/10/21 1006.1 · Sterling Operating Account 2/9/21-3/10/21 03/11/2021 -1,960.07 TA Natural Gas Services 2/9/21-3/10/21 8036.2 · Natural Gas -1,960.07 21810 04/05/2021 Central Washington Refrigeration Ammonia and Labor 1006.1 · Sterling Operating Account 42708 02/16/2021 Ammonia and Labor 8104 · Ice-Related -4,907.36 -4,907.36 21811 04/05/2021 Chemsearch Water Treatment Program Contract 1006.1 · Sterling Operating Account -3,406.26 7309480 03/25/2021 Water Treatment Program Contract 8094 · Outside Services -3,406.26 21812 04/05/2021 City of Kennewick-Grounds Maintenance 1006.1 · Sterling Operating Account 14554 10/13/2020 3rd Quarter 2020 Ground Maintenance 8044 · Repairs & Maintenance-Grounds -5,490.45 12/31/2020 4th Quarter 2020 Ground Maintenance 8044 · Repairs & Maintenance-Grounds -7,320.60 014650 -12,811.05 21813 04/05/2021 City of Kennewick-MISC VOID: 1006.1 · Sterling Operating Account 0.00 21814 04/05/2021 Cougar Digital Marketing & Design LLC 1006.1 · Sterling Operating Account 7624 03/01/2021 Monthly Website Maintenance Plan 8003 · Non-Event Advertising -149.00 7757 04/01/2021 Monthly Website Maintenance 8003 · Non-Event Advertising -149.00 -298.00 21815 04/05/2021 Culligan 230326 1006.1 · Sterling Operating Account 108485 02/18/2021 Water Cooler Rentals 2/18/21-3/18/21 8098 · Supplies & Equipment -10.86 03/18/2021 Water Cooler Rental 3/18/21-4/18/21 109195 8098 · Supplies & Equipment -10.86 -21.72 21816 04/05/2021 Dependable Applince NW, LLC Pump, Swith, and Labor 1006.1 · Sterling Operating Account 03/16/2021 Pump, Swith, and Labor 82109 8041 · Repairs & Maintenance-Building -385.05 -385.05 21817 04/05/2021 Devfuzion 1006.1 · Sterling Operating Account 03/16/2021 16171 Replacement SSD for Music Computer 8005.20 · Computer and Other IT -65.15 W-16306 03/31/2021 Website Hosting-March 8094 · Outside Services -30.00 -95.15 21818 04/05/2021 Filta Frver Service 1006.1 · Sterling Operating Account Fryer Service 448-0062420 03/24/2021 8094FB · Outside Services - Food & Bev -208.51

-208 51

21819     04/05/2021 Grace McNally     LTS Coach-March 2021       March 2021     03/01/2021     LTS Coach-March 2021       21820     04/05/2021 Huber, Chelesa     Refund Hillsong tickets sold in box office       Refund Hillsong Tix     04/05/2021     Refund Hillsong tickets sold in box office	1006.1 · Sterling Operating Account         8065 · Contracted Labor         1006.1 · Sterling Operating Account         3020 · Accrued Accounts Payable         1006.1 · Sterling Operating Account         8065 · Contracted Labor	-100.00 -100.00 -329.00 -329.00
21820 04/05/2021 Huber, Chelesa Refund Hillsong tickets sold in box office	1006.1 · Sterling Operating Account 3020 · Accrued Accounts Payable 1006.1 · Sterling Operating Account	-100.00 -329.00 -329.00
21820 04/05/2021 Huber, Chelesa Refund Hillsong tickets sold in box office	1006.1 · Sterling Operating Account 3020 · Accrued Accounts Payable 1006.1 · Sterling Operating Account	-100.00 -329.00 -329.00
	3020 · Accrued Accounts Payable	-329.00
Refund Hillsong Tix 04/05/2021 Refund Hillsong tickets sold in box office	1006.1 · Sterling Operating Account	-329.00
		75 00
21821 04/05/2021 Jessica Boyd LTS Coach-March 2021	8065 · Contracted Labor	75 00
March 2021 03/01/2021 LTS Coach-March 2021		-75.00 -75.00
		-75.00
21822 04/05/2021 Lachut, James Refund Ams tickets for 2/14 game	1006.1 · Sterling Operating Account	
Ams Ticket Refund     04/05/2021     Refund tix for 2/14/20 Ams game	3020 · Accrued Accounts Payable	-34.00
		-04.00
21823 04/05/2021 Lowe's Commercial Services	1006.1 · Sterling Operating Account	
16408         02/09/2021         Supplies for Build Repairs PO# 3406	8098 · Supplies & Equipment	-59.12
16526 02/10/2021 Supplies for Build Repairs PO# 3406	8098 · Supplies & Equipment	-71.12
25078         02/11/2021         Supplies for Build Repairs PO# 3406           16767         02/22/2021         Supplies for Build Repairs PO# 3406	8098 · Supplies & Equipment 8098 · Supplies & Equipment	-76.48 -100.77
16307         02/26/2021         Supplies for Build Repairs PO# 3406	8098 · Supplies & Equipment	-76.89
16513         02/27/2021         Supplies for Repairs to TC         PO 3406	8098 · Supplies & Equipment	-46.36
16420 03/05/2021 Supplies for Repairs to TC PO 3406	8098 · Supplies & Equipment	-45.41
16083 03/15/2021 Supplies for Repairs to TC PO 3406	8098 · Supplies & Equipment	-96.13
16255 03/22/2021 Supplies for Repairs to TC PO 3406	8098 · Supplies & Equipment	-19.74
16752 03/24/2021 Parts for building Repais PO# 3604	8098 · Supplies & Equipment	-55.03
16760 03/24/2021 Parts for building Repais PO# 3604	8098 · Supplies & Equipment	-12.38
16865 03/25/2021 Parts for building Repais PO# 3604	8098 · Supplies & Equipment	-20.60
		-680.03
21824 04/05/2021 Melvin, Alta Refund tickets for missed BWay dinners	1006.1 · Sterling Operating Account	
Refund BWay dinners 04/05/2021 Refund tickets for missed BWay dinners	3020 · Accrued Accounts Payable	-120.00
		-120.00
21825 04/05/2021 Oxarc Repair and Recharge Fire Extinguishers	1006.1 · Sterling Operating Account	
31213506 03/24/2021 Repair and Recharge Fire Extinguishers	8041 · Repairs & Maintenance-Building	-802.93
21826 04/05/2021 Roto-Rooter Locker Room Toilet Repairs and Replaceme	1006.4 . Storling Operating Account	
21373779 03/03/2021 Locker Room Toilet Repairs and Replacement	8041 · Repairs & Maintenance-Building	-1,561.13 -1,561.13
21827 04/05/2021 Schindler Elevator Corp. 1061995	1006.1 · Sterling Operating Account	
8105595509 04/01/2021 Elevator Contract 4/1/2021-3/31/2022	8094 · Outside Services	-5,823.09
		-5,823.09
21828 04/05/2021 Sellereite, April Refund Ams tickets for 3/13 game	1006.1 · Sterling Operating Account	
Ams Ticket Refund 04/05/2021 Refund tix for 3/13/20 Ams game	3020 · Accrued Accounts Payable	-34.00
		-34.00
21829 04/05/2021 Spectrum Business	1006.1 · Sterling Operating Account	
0883924022621 02/26/2021 Internet Service 2/26/21-3/25/21	8034.3 · Internet	-1,719.98
Voice Service 2/26/21-3/25/21	8034.1 · Telephone	-900.10
0883924032621 03/26/2021 Internet Services 3/26/21-4/25/21	8034.3 · Internet	-1,719.98
Phone Services 3/26/21-4/25/21	8034.1 · Telephone	-900.62
		-5,240.68

Num	Date Name	Memo	Account	Paid Amount
21830	04/05/2021 Sunbelt Rentals	ManLift Rental	1006.1 · Sterling Operating Account	
111296169-0001	03/16/2021	ManLift Rental	8096 · Rental Equipment	-520.48
				020.10
21831	04/05/2021 US Foods	VOID:	1006.1 · Sterling Operating Account	
				0.00
21832	04/05/2021 VenuWorks, Inc.		1006.1 · Sterling Operating Account	
17071	03/01/2021	March 2021 Management Fee	8124 · VenuWorks Management Fee	-9,809.04
17099	04/01/2021	April 2021 Management Fee	8124 · VenuWorks Management Fee	-9,809.04
				-19,618.08
21833	04/05/2021 Vistar Corporation		1006.1 · Sterling Operating Account	
60176828	03/17/2021	Food Order	1400.1 · Inventory-Food	-162.11
60176829	03/17/2021	Order Number 66998602-1	1400.1 Inventory-Food	-62.85
60176831	03/17/2021	Food Order 66998611-1	1400.1 · Inventory-Food	-36.42
60234361	03/24/2021	Food Order 67087067-1	1400.1 · Inventory-Food	-415.55
				-676.93
21834	04/05/2021 Weaver Exterminating Service, Inc.		1006.1 · Sterling Operating Account	
583551	02/16/2021	Monthly Pest/Rodent Service	8094 · Outside Services	-255.21
583549	02/16/2021	Monthly Pest/Rodent Service-TA	8094 · Outside Services	-127.06
583895 583893	03/16/2021 03/16/2021	Monthly Pest/Rodent Service	8094 · Outside Services 8094 · Outside Services	-255.21 -127.06
203093	03/16/2021	Monthly Pest/Rodent Service-TA	8094 · Outside Services	-764.54
21835	04/05/2021 City of Kennewick-MISC		1006.1 · Sterling Operating Account	
2.000				
14529	09/25/2020	3RD QTR Leasehold Tax	2203 · Leasehold Tax Payable-COK	-1,334.94
14552	10/13/2020	Property Insurance Allocation	1610 · Prepaid Insurance	-29,066.44
014558	10/20/2020	Annual Audit	8092 · Professional Fees	-7,500.00
014559	10/21/2020	Leasehold Tax for Toyota Center Concessionaires- 9/1/20-8/31/21	2203 · Leasehold Tax Payable-COK	-724.08
14621	12/29/2020	4th QTR Leasehold Tax	2203 · Leasehold Tax Payable-COK	-1,334.94 -39,960.40
				-55,500.40
21836	04/07/2021 US Foods	Food Order	1006.1 · Sterling Operating Account	
9793888	05/01/2020 US Foods	Food Order 3/10/20	2000 · Accounts Payable-Operations	0.00
9793889	05/01/2020 US Foods	Food Order 3/10/20	2000 · Accounts Payable-Operations	0.00
90093	03/24/2021	Food Order	1400.1 · Inventory-Food	-510.66
				-510.66
EFT	04/01/2021 King Beverage Inc.	Beer Order Invoice 2327039	1006.1 · Sterling Operating Account	
		Beer Order Invoice 2327039	1400.2 · Inventory-Beer	-626.18
			1400.2 Inventory-Deer	-626.18
WIRE	04/05/2021 Ticketmaster.	TM refunds requested through 4/1/2021	1006.1 · Sterling Operating Account	
		TM refunds requested through 4/1/2021	3601 · Unearned Revenue-Ticket Sales	-27,581.50
		TM refunds requested through 4/1/2021	3601.10 · Unearned Revenue-Facility Fees	-824.00
		TM refunds requested through 4/1/2021	5026 · Ticketing Commission	-7,068.16
				-35,473.66
ONLINE	04/08/2021 Sterling Change	Change Request 4/8/2021 - vault balance \$27,000	1006.1 · Sterling Operating Account	
		Change Request 4/8/2021 - vault balance \$27,000	1121 · Vault Cash-F&B	-15,000.00
				-15,000.00
EFT	04/14/2021 King Beverage	Beer Order 2332218	1006.1 · Sterling Operating Account	
		Beer Order 2332218	1400.2 · Inventory-Beer	-204.40
				-204.40

Num	Date Name	April 2021 Memo	Account	Paid Amount
AUTO	04/30/2021 American Payment Solutions	Credit card processing Apr 2021	1006.1 · Sterling Operating Account	
		Credit card processing Apr 2021	8109 · Credit Card Fees	-283.69 -283.69
ACH	04/30/2021 Revel Systems	Merchant Fees - Toyota Arena - Mar 2021	1006.1 · Sterling Operating Account	
		Merchant Fees - Toyota Arena - Mar 2021	8098.1 · Supplies & Equipment-F&B	-347.47
АСН	04/30/2021 Revel Systems	Merchant Fees - Toyota Arena - Apr 2021	1006.1 · Sterling Operating Account	
		Merchant Fees - Toyota Arena - Apr 2021	8098.1 · Supplies & Equipment-F&B	-244.53 -244.53
AUTO	04/30/2021 Ignite Payment Systems	Card processing fees - TOYO Apr 2021	1006.1 · Sterling Operating Account	
		Card processing fees - TOYO Apr 2021 Card processing fees - ARENA Apr 2021	8109 · Credit Card Fees 8109 · Credit Card Fees	-55.80 -33.45 -89.25
ONLINE	04/30/2021 Revel Systems	POS Fees - Toyota Center - Mar 2021	1006.1 · Sterling Operating Account	
		POS Fees - Toyota Center - Mar 2021	8098.1 · Supplies & Equipment-F&B	-393.90 -393.90
ONLINE	04/30/2021 Revel Systems	POS Fees - Toyota Center - Apr 2021	1006.1 · Sterling Operating Account	
		POS Fees - Toyota Center - Apr 2021	8098.1 · Supplies & Equipment-F&B	-409.90 -409.90
		Total Paid	\$ 175,815.02	2

I, Dan Legard, Finance Director, do hereby certify that the merchandise or services hereinbefore specified have been received, that any advance payment is due and payable pursuant to a contract or is available as an option for full or partial fulfillment of a contractual obligation and that the vouchers listed above are approved for payment this day.

Dan Jegal

Dan Legard, Finance Director

The payments on this claims roster are comprised of the following:

Check numbers 21795-21836		\$	122,742.04
Electronic transfers			53,072.98
	Total	\$	175,815.02

Exceptions:

Council Agenda	Agenda Item Number	3.c.	Council Date	06/15/2021	Consent Agenda 🗶
Coversheet	Agenda Item Type	General Busi	ness Item		Ordinanaa/Daaa
	Subject		r for PPE 5/31/2	.021	Ordinance/Reso
	Ordinance/Reso #		Contract #		Public Mtg / Hrg
	Project #		Permit #		Other 🗌
KENNEW CK	Department	Finance		<b>-</b>	Quasi-Judicial
Recommendation	1				-
That council approve the					
Motion for Considerati					
	Payroll Roster in the amour 192112 through 192543.	it of \$2,093,17	1.08 comprised	of check numbers 7508	5 through 75101 and
Summary					
Alternatives					
None.					
Fiscal Impact					
Total \$2,093,171.08.					
Through				Attachments: payroll roster	
Dept Head Approval	Dan Le Jun 03, 10:49:42 (				
City Mgr Approval	Dan Le Jun 10, 11:08:24 (		1	Recording Required?	

June 15, 2021

All	Departments:
-----	--------------

I. Dan Legard, Finance Director, at the dir	ection of the Council, do hereby certify that the Payroll herei	
	Total Benefits Grand Total	\$2,093,171.08
		293,013.68
WA Family Leave		2,397.01
Social Security (FICA)		103,283.72
Retirement		145,466.39
Medical Retirement Account		3,412.50
Industrial Insurance		38,454.06
Benefits:		1,000,137.40
	Total Salaries and Wages	1,800,157.40
	Subtotal Other Funds	702,337.08
WATER & SEWER		174,013.54
STORMWATER UTILITY		20,880.07
MEDICAL SERVICES RISK MANAGEMENT		362,919.94 3,699.68
		12,636.37
		67,258.43
COMMUNITY DEVELOPMENT		4,125.98
BUILDING SAFETY		46,648.24
BI-PIN		10,154.83
	Subtotal Street Fund	46,866.61
TRAFFIC		20,282.11
STREETS		26,584.50
		1,050,953.71
POLICE	Subtotal General Fund	514,153.02
MANAGEMENT SERVICES		83,602.98
		23,254.84
FIRE		143,100.53
FINANCE		49,681.33
FACILITIES & GROUNDS		90,044.24
ENGINEERING		51,802.91
EMPLOYEE & COMMUNITY RELATION	S	41,777.06
COMMUNITY PLANNING & ECONOMIC	DEVELOPMENT	27,844.19
CIVIL SERVICE		3,132.00
CITY MANAGER		12,803.09
ADMINISTRATIVE TEAM CITY COUNCIL		4,612.50

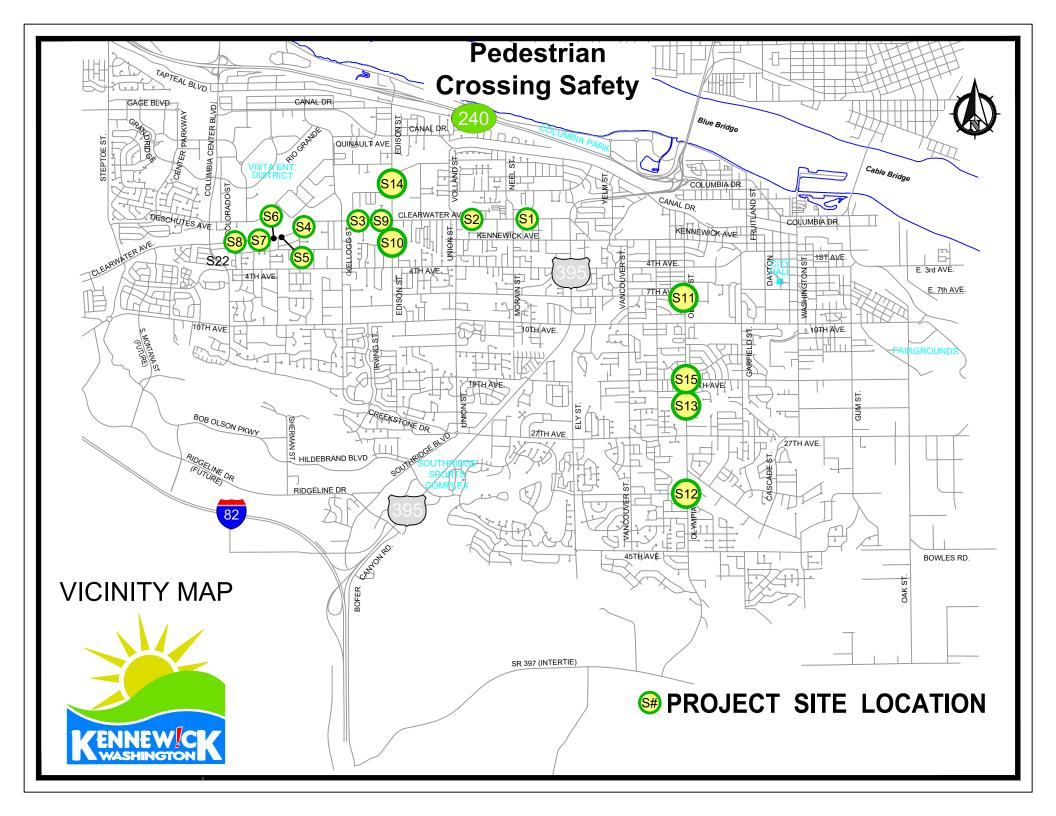
is approved for payment in the amount of \$2,093,171.08 comprised of check numbers 75085 through 75101 and direct deposit numbers 192112 through 192543.

Approved for payment: Dan al

Dan Legard, Finance Director

May 31, 2021

Council Agenda	Agenda Item Number	3.d.	Council Date	06/15/2021	Consent Agenda 🗶
Coversheet	Agenda Item Type	Contract/Agree	ment/Lease	L	1 _
	Subject	Pedestrian Cro		ments Proiect	Ordinance/Reso
	, Ordinance/Reso #		Contract #	-	Public Mtg / Hrg
	Project #	P2111	Permit #		Other
KENNEWICK	Department	Public Works			Quasi-Judicial
					]
Recommendation That City Council authoriz	ze the Mayor to sign a rev			t and Project Prospectu	s with the Washington
State Department of Tran	, ,	•			
Motion for Consideration	<u>n</u>				
I move to authorize the M Department of Transporta				•	e Washington State
<u>Summary</u>					
Staff was successful in ac of a City-wide Pedestrian improvements including F Fifteen locations have bee four (4) on Olympia St. (S Total project cost is estim \$56,100 and will be perfo Transportation and the Pr This item was presented to that this specific Safety P	Crossing Improvements Rectangular Rapid Flashi en identified for improver see attached map) nated at \$860,000. The a rmed by in-house staff. roject Prospectus are req to Council at the May 18t	Project. The sc ng Beacons (RR nents, which inc ttached agreem A Local Agency juired to be exec	ope of work in FBs), pedestri- lude nine (9) of ent is only for the Agreement with suted in order the a City match.	cludes installing pedestri ian refuge islands, and p in Clearwater Ave., two the Design Phase, which th the Washington State o obligate Federal dolla Since then, the State wa	rian crossing pavement markings. (2) on Edison St., and h is estimated at e Department of rs for this project.
Alternetivee					
Alternatives None.					
Fiscal Impact					
Federal Grant: \$56,100					
Local Match: None					
	Heath M	ellotte			
Through	Jun 09, 06:29:16 0			Attachments: Map	
Dept Head Approval	Cary F Jun 09, 09:32:49 0			Prospectus Agreement	
City Mgr Approval	Dan Le Jun 10, 11:13:48 (	-		Recording	
				Required?	





# Local Agency Federal Aid Project Prospectus

		Pre	fix		Rou	te	( )			Dat	te 6/7	5/7/2021	
Federal Aid Project Nur		H	SIP						DUN	IS Numbe	er 040	)187544	
Local Agen Project Nur						(	WSDOT Use Only	)		I Employe			
AgencyCA AgencyFederal Program TitleCity of Kennewick✓ YesNo✓ 20.205Other													
Project Title	9					Start La	iitude N va			Start Loi	ngitude	w various	
Pedestri	an Cros	ssing	Safety				tude Nva				0	w various	
Project Terr	mini From	n-To				Nearest	City Name	:				Project Zip	p Code (+4)
Various	(City-v	wide)	Various	(City-wide)		Kenn	ewick					99336-	0108
Begin Mile	Post Er	nd Mile	Post	Length of Projec City-wide	t				d Type .ocal 🔲 Lo	cal Force	s 🗌 St	ate 🗌 Rail	road
Route ID	Be	egin Mi	ile Point	End Mile Point		City Nu 0610	mber	Coun 03	ty Number	County Bento			
WSDOT Re	eaion		Legislative Distric	 t(s)		0010	Congress		)istrict(s)	Dente	<u> </u>	Urban Area	Number
South Centra	•		8	(0)			4		101101(0)			4	
		Тс	otal	Local A	aei	ncv					Р	hase St	art
Phase		tima	ted Cost	Fund	ding	3			al Funds		_	Date	
			undred Dollar)	(Nearest Hur \$0	ndred	Dollar) (Nearest Hundred Dollar) \$56,100		,	/lonth		Year 2021		
P.E. R/W	\$56,10	0		\$0			\$30,100		J	une		2021	
Const.	\$804,8	300		\$0			\$804,800			N	lovem	her	2021
Total	\$860,9			\$0		\$860,900							
[			isting Facili	i <b>ty</b> (Existing [	Desi	gn and	Present	Cond	lition)				
Roadway V	Vidth					Nu	imber of La	nes					
varies						V	aries						
City-wid	le existi	ing o	r non existent	pedestrian cr	ossi	ng on i	major art	terial	roads.				
Descrip	otion o	of Pro	oposed Wo	rk									
Description	of Propos	sed Wo	ork (Attach additio	nal sheet(s) if nec	essar	ry)							
			ossing improv		ding	Recta	ngular R	apid	Flashing	Beacon	ns (RF	RFB's), pe	edestrian
refuge is	slands,	and p	bavement mar	kings.									
	cu Conta	ot Doro	on		Titlo						Dhono		
Local Agency Contact PersonTitlePhoneJoseph SteinbockEngineering Technician II509 585-4437													
Mailing Address     City     State     Zip Code													
PO Box	6108					Kei	nnewick				WA	99336-	0108
			By										
Project F	Prospec	ctus					Approving	g Autho	ority		-		
			Title Cary M. Roe. PE, Public Works Director				Date						

Agency			ct Title	~ ^			Date		
City of Kennewick		Ped	estrian Crossi	ng Safet	У		6/7/2	2021	
Type of Proposed Work									
Project Type (Check all that Apply)				Roadway	y Width	Numb	er of L	anes	
New Construction Path / Tra	il	il 3-R Varies					es		
Reconstruction 🖌 Pedestria	n / Facilit	ies	2-R						
Railroad Parking			Other						
Bridge									
Geometric Design Data				·					
Description		Thr	ough Route			Crossr	oad		
			✓ Principal	Arterial		ПР	rinci	pal Artei	rial
Fadaral			Minor Art					Arterial	
Federal	<b>√</b> Urba				🖌 Urban	Пс	olled	tor	
Functional	Rura		Major Co	llector	Rural		laior	Collecto	or
Classification	∐ NHS		Minor Co		NHS	_		Collecto	
								Access	
Terrain	FI	at 🗌		untain	✓ Flat		_	Mountaii	n
Posted Speed	Varies				Varies				
Design Speed									
Existing ADT	Varies				Varies				
Design Year ADT									
Design Year									
Design Hourly Volume (DHV)									
Performance of Work									
Preliminary Engineering Will Be Performed By						Others		Agency	
City of Kennewick						0	%	100	%
Construction Will Be Performed By						Contract		Agency	
(TBD)						100	%	0	%
Environmental Classification									
Class I - Environmental Impact Sta	atement (	EIS)	✓ Class	II - Cate	gorically Exc	luded (C	CE)		
Project Involves NEPA/SEPA S Interagency Agreement	Section 40	)4		ojects Re ocument	equiring Doc ed CE)	umentat	ion		
Class III - Environmental Assessm	nent (EA)								
Project Involves NEPA/SEPA S	Section 40	)4							
Environmental Considerations									
None									

Right of Way         Image: Contract can be accomplished within the exiting right of way.         Utilities       Railroad         Image: Contract can be accomplished within the exiting right of way.       Image: Contract can be accomplished within the exiting right of way.         Utilities       Railroad         Image: Contract can be accomplished within the exiting right of way.       Image: Contract can be accomplished within the exiting right of way.         Utilities       Railroad         Image: Contract can be accompleted prior to the start of the construction contract       Image: Contract construction contract         Image: Contract can be accompleted in coordination with the construction contract       Image: Contract can be accompleted in coordination with the construction contract         Image: Contract can be accompleted within 3.2 kilometers (2 miles) of the proposed project? Image: Contract can be accompleted within 3.2 kilometers (2 miles) of the proposed project? Image: Contract can be accompleted in coordination with the construction contract         FAA Involvement       Is any airport located within 3.2 kilometers (2 miles) of the proposed project? Image: Contract can be accompleted in coordination can be accompleted in coordination can be accompleted project? Image: Contract can be accompleted in coordination can can be accompleted in coordination can can b	Agency City of Kennewick		Projec Pede	t Title estrian Crossin	g Safety	Date 6/7/2021		
Iv No Right of Way Needed       All construction required by the contract can be accomplished within the exiting right of way.       Right of Way Needed         Iv No Relocation       Relocation       Relocation Required         Iv No Relocation       Iv No Relocation       Relocation Required         Iv No Relocation       Iv No Relocation       Iv No Relocation         Iv No Relocation       Iv No Relocation       Iv No Relocation         Iv No Relocation       Iv No Relocation       Iv No Relocation         Iv No Relocation       Iv No Relocation       Iv No Relocation         Iv No Relocation       Iv No Relocation       Iv No Relocation         Iv No Relocation       Iv No Relocation       Iv No Relocation contract         Iv Nork will be completed in coordination       Iv No relivent will be completed in coordination       Ive construction contract         Description of Utility Relocation or Adjustments and Existing Mejor Structures Involved in the Project       None         FAA Involvement       Is any airport located within 3.2 kilometers (2 miles) of the proposed project?       Yes       No         Remarks       None       Ive No       Ive No       Ive No       Ive No         This project has been reviewed by the legislative body of the administration agency or agencies, or it's designee, and is not inconsistent with the agency's comprehensive plan for community development. Agency M	Right of Way							
☐ No utility work required       ☐ No railroad work required         ☐ All utility work will be completed prior to the start of the construction contract       ☐ All railroad work will be completed prior to the start of the construction contract         ☑ All utility work will be completed in coordination       ☐ All railroad work will be completed in coordination         ☑ All utility work will be completed in coordination       ☐ All railroad work will be completed in coordination with the construction contract         Description of Utility Relocation or Adjustments and Existing Major Structures Involved in the Project       None         FAA Involvement       Is any airport located within 3.2 kilometers (2 miles) of the proposed project? ☐ Yes ☑ No         Remarks       None	<ul> <li>✓ No Right of Way Needed</li> <li>* All construction required by the contract can be accomplished</li> </ul>							
All utility work will be completed prior to the start of the construction contract       All railroad work will be completed prior to the start of the construction contract         All utility work will be completed in coordination with the construction contract       In utility work will be completed in coordination with the construction contract         Description of Utility Relocation or Adjustments and Existing Major Structures Involved in the Project       None         FAA Involvement       Is any airport located within 3.2 kilometers (2 miles) of the proposed project? Yes       No         Remarks       None       None       No         This project has been reviewed by the legislative body of the administration agency or agencies, or it's designee, and is not inconsistent with the agency's comprehensive plan for community development. Agency Mayor Don Britain, City of Kcnncwick	Utilities			Railroad	·			
Image: Construction contract       Image: Construction contract	No utility work required			🖌 No railroa	d work required			
with the construction contract       with the construction contract         Description of Utility Relocation or Adjustments and Existing Major Structures Involved in the Project         None         FAA Involvement         Is any airport located within 3.2 kilometers (2 miles) of the proposed project? Yes         Remarks         None	All utility work will be completed prio of the construction contract	r to the s	start	All railroad	d work will be completed pruction contract	prior to the start of		
None         FAA Involvement         Is any airport located within 3.2 kilometers (2 miles) of the proposed project? ☐ Yes ✓ No         Remarks         None         This project has been reviewed by the legislative body of the administration agency or agencies, or it's designee, and is not inconsistent with the agency's comprehensive plan for community development.         Agency Mayor Don Britain, City of Kennewick         By	All utility work will be completed in construction contract	oordinati	on			ed in coordination		
Is any airport located within 3.2 kilometers (2 miles) of the proposed project? ☐ Yes ✓ No Remarks None This project has been reviewed by the legislative body of the administration agency or agencies, or it's designee, and is not inconsistent with the agency's comprehensive plan for community development. Agency Mayor Don Britain, City of Kennewick By								
Remarks None This project has been reviewed by the legislative body of the administration agency or agencies, or it's designee, and is not inconsistent with the agency's comprehensive plan for community development. Agency Mayor Don Britain, City of Kennewick By		ore (2 mi	iles)	of the propose	nd project?			
None This project has been reviewed by the legislative body of the administration agency or agencies, or it's designee, and is not inconsistent with the agency's comprehensive plan for community development. Agency Mayor Don Britain, City of Kennewick By						,		
designee, and is not inconsistent with the agency's comprehensive plan for community development.           Agency         Mayor Don Britain, City of Kennewick           By								
Agency Mayor Don Britain, City of Kennewick By	This project has been reviewed by the legislative body of the administration agency or agencies, or it's designed, and is not inconsistent with the agency's comprehensive plan for community development.							
	Agenc	y Mayor	r Dor	n Britain, City	of Kennewick	opinoni.		



Agency City of Kennewick

### Address PO Box 6108 Kennewick, WA 99336

# **Local Agency Agreement**

Length Various (City-wide)

CFDA No. 20.205 (Catalog or Federal Domestic Assistance)

#### Project No.

# Agreement No.

#### For OSC WSDOT Use Only

The Local Agency having complied, or hereby agreeing to comply, with the terms and conditions set forth in (1) Title 23, U.S. Code Highways, (2) the regulations issued pursuant thereto, (3) 2 CFR Part 200, (4) 2 CFR Part 180 – certifying that the local agency is not excluded from receiving Federal funds by a Federal suspension or debarment, (5) the policies and procedures promulgated by the Washington State Department of Transportation, and (6) the federal aid project agreement entered into between the State and Federal Government, relative to the above project, the Washington State Department of Transportation. Federal funds which are to be obligated for the project may not exceed the amount shown herein on line r, column 3, without written authority by the State, subject to the approval of the Federal Highway Administration. All project costs not reimbursed by the Federal Government shall be the responsibility of the Local Agency.

#### **Project Description**

Name Pedestrian Crossing Safety

<sub>Termini</sub> Various

#### **Description of Work**

Install pedestrian crossing improvements including Rectangular Rapid Flashing Beacons (RRFB's), pedestrian refuge islands, and pavement markings.

Project Agre	eement End Date 12/31/2024	Claiming Ind	Claiming Indirect Cost Rate						
	dvertisement Date		✓ Yes	✓ Yes 🗌 No					
		Estimate of Funding							
	Type of Work	(1) Estimated Total Project Funds	(2) Estimated Agency Funds	(3) Estimated Federal Funds					
PE	a. Agency	55,600.00	T UIIUS	55,600.00					
100 %	b. Other								
Federal Aid	<u>c. Other</u>								
Participation	d. State	500.00		500.00					
Ratio for PE	e. Total PE Cost Estimate (a+b+c+d)	56,100.00	0.00	56,100.00					
Right of Way	f. Agency								
%	g. Other								
Federal Aid	h. Other								
Participation Ratio for RW	i. State								
	j. Total R/W Cost Estimate (f+g+h+i)	0.00	0.00	0.00					
Construction	k Contract								
%	I. Other								
	m. Other								
Federal Aid	n. Other								
Participation Ratio for CN	o. Agency								
Ratio for CIV	p. State								
	q. Total CN Cost Estimate (k+l+m+n+o+p)	0.00	0.00	0.00					
	r. Total Project Cost Estimate (e+j+q)	56,100.00	0.00	56,100.00					

Agency Official By Washington State Department of Transportation By Director, Local Program

Date Executed

Title Don Britain, Mayor

DOT Form 140-039 Revised 12/2020

# **Construction Method of Financing (Check Method Selected)**

#### State Ad and Award

Method A - Advance Payment - Agency Share of total construction cost (based on contract award) Method B - Withhold from gas tax the Agency's share of total construction coast (line 5, column 2) in the amount of

at \$

per month for

months.

#### Local Force or Local Ad and Award

\$

✓ Method C - Agency cost incurred with partial reimbursement

The Local Agency further stipulates that pursuant to said Title 23, regulations and policies and procedures, and as a condition to payment of the federal funds obligated, it accepts and will comply with the applicable provisions set forth below. Adopted by official action on

, Resolution/Ordinance No.

### **Provisions**

#### I. Scope of Work

The Agency shall provide all the work, labor, materials, and services necessary to perform the project which is described and set forth in detail in the "Project Description" and "Type of Work."

When the State acts for and on behalf of the Agency, the State shall be deemed an agent of the Agency and shall perform the services described and indicated in "Type of Work" on the face of this agreement, in accordance with plans and specifications as proposed by the Agency and approved by the State and the Federal Highway Administration.

When the State acts for the Agency but is not subject to the right of control by the Agency, the State shall have the right to perform the work subject to the ordinary procedures of the State and Federal Highway Administration.

#### II. Delegation of Authority

The State is willing to fulfill the responsibilities to the Federal Government by the administration of this project. The Agency agrees that the State shall have the full authority to carry out this administration. The State shall review, process, and approve documents required for federal aid reimbursement in accordance with federal requirements. If the State advertises and awards the contract, the State will further act for the Agency in all matters concerning the project as requested by the Agency. If the Local Agency advertises and awards the project, the State shall review the work to ensure conformity with the approved plans and specifications.

#### III. Project Administration

Certain types of work and services shall be provided by the State on this project as requested by the Agency and described in the Type of Work above. In addition, the State will furnish qualified personnel for the supervision and inspection of the work in progress. On Local Agency advertised and awarded projects, the supervision and inspection shall be limited to ensuring all work is in conformance with approved plans, specifications, and federal aid requirements. The salary of such engineer or other supervisor and all other salaries and costs incurred by State forces upon the project will be considered a cost thereof. All costs related to this project incurred by employees of the State in the customary manner on highway payrolls and vouchers shall be charged as costs of the project.

#### IV. Availability of Records

All project records in support of all costs incurred and actual expenditures kept by the Agency are to be maintained in accordance with local government accounting procedures prescribed by the Washington State Auditor's Office, the U.S. Department of Transportation, and the Washington State Department of Transportation. The records shall be open to inspection by the State and Federal Government at all reasonable times and shall be retained and made available for such inspection for a period of not less than three years from the final payment of any federal aid funds to the Agency. Copies of said records shall be furnished to the State and/or Federal Government upon request.

#### V. Compliance with Provisions

The Agency shall not incur any federal aid participation costs on any classification of work on this project until authorized in writing by the State for each classification. The classifications of work for projects are:

- 1. Preliminary engineering.
- 2. Right of way acquisition.
- 3. Project construction.

Once written authorization is given, the Agency agrees to show continuous progress through monthly billings. Failure to show continuous progress may result the Agency's project becoming inactive, as described in 23 CFR 630, and subject to de-obligation of federal aid funds and/or agreement closure.

If right of way acquisition, or actual construction of the road for which preliminary engineering is undertaken is not started by the close of the tenth fiscal year following the fiscal year in which preliminary engineering phase was authorized, the Agency will repay to the State the sum or sums of federal funds paid to the Agency under the terms of this agreement (see Section IX).

If actual construction of the road for which right of way has been purchased is not started by the close of the tenth fiscal year following the fiscal year in which the right of way phase was authorized, the Agency will repay to the State the sum or sums of federal funds paid to the Agency under the terms of this agreement (see Section IX).

The Agency agrees that all stages of construction necessary to provide the initially planned complete facility within the limits of this project will conform to at least the minimum values set by approved statewide design standards applicable to this class of highways, even though such additional work is financed without federal aid participation.

The Agency agrees that on federal aid highway construction projects, the current federal aid regulations which apply to liquidated damages relative to the basis of federal participation in the project cost shall be applicable in the event the contractor fails to complete the contract within the contract time.

#### **VI. Payment and Partial Reimbursement**

The total cost of the project, including all review and engineering costs and other expenses of the State, is to be paid by the Agency and by the Federal Government. Federal funding shall be in accordance with the Federal Transportation Act, as amended, 2 CFR Part 200. The State shall not be ultimately responsible for any of the costs of the project. The Agency shall be ultimately responsible for all costs associated with the project which are not reimbursed by the Federal Government. Nothing in this agreement shall be construed as a promise by the State as to the amount or nature of federal participation in this project.

The Agency shall bill the state for federal aid project costs incurred in conformity with applicable federal and state laws. The agency shall minimize the time elapsed between receipt of federal aid funds and subsequent payment of incurred costs. Expenditures by the Local Agency for maintenance, general administration, supervision, and other overhead shall not be eligible for federal participation unless a current indirect cost plan has been prepared in accordance with the regulations outlined in 2 CFR Part 200 - Uniform Admin Requirements, Cost Principles and Audit Requirements for Federal Awards, and retained for audit.

The State will pay for State incurred costs on the project. Following payment, the State shall bill the Federal Government for reimbursement of those costs eligible for federal participation to the extent that such costs are attributable and properly allocable to this project. The State shall bill the Agency for that portion of State costs which were not reimbursed by the Federal Government (see Section IX).

#### 1. Project Construction Costs

Project construction financing will be accomplished by one of the three methods as indicated in this agreement.

**Method A** – The Agency will place with the State, within (20) days after the execution of the construction contract, an advance in the amount of the Agency's share of the total construction cost based on the contract award. The State will notify the Agency of the exact amount to be deposited with the State. The State will pay all costs incurred under the contract upon presentation of progress billings from the contractor. Following such payments, the State will submit a billing to the Federal Government for the federal aid participation share of the cost. When the project is substantially completed and final actual costs of the project can be determined, the State will present the Agency with a final billing showing the amount due the State or the amount due the Agency. This billing will be cleared by either a payment from the Agency to the State or by a refund from the State to the Agency.

**Method B** – The Agency's share of the total construction cost as shown on the face of this agreement shall be withheld from its monthly fuel tax allotments. The face of this agreement establishes the months in which the withholding shall take place and the exact amount to be withheld each month. The extent of withholding will be confirmed by letter from the State at the time of contract award. Upon receipt of progress billings from the contractor, the State will submit such billings to the Federal Government for payment of its participating portion of such billings.

**Method C** – The Agency may submit vouchers to the State in the format prescribed by the State, in duplicate, not more than once per month for those costs eligible for Federal participation to the extent that such costs are directly attributable and properly allocable to this project. Expenditures by the Local Agency for maintenance, general administration, supervision, and other overhead shall not be eligible for Federal participation unless claimed under a previously approved indirect cost plan.

The State shall reimburse the Agency for the Federal share of eligible project costs up to the amount shown on the face of this agreement. At the time of audit, the Agency will provide documentation of all costs incurred on the project. The State shall bill the Agency for all costs incurred by the State relative to the project. The State shall also bill the Agency for the federal funds paid by the State to the Agency for project costs which are subsequently determined to be ineligible for federal participation (see Section IX).

#### VII. Audit of Federal Consultant Contracts

The Agency, if services of a consultant are required, shall be responsible for audit of the consultant's records to determine eligible federal aid costs on the project. The report of said audit shall be in the Agency's files and made available to the State and the Federal Government.

An audit shall be conducted by the WSDOT Internal Audit Office in accordance with generally accepted governmental auditing standards as issued by the United States General Accounting Office by the Comptroller General of the United States; WSDOT Manual M 27-50, Consultant Authorization, Selection, and Agreement Administration; memoranda of understanding between WSDOT and FHWA; and 2 CFR Part 200.501 - Audit Requirements.

If upon audit it is found that overpayment or participation of federal money in ineligible items of cost has occurred, the Agency shall reimburse the State for the amount of such overpayment or excess participation (see Section IX).

#### VIII. Single Audit Act

The Agency, as a subrecipient of federal funds, shall adhere to the federal regulations outlined in 2 CFR Part 200.501 as well as all applicable federal and state statutes and regulations. A subrecipient who expends \$750,000 or more in federal awards from all sources during a given fiscal year shall have a single or program-specific audit performed for that year in accordance with the provisions of 2 CFR Part 200.501. Upon conclusion of the audit, the Agency shall be responsible for ensuring that a copy of the report is transmitted promptly to the State.

#### IX. Payment of Billing

The Agency agrees that if payment or arrangement for payment of any of the State's billing relative to the project (e.g., State force work, project cancellation, overpayment, cost ineligible for federal participation, etc.) is not made to the State within 45 days after the Agency has been billed, the State shall effect reimbursement of the total sum due from the regular monthly fuel tax allotments to the Agency from the Motor Vehicle Fund. No additional Federal project funding will be approved until full payment is received unless otherwise directed by the Director, Local Programs.

Project Agreement End Date - This date is based on your projects Period of Performance (2 CFR Part 200.309).

Any costs incurred after the Project Agreement End Date are NOT eligible for federal reimbursement. All eligible costs incurred prior to the Project Agreement End Date must be submitted for reimbursement within 60 days after the Project Agreement End Date or they become ineligible for federal reimbursement.

#### X. Traffic Control, Signing, Marking, and Roadway Maintenance

The Agency will not permit any changes to be made in the provisions for parking regulations and traffic control on this project without prior approval of the State and Federal Highway Administration. The Agency will not install or permit to be installed any signs, signals, or markings not in conformance with the standards approved by the Federal Highway Administration and MUTCD. The Agency will, at its own expense, maintain the improvement covered by this agreement.

#### XI. Indemnity

The Agency shall hold the Federal Government and the State harmless from and shall process and defend at its own expense all claims, demands, or suits, whether at law or equity brought against the Agency, State, or Federal Government, arising from the Agency's execution, performance, or failure to perform any of the provisions of this agreement, or of any other agreement or contract connected with this agreement, or arising by reason of the participation of the State or Federal Government in the project, PROVIDED, nothing herein shall require the Agency to reimburse the State or the Federal Government for damages arising out of bodily injury to persons or damage to property caused by or resulting from the sole negligence of the Federal Government or the State.

#### XII. Nondiscrimination Provision

No liability shall attach to the State or Federal Government except as expressly provided herein.

The Agency shall not discriminate on the basis of race, color, national origin, or sex in the award and performance of any USDOTassisted contract and/or agreement or in the administration of its DBE program or the requirements of 49 CFR Part 26. The Agency shall take all necessary and reasonable steps under 49 CFR Part 26 to ensure nondiscrimination in the award and administration of USDOT-assisted contracts and agreements. The WSDOT's DBE program, as required by 49 CFR Part 26 and as approved by USDOT, is incorporated by reference in this agreement. Implementation of this program is a legal obligation and failure to carry out its terms shall be treated as a violation of this agreement. Upon notification to the Agency of its failure to carry out its approved program, the Department may impose sanctions as provided for under Part 26 and may, in appropriate cases, refer the matter for enforcement under 18 U.S.C. 1001 and/or the Program Fraud Civil Remedies Act of 1986 (31 U.S. C. 3801 et seq.).

The Agency hereby agrees that it will incorporate or cause to be incorporated into any contract for construction work, or modification thereof, as defined in the rules and regulations of the Secretary of Labor in 41 CFR Chapter 60, which is paid for in whole or in part with funds obtained from the Federal Government or borrowed on the credit of the Federal Government pursuant to a grant, contract, loan, insurance, or guarantee or understanding pursuant to any federal program involving such grant, contract, loan, insurance, or guarantee, the required contract provisions for Federal-Aid Contracts (FHWA 1273), located in Chapter 44 of the Local Agency Guidelines.

The Agency further agrees that it will be bound by the above equal opportunity clause with respect to its own employment practices when it participates in federally assisted construction work: Provided, that if the applicant so participating is a State or Local Government, the above equal opportunity clause is not applicable to any agency, instrumentality, or subdivision of such government which does not participate in work on or under the contract.

The Agency also agrees:

(1) To assist and cooperate actively with the State in obtaining the compliance of contractors and subcontractors with the equal opportunity clause and rules, regulations, and relevant orders of the Secretary of Labor.

(2) To furnish the State such information as it may require for the supervision of such compliance and that it will otherwise assist the State in the discharge of its primary responsibility for securing compliance.

(3) To refrain from entering into any contract or contract modification subject to Executive Order 11246 of September 24, 1965, with a contractor debarred from, or who has not demonstrated eligibility for, government contracts and federally assisted construction contracts pursuant to the Executive Order.

(4) To carry out such sanctions and penalties for violation of the equal opportunity clause as may be imposed upon contractors and subcontractors by the State, Federal Highway Administration, or the Secretary of Labor pursuant to Part II, subpart D of the Executive Order.

In addition, the Agency agrees that if it fails or refuses to comply with these undertakings, the State may take any or all of the following actions:

(a) Cancel, terminate, or suspend this agreement in whole or in part;

(b) Refrain from extending any further assistance to the Agency under the program with respect to which the failure or refusal occurred until satisfactory assurance of future compliance has been received from the Agency; and

(c) Refer the case to the Department of Justice for appropriate legal proceedings.

#### XIII. Liquidated Damages

The Agency hereby agrees that the liquidated damages provisions of 23 CFR Part 635, Subpart 127, as supplemented, relative to the amount of Federal participation in the project cost, shall be applicable in the event the contractor fails to complete the contract within the contract time. Failure to include liquidated damages provision will not relieve the Agency from reduction of federal participation in accordance with this paragraph.

#### **XIV. Termination for Public Convenience**

The Secretary of the Washington State Department of Transportation may terminate the contract in whole, or from time to time in part, whenever:

(1) The requisite federal funding becomes unavailable through failure of appropriation or otherwise.

(2) The contractor is prevented from proceeding with the work as a direct result of an Executive Order of the President with respect to the prosecution of war or in the interest of national defense, or an Executive Order of the President or Governor of the State with respect to the preservation of energy resources.

(3) The contractor is prevented from proceeding with the work by reason of a preliminary, special, or permanent restraining order of a court of competent jurisdiction where the issuance of such order is primarily caused by the acts or omissions of persons or agencies other than the contractor.

(4) The Secretary is notified by the Federal Highway Administration that the project is inactive.

(5) The Secretary determines that such termination is in the best interests of the State.

#### XV. Venue for Claims and/or Causes of Action

For the convenience of the parties to this contract, it is agreed that any claims and/or causes of action which the Local Agency has against the State of Washington, growing out of this contract or the project with which it is concerned, shall be brought only in the Superior Court for Thurston County.

#### XVI. Certification Regarding the Restrictions of the Use of Federal Funds for Lobbying

The approving authority certifies, to the best of his or her knowledge and belief, that:

(1) No federal appropriated funds have been paid or will be paid, by or on behalf of the undersigned, to any person for influencing or attempting to influence an officer or employee of any federal agency, a member of Congress, an officer or employee of Congress, or an employee of a member of Congress in connection with the awarding of any federal contract, the making of any federal grant, the making of any federal loan, the entering into of any cooperative agreement, and the extension, continuation, renewal, amendment, or modification of any federal contract, grant, loan, or cooperative agreement.

(2) If any funds other than federal appropriated funds have been paid or will be paid to any person for influencing or attempting to influence an officer or employee of any federal agency, a member of Congress, an officer or employee of Congress, or an employee of a member of Congress in connection with this federal contract, grant, loan, or cooperative agreement, the undersigned shall complete and submit the Standard Form - LLL, "Disclosure Form to Report Lobbying," in accordance with its instructions.

(3) The undersigned shall require that the language of this certification be included in the award documents for all subawards at all tiers (including subgrants, and contracts and subcontracts under grants, subgrants, loans, and cooperative agreements) which exceed \$100,000, and that all such subrecipients shall certify and disclose accordingly.

This certification is a material representation of fact upon which reliance was placed when this transaction was made or entered into. Submission of this certification as a prerequisite for making or entering into this transaction imposed by Section 1352, Title 31, U.S. Code. Any person who fails to file the required certification shall be subject to a civil penalty of not less than \$10,000 and not more than \$100,000 for each such failure.

#### XVII. Assurances

Local agencies receiving Federal funding from the USDOT or its operating administrations (i.e., Federal Highway Administration, Federal Transit Administration, Federal Aviation Administration) are required to submit a written policy statement, signed by the Agency Executive and addressed to the State, documenting that all programs, activities, and services will be conducted in compliance with Section 504 and the Americans with Disabilities Act (ADA).

### **Additional Provisions**

# Instructions

- 1. Agency Name and Billing Address Enter the Agency of primary interest which will become a party to the agreement.
- 2. **Project Number** Leave blank. This number will be assigned by WSDOT.
- 3. Agreement Number Leave blank. This number will be assigned by WSDOT.
- 4.
- a. **Project Description** Enter the project name, total length of the project (in miles), and a brief description of the termini. Data entered here must be consistent with the name, length, and termini noted in the STIP and Project Prospectus

*Example:* (Name) "Regal Road", (Length) "1.2 miles", (Termini) "Smith Road to Main Street"

b. **Description of Work** – Enter a concise statement of the major items of work to be performed. Statement must be consistent with the description of work noted in the STIP and Project Prospectus.

*Example:* "Overlay Regal Road; install curb, gutter, and sidewalk; illumination; and traffic signal at the intersection of Regal Road and Dakota Avenue."

c. **Project Agreement End Date** – Enter your Project Agreement End Date. This date is based on your projects Period of Performance (2 CFR 200.309).

For Planning Only projects – WSDOT recommends agencies estimate the end of the project's period of performance and add three years to determine the "Project Agreement End Date".

For PE and RW – WSDOT recommends agencies estimate when the phase will be completed and add three years to determine the "Project Agreement End Date".

For Construction – WSDOT recommends agencies estimate when construction will be completed and add three years to determine the "Project Agreement End Date".

- d. **Proposed Advertisement Date** At construction authorization only, enter the proposed project advertisement date.
- e. Claiming Indirect Cost Rate Check the Yes box if the agency will be claiming indirect costs on the project. For those projects claiming indirect costs, supporting documentation that clearly shows the indirect cost rate being utilized must be provided with the local agency agreement. Indirect cost rate approval by your cognizant agency or through your agency's self-certification and supporting documentation is required to be available for review by FHWA, WSDOT and /or State Auditor. Check the No box if the agency will not be claiming indirect costs on the project. See section 23.5 for additional guidance.
- 5. Type of Work and Funding (Round all dollar amounts to the nearest whole dollar)
  - a. **PE** Lines a through d show Preliminary Engineering costs for the project by type of work (e.g., consultant, agency, state services, etc.).

\*Federal aid participation ratio for PE – enter ratio for PE lines with amounts in column 3.

- Line a Enter the estimated amount of agency work in columns 1 through 3.
- Line b & c Identify user, consultant, etc., and enter the estimated amounts in columns 1 through 3.
- Line d State Services. Every project must have funding for state services. Enter the estimated amounts in columns 1 through 3.
- Line e Total of lines a + b + c + d.
- b. **Right of Way** If a Right of Way phase is authorized on the project, the appropriate costs are shown in lines f through i.

\*Federal aid participation ratio for RW – enter ratio for RW lines with amounts in column 3.

- Line **f** Enter the estimated amount of agency work in columns 1 through 3.
- Line g & h Identify user, consultant, etc., and enter the estimated amounts in columns 1 through 3.
- Line i State Services. Every project must have funding for state services. Enter the estimated amounts in columns 1 through 3.
- Line j Total of lines f + g + h + i.
- c. **Construction** Lines k through p show construction costs for the project by type of work (e.g., contract, consultant, agency, state services, etc.).

\*Federal aid participation ratio for CN – enter ratio for CN lines with amounts in column 3.

- Line k Enter the estimated cost of the contract.
- Lines l, m, & n Enter other estimated costs such as utility and construction contracts or non-federally matched contract costs.
- Line o Enter estimated costs of all construction related agency work.
- Line p State Services. Every project must have funding for state services. Enter the estimated amounts in columns 1 through 3.
- Line q Total Construction Cost Estimate. Total of lines k + 1 + m + n + o + p.

# d. Total Project Cost Estimate

■ Line r – Total Cost Estimate of the Project. Total of lines e + j + q.

\*Please remember, if the federal aid participation rate entered is not the maximum rate allowed by FHWA, then the participation rate entered becomes the maximum rate allowed.

6. **Signatures** – An authorized official of the local agency signs the agreement, and writes in their title. *Note:* Do **NOT** enter a date on the Date Executed line.

- 7. **Method of Construction Financing** Choose the method of financing for the construction portion of the project.
  - a. Method "A" is used when the state administers the contract for the agency.
  - b. Method "B" is also used when the state administers the contract for the agency.
  - c. **Method "C"** is used with projects administered by the local agency. The agency will submit billings monthly through the state to FHWA for all eligible costs. The billings must document the payment requests from the contractor. If state-force work, such as audit and construction engineering, is to receive federal participation, it will be billed to the agency and FHWA simultaneously at the indicated ratio. To show continuous progress agencies should bill monthly until agreement is closed.
- 8. **Resolutions/Ordinances** When someone other than the County Executive/Chairman, County Commissioners/Mayor is authorized to sign the agreement, the agency must submit to WSDOT with the agreement a copy of the Resolution/Ordinance designating that individual.
- 9. Parties to the Agreement Submit one originally signed agreement form to the Region Local Programs Engineer. It is the responsibility of the local agency to submit an additional, originally signed agreement form if they need an executed agreement for their files. The agreement is first executed by the agency official(s) authorized to enter into the agreement. It is then transmitted to the state for execution by Local Programs. The agreement is dated at the time of final execution by Local Programs.

Council Agend	Agenda Item Number	3.e.	Council Date	06/15/2021	Consent Agenda 🔀			
Coversheet	Agenda Item Type		ement/Lease		1 _			
	Subject		Data Collection	& Study	Ordinance/Reso			
	, Ordinance/Reso #		Contract #		Public Mtg / Hrg			
	Project #	P2110	Permit #		Other			
	Department	Public Works			Quasi-Judicial			
	Department							
Recommendation	orize the Mayor to sign the r		annou Agroom	ant and Draigat Dragga	tuo with the			
· ·	partment of Transportation (							
Motion for Considera	tion							
	e Mayor to sign the revised I ortation (WSDOT) for P2110	• •	•	• •	the Washington State			
Summary								
Photometric Data Colle an analysis of the data	n acquiring a Federal Grant f ection & Study. The scope of a to determine illumination st an 12,000 vehicles per day.	of work include andards for the	s hiring a consu	ultant to collect photome	etric data and perform			
Total project cost is estimated at \$60,000 which is limited to the Design Phase. Since this is only a study, there is no construction phase. \$2,500 will be obligated for City Staff time, \$500 for Washington DOT time, and \$57,000 for a Consultant to collect data and provide a study. A Local Agency Agreement with the Washington State Department of Transportation and the Project Prospectus are required to be executed in order to obligate Federal dollars for this project. This item was presented to Council at the May 18th meeting with a City match. Since then, the State was informed by FHWA that this specific Safety Program was eligible for 100% funding with no match required.								
Alternatives								
None.								
Fiscal Impact								
Federal Grant: \$60,000 Local Match: None								
Through	Heath M Jun 09, 06:14:35 0	GMT-0700 2021		Attachments: Prospectus				
Dept Head Approval	Cary F Jun 09, 09:33:38 (	GMT-0700 2021		Agreement				
City Mgr Approval	Dan Le Jun 10, 11:23:03 (	-		Recording Required?				



# Local Agency Federal Aid Project Prospectus

		Pre	efix		Rout	e	( )			Da	ate 6/7	/2021
Federal Aid Project Nur		Н	SIP						DUN	IS Numb	oer 040	0187544
Local Agen Project Nur						(	WSDOT Use Only	)		I Employ ID Numb		6001253
Agency City of I	Kenne	wick		CA Agency	No	Federal	Program T .205	itle Othe	er			
Project Title	;									naitude \	ude W varies	
Photometric Data Collection & Study						End Latitude N varies End Longitude					5	
Project Termini From-To							City Name			2.14 201	grado	Project Zip Code (+4)
Various	(City-	-wide	) Various	(City-wide)		Kenn	ewick					99336-4537
Begin Mile	Post I	End Mile	e Post	Length of Projec (City-wide)					d Type .ocal 🗌 Lo	cal Force	es 🗌 St	ate 🗌 Railroad
Route ID	E	Begin N	ile Point	End Mile Point		City Nur	nber	Coun	ty Number	County	Name	
						0610		03		Bente	on	
WSDOT Re	•		Legislative Distric	t(s)			Congress	ional C	District(s)			Urban Area Number
South Cen	tral Reg	gion	8				4					4
Total Local A						Fe	eder	al Funds	S	Ρ	hase Start	
Phase			undred Dollar)		t Hundred Dollar)		(Nearest Hundred Dollar)		ar)	Month	Date Year	
P.E.	\$60,0			\$0				\$60,000			lune	2021
R/W												
Const.												
Total												
Descrip	otion	of Ex	isting Facil	i <b>ty</b> (Existing [	Desig	n and	Present	Cond	lition)			
Roadway V	Vidth					Nu	mber of La	nes				
Varies						V	aries					
												,000 vehicles per D luminaires.
Descrip	otion	of Pr	oposed Wo	rk								
Description	of Prop	osed W	ork (Attach additio	nal sheet(s) if nec	cessar	y)						
Photometric data collection and study to determine illumination standards for Principal and Minor Arterials with ADT greater than 12,000 vehicles per day.												
Local Agen	cy Conta	act Pers	son		Title						Phone	
Ryan Dı	urham	L			Sen	ior De	sign Eng	ginee	r		(509)	585-4385
Mailing Address					City					State	Zip Code	
P.O. BO	OX 610	08				Ker	newick				WA	99336-0108
			Ву									
Project F	Prospe	ectus					Approving	-	ority			
Title Cary M. Roe, PE,				M. Roe, PE, P	PE, Public Works Director						Date	

Agency		Projec		D	G 11	0.0.1		Date	2021	
City of Kennewick		Pho	tometric	Data	Collecti	on & Study		6/1/	2021	
Type of Proposed Work										
Project Type (Check all that Apply)					Roadway	/ Width		nber of L	anes	
New Construction Path / Tra	il	[	3-R		varies		va	ries		
Reconstruction Pedestria	n / Facilit	ies [	2-R							
Railroad Parking			✓ Other							
Bridge										
Geometric Design Data										
Description		Thre	ough Ro	oute			Cros	sroad		
			<b>V</b> Prin	cipal A	Arterial		$\checkmark$	Princi	pal Arte	rial
Federal	🖌 Urba	5	🖌 Mino	or Arte	erial	✓ Urban	$\checkmark$	Minor	Arterial	
Functional	Rura			ector		Rural		Colle	ctor	
		I	🗌 Majo	or Col	lector			Major	Collect	or
Classification			🗌 Mino	or Col	lector			Minor	Collect	or
				al Acc	ess			Local	Access	
Terrain	🖌 Fl	at 🗌	Roll	Mou	ntain	✓ Flat	Ro	II 🗌 I	Mountai	n
Posted Speed	varies					varies				
Design Speed										
Existing ADT	varies					varies				
Design Year ADT										
Design Year										
Design Hourly Volume (DHV)										
Performance of Work										
Preliminary Engineering Will Be Performed By							Others		Agency	
Consultant							100	%		%
Construction Will Be Performed By							Contra		Agency	
N/A								%		%
Environmental Classification										
Class I - Environmental Impact Sta	atement (	EIS)	✓ C	lass l	I - Cate	gorically Exc	cluded	(CE)		
Project Involves NEPA/SEPA S Interagency Agreement	Section 40	)4			jects Re cument	equiring Doc ed CE)	ument	ation		
Class III - Environmental Assessm	ent (EA)									
Project Involves NEPA/SEPA S	Section 40	)4								
Environmental Considerations										
None										

Agency City of Kennewick		Project Phot		Collection & Study	Date 6/7/2021		
Right of Way							
<ul> <li>No Right of Way Needed</li> <li>* All construction required by the contract can be accomplished within the exiting right of way.</li> </ul>	d						
Utilities			Railroad	1			
✓ No utility work required ✓ No railroad work required							
All utility work will be completed price of the construction contract	or to the	start	All railroad	d work will be completed p ruction contract	rior to the start of		
All utility work will be completed in c with the construction contract	coordina	ition		road work will be complete onstruction contract	ed in coordination		
Description of Utility Relocation or Adjustments and	Existing M	lajor Str	uctures Involved in	the Project			
None.							
FAA Involvement Is any airport located within 3.2 kilome	ters (2 n	niles)	of the propose	ed project? ☐ Yes 🖌 No			
Remarks		mes)					
None.							
This project has been reviewed by the l designee, and is not inconsistent with the							
Aaena	<sub>cv</sub> Mayo	or Doi	n Britain, City	of Kennewick			
9	,						
			Ma	yor/Chairperson			



Agency City of Kennewick

Address

#### P.O. BOX 6108 Kennewick, WA 99336-0108

# **Local Agency Agreement**

Length Various (City-Wide)

CFDA No. 20.205 (Catalog or Federal Domestic Assistance)

#### Project No.

Agreement No.

#### For OSC WSDOT Use Only

The Local Agency having complied, or hereby agreeing to comply, with the terms and conditions set forth in (1) Title 23, U.S. Code Highways, (2) the regulations issued pursuant thereto, (3) 2 CFR Part 200, (4) 2 CFR Part 180 – certifying that the local agency is not excluded from receiving Federal funds by a Federal suspension or debarment, (5) the policies and procedures promulgated by the Washington State Department of Transportation, and (6) the federal aid project agreement entered into between the State and Federal Government, relative to the above project, the Washington State Department of Transportation. Federal funds which are to be obligated for the project may not exceed the amount shown herein on line r, column 3, without written authority by the State, subject to the approval of the Federal Highway Administration. All project costs not reimbursed by the Federal Government shall be the responsibility of the Local Agency.

#### **Project Description**

Name Photometric Data Collection & Study

<sub>Termini</sub> Various

**Description of Work** 

Photometric data collection and study to determine illumination standards for Principal and Minor Arterials with ADT greater than 12,000 vehicles per day.

Project Agreement End Date 12/31/2024						
Proposed Advertisement Date						
Estimate of Funding						
(1)	(2)	(3)				
Estimated Total	Estimated Agency	Estimated Federal				
Project Funds	Funds	Funds				
2,500.00		2,500.00				
57,000.00		57,000.00				
500.00		500.00				
60,000.00	0.00	60,000.00				
0.00	0.00	0.00				
0.00	0.00	0.00				
60,000.00	0.00	60,000.00				
	(1) Estimated Total Project Funds 2,500.00 57,000.00 60,000.00 0.00 0.00	(1)       (2)         Estimated Total       Estimated Agency         Project Funds       Funds         2,500.00       57,000.00         57,000.00       0.00         60,000.00       0.00         0.00       0.00         0.00       0.00         0.00       0.00         0.00       0.00				

Agency Official By Washington State Department of Transportation By Director, Local Program

Date Executed

Title Don Britain, Mayor

DOT Form 140-039 Revised 12/2020

# **Construction Method of Financing (Check Method Selected)**

#### State Ad and Award

Method A - Advance Payment - Agency Share of total construction cost (based on contract award) Method B - Withhold from gas tax the Agency's share of total construction coast (line 5, column 2) in the amount of

at \$

per month for

months.

#### Local Force or Local Ad and Award

\$

✓ Method C - Agency cost incurred with partial reimbursement

The Local Agency further stipulates that pursuant to said Title 23, regulations and policies and procedures, and as a condition to payment of the federal funds obligated, it accepts and will comply with the applicable provisions set forth below. Adopted by official action on

, Resolution/Ordinance No.

### **Provisions**

#### I. Scope of Work

The Agency shall provide all the work, labor, materials, and services necessary to perform the project which is described and set forth in detail in the "Project Description" and "Type of Work."

When the State acts for and on behalf of the Agency, the State shall be deemed an agent of the Agency and shall perform the services described and indicated in "Type of Work" on the face of this agreement, in accordance with plans and specifications as proposed by the Agency and approved by the State and the Federal Highway Administration.

When the State acts for the Agency but is not subject to the right of control by the Agency, the State shall have the right to perform the work subject to the ordinary procedures of the State and Federal Highway Administration.

#### II. Delegation of Authority

The State is willing to fulfill the responsibilities to the Federal Government by the administration of this project. The Agency agrees that the State shall have the full authority to carry out this administration. The State shall review, process, and approve documents required for federal aid reimbursement in accordance with federal requirements. If the State advertises and awards the contract, the State will further act for the Agency in all matters concerning the project as requested by the Agency. If the Local Agency advertises and awards the project, the State shall review the work to ensure conformity with the approved plans and specifications.

#### III. Project Administration

Certain types of work and services shall be provided by the State on this project as requested by the Agency and described in the Type of Work above. In addition, the State will furnish qualified personnel for the supervision and inspection of the work in progress. On Local Agency advertised and awarded projects, the supervision and inspection shall be limited to ensuring all work is in conformance with approved plans, specifications, and federal aid requirements. The salary of such engineer or other supervisor and all other salaries and costs incurred by State forces upon the project will be considered a cost thereof. All costs related to this project incurred by employees of the State in the customary manner on highway payrolls and vouchers shall be charged as costs of the project.

#### IV. Availability of Records

All project records in support of all costs incurred and actual expenditures kept by the Agency are to be maintained in accordance with local government accounting procedures prescribed by the Washington State Auditor's Office, the U.S. Department of Transportation, and the Washington State Department of Transportation. The records shall be open to inspection by the State and Federal Government at all reasonable times and shall be retained and made available for such inspection for a period of not less than three years from the final payment of any federal aid funds to the Agency. Copies of said records shall be furnished to the State and/or Federal Government upon request.

#### V. Compliance with Provisions

The Agency shall not incur any federal aid participation costs on any classification of work on this project until authorized in writing by the State for each classification. The classifications of work for projects are:

- 1. Preliminary engineering.
- 2. Right of way acquisition.
- 3. Project construction.

Once written authorization is given, the Agency agrees to show continuous progress through monthly billings. Failure to show continuous progress may result the Agency's project becoming inactive, as described in 23 CFR 630, and subject to de-obligation of federal aid funds and/or agreement closure.

If right of way acquisition, or actual construction of the road for which preliminary engineering is undertaken is not started by the close of the tenth fiscal year following the fiscal year in which preliminary engineering phase was authorized, the Agency will repay to the State the sum or sums of federal funds paid to the Agency under the terms of this agreement (see Section IX).

If actual construction of the road for which right of way has been purchased is not started by the close of the tenth fiscal year following the fiscal year in which the right of way phase was authorized, the Agency will repay to the State the sum or sums of federal funds paid to the Agency under the terms of this agreement (see Section IX).

The Agency agrees that all stages of construction necessary to provide the initially planned complete facility within the limits of this project will conform to at least the minimum values set by approved statewide design standards applicable to this class of highways, even though such additional work is financed without federal aid participation.

The Agency agrees that on federal aid highway construction projects, the current federal aid regulations which apply to liquidated damages relative to the basis of federal participation in the project cost shall be applicable in the event the contractor fails to complete the contract within the contract time.

#### **VI. Payment and Partial Reimbursement**

The total cost of the project, including all review and engineering costs and other expenses of the State, is to be paid by the Agency and by the Federal Government. Federal funding shall be in accordance with the Federal Transportation Act, as amended, 2 CFR Part 200. The State shall not be ultimately responsible for any of the costs of the project. The Agency shall be ultimately responsible for all costs associated with the project which are not reimbursed by the Federal Government. Nothing in this agreement shall be construed as a promise by the State as to the amount or nature of federal participation in this project.

The Agency shall bill the state for federal aid project costs incurred in conformity with applicable federal and state laws. The agency shall minimize the time elapsed between receipt of federal aid funds and subsequent payment of incurred costs. Expenditures by the Local Agency for maintenance, general administration, supervision, and other overhead shall not be eligible for federal participation unless a current indirect cost plan has been prepared in accordance with the regulations outlined in 2 CFR Part 200 - Uniform Admin Requirements, Cost Principles and Audit Requirements for Federal Awards, and retained for audit.

The State will pay for State incurred costs on the project. Following payment, the State shall bill the Federal Government for reimbursement of those costs eligible for federal participation to the extent that such costs are attributable and properly allocable to this project. The State shall bill the Agency for that portion of State costs which were not reimbursed by the Federal Government (see Section IX).

#### 1. Project Construction Costs

Project construction financing will be accomplished by one of the three methods as indicated in this agreement.

**Method A** – The Agency will place with the State, within (20) days after the execution of the construction contract, an advance in the amount of the Agency's share of the total construction cost based on the contract award. The State will notify the Agency of the exact amount to be deposited with the State. The State will pay all costs incurred under the contract upon presentation of progress billings from the contractor. Following such payments, the State will submit a billing to the Federal Government for the federal aid participation share of the cost. When the project is substantially completed and final actual costs of the project can be determined, the State will present the Agency with a final billing showing the amount due the State or the amount due the Agency. This billing will be cleared by either a payment from the Agency to the State or by a refund from the State to the Agency.

**Method B** – The Agency's share of the total construction cost as shown on the face of this agreement shall be withheld from its monthly fuel tax allotments. The face of this agreement establishes the months in which the withholding shall take place and the exact amount to be withheld each month. The extent of withholding will be confirmed by letter from the State at the time of contract award. Upon receipt of progress billings from the contractor, the State will submit such billings to the Federal Government for payment of its participating portion of such billings.

**Method C** – The Agency may submit vouchers to the State in the format prescribed by the State, in duplicate, not more than once per month for those costs eligible for Federal participation to the extent that such costs are directly attributable and properly allocable to this project. Expenditures by the Local Agency for maintenance, general administration, supervision, and other overhead shall not be eligible for Federal participation unless claimed under a previously approved indirect cost plan.

The State shall reimburse the Agency for the Federal share of eligible project costs up to the amount shown on the face of this agreement. At the time of audit, the Agency will provide documentation of all costs incurred on the project. The State shall bill the Agency for all costs incurred by the State relative to the project. The State shall also bill the Agency for the federal funds paid by the State to the Agency for project costs which are subsequently determined to be ineligible for federal participation (see Section IX).

#### VII. Audit of Federal Consultant Contracts

The Agency, if services of a consultant are required, shall be responsible for audit of the consultant's records to determine eligible federal aid costs on the project. The report of said audit shall be in the Agency's files and made available to the State and the Federal Government.

An audit shall be conducted by the WSDOT Internal Audit Office in accordance with generally accepted governmental auditing standards as issued by the United States General Accounting Office by the Comptroller General of the United States; WSDOT Manual M 27-50, Consultant Authorization, Selection, and Agreement Administration; memoranda of understanding between WSDOT and FHWA; and 2 CFR Part 200.501 - Audit Requirements.

If upon audit it is found that overpayment or participation of federal money in ineligible items of cost has occurred, the Agency shall reimburse the State for the amount of such overpayment or excess participation (see Section IX).

#### VIII. Single Audit Act

The Agency, as a subrecipient of federal funds, shall adhere to the federal regulations outlined in 2 CFR Part 200.501 as well as all applicable federal and state statutes and regulations. A subrecipient who expends \$750,000 or more in federal awards from all sources during a given fiscal year shall have a single or program-specific audit performed for that year in accordance with the provisions of 2 CFR Part 200.501. Upon conclusion of the audit, the Agency shall be responsible for ensuring that a copy of the report is transmitted promptly to the State.

#### IX. Payment of Billing

The Agency agrees that if payment or arrangement for payment of any of the State's billing relative to the project (e.g., State force work, project cancellation, overpayment, cost ineligible for federal participation, etc.) is not made to the State within 45 days after the Agency has been billed, the State shall effect reimbursement of the total sum due from the regular monthly fuel tax allotments to the Agency from the Motor Vehicle Fund. No additional Federal project funding will be approved until full payment is received unless otherwise directed by the Director, Local Programs.

Project Agreement End Date - This date is based on your projects Period of Performance (2 CFR Part 200.309).

Any costs incurred after the Project Agreement End Date are NOT eligible for federal reimbursement. All eligible costs incurred prior to the Project Agreement End Date must be submitted for reimbursement within 60 days after the Project Agreement End Date or they become ineligible for federal reimbursement.

#### X. Traffic Control, Signing, Marking, and Roadway Maintenance

The Agency will not permit any changes to be made in the provisions for parking regulations and traffic control on this project without prior approval of the State and Federal Highway Administration. The Agency will not install or permit to be installed any signs, signals, or markings not in conformance with the standards approved by the Federal Highway Administration and MUTCD. The Agency will, at its own expense, maintain the improvement covered by this agreement.

#### XI. Indemnity

The Agency shall hold the Federal Government and the State harmless from and shall process and defend at its own expense all claims, demands, or suits, whether at law or equity brought against the Agency, State, or Federal Government, arising from the Agency's execution, performance, or failure to perform any of the provisions of this agreement, or of any other agreement or contract connected with this agreement, or arising by reason of the participation of the State or Federal Government in the project, PROVIDED, nothing herein shall require the Agency to reimburse the State or the Federal Government for damages arising out of bodily injury to persons or damage to property caused by or resulting from the sole negligence of the Federal Government or the State.

#### XII. Nondiscrimination Provision

No liability shall attach to the State or Federal Government except as expressly provided herein.

The Agency shall not discriminate on the basis of race, color, national origin, or sex in the award and performance of any USDOTassisted contract and/or agreement or in the administration of its DBE program or the requirements of 49 CFR Part 26. The Agency shall take all necessary and reasonable steps under 49 CFR Part 26 to ensure nondiscrimination in the award and administration of USDOT-assisted contracts and agreements. The WSDOT's DBE program, as required by 49 CFR Part 26 and as approved by USDOT, is incorporated by reference in this agreement. Implementation of this program is a legal obligation and failure to carry out its terms shall be treated as a violation of this agreement. Upon notification to the Agency of its failure to carry out its approved program, the Department may impose sanctions as provided for under Part 26 and may, in appropriate cases, refer the matter for enforcement under 18 U.S.C. 1001 and/or the Program Fraud Civil Remedies Act of 1986 (31 U.S. C. 3801 et seq.).

The Agency hereby agrees that it will incorporate or cause to be incorporated into any contract for construction work, or modification thereof, as defined in the rules and regulations of the Secretary of Labor in 41 CFR Chapter 60, which is paid for in whole or in part with funds obtained from the Federal Government or borrowed on the credit of the Federal Government pursuant to a grant, contract, loan, insurance, or guarantee or understanding pursuant to any federal program involving such grant, contract, loan, insurance, or guarantee, the required contract provisions for Federal-Aid Contracts (FHWA 1273), located in Chapter 44 of the Local Agency Guidelines.

The Agency further agrees that it will be bound by the above equal opportunity clause with respect to its own employment practices when it participates in federally assisted construction work: Provided, that if the applicant so participating is a State or Local Government, the above equal opportunity clause is not applicable to any agency, instrumentality, or subdivision of such government which does not participate in work on or under the contract.

The Agency also agrees:

(1) To assist and cooperate actively with the State in obtaining the compliance of contractors and subcontractors with the equal opportunity clause and rules, regulations, and relevant orders of the Secretary of Labor.

(2) To furnish the State such information as it may require for the supervision of such compliance and that it will otherwise assist the State in the discharge of its primary responsibility for securing compliance.

(3) To refrain from entering into any contract or contract modification subject to Executive Order 11246 of September 24, 1965, with a contractor debarred from, or who has not demonstrated eligibility for, government contracts and federally assisted construction contracts pursuant to the Executive Order.

(4) To carry out such sanctions and penalties for violation of the equal opportunity clause as may be imposed upon contractors and subcontractors by the State, Federal Highway Administration, or the Secretary of Labor pursuant to Part II, subpart D of the Executive Order.

In addition, the Agency agrees that if it fails or refuses to comply with these undertakings, the State may take any or all of the following actions:

(a) Cancel, terminate, or suspend this agreement in whole or in part;

(b) Refrain from extending any further assistance to the Agency under the program with respect to which the failure or refusal occurred until satisfactory assurance of future compliance has been received from the Agency; and

(c) Refer the case to the Department of Justice for appropriate legal proceedings.

#### XIII. Liquidated Damages

The Agency hereby agrees that the liquidated damages provisions of 23 CFR Part 635, Subpart 127, as supplemented, relative to the amount of Federal participation in the project cost, shall be applicable in the event the contractor fails to complete the contract within the contract time. Failure to include liquidated damages provision will not relieve the Agency from reduction of federal participation in accordance with this paragraph.

#### **XIV. Termination for Public Convenience**

The Secretary of the Washington State Department of Transportation may terminate the contract in whole, or from time to time in part, whenever:

(1) The requisite federal funding becomes unavailable through failure of appropriation or otherwise.

(2) The contractor is prevented from proceeding with the work as a direct result of an Executive Order of the President with respect to the prosecution of war or in the interest of national defense, or an Executive Order of the President or Governor of the State with respect to the preservation of energy resources.

(3) The contractor is prevented from proceeding with the work by reason of a preliminary, special, or permanent restraining order of a court of competent jurisdiction where the issuance of such order is primarily caused by the acts or omissions of persons or agencies other than the contractor.

(4) The Secretary is notified by the Federal Highway Administration that the project is inactive.

(5) The Secretary determines that such termination is in the best interests of the State.

#### XV. Venue for Claims and/or Causes of Action

For the convenience of the parties to this contract, it is agreed that any claims and/or causes of action which the Local Agency has against the State of Washington, growing out of this contract or the project with which it is concerned, shall be brought only in the Superior Court for Thurston County.

#### XVI. Certification Regarding the Restrictions of the Use of Federal Funds for Lobbying

The approving authority certifies, to the best of his or her knowledge and belief, that:

(1) No federal appropriated funds have been paid or will be paid, by or on behalf of the undersigned, to any person for influencing or attempting to influence an officer or employee of any federal agency, a member of Congress, an officer or employee of Congress, or an employee of a member of Congress in connection with the awarding of any federal contract, the making of any federal grant, the making of any federal loan, the entering into of any cooperative agreement, and the extension, continuation, renewal, amendment, or modification of any federal contract, grant, loan, or cooperative agreement.

(2) If any funds other than federal appropriated funds have been paid or will be paid to any person for influencing or attempting to influence an officer or employee of any federal agency, a member of Congress, an officer or employee of Congress, or an employee of a member of Congress in connection with this federal contract, grant, loan, or cooperative agreement, the undersigned shall complete and submit the Standard Form - LLL, "Disclosure Form to Report Lobbying," in accordance with its instructions.

(3) The undersigned shall require that the language of this certification be included in the award documents for all subawards at all tiers (including subgrants, and contracts and subcontracts under grants, subgrants, loans, and cooperative agreements) which exceed \$100,000, and that all such subrecipients shall certify and disclose accordingly.

This certification is a material representation of fact upon which reliance was placed when this transaction was made or entered into. Submission of this certification as a prerequisite for making or entering into this transaction imposed by Section 1352, Title 31, U.S. Code. Any person who fails to file the required certification shall be subject to a civil penalty of not less than \$10,000 and not more than \$100,000 for each such failure.

#### XVII. Assurances

Local agencies receiving Federal funding from the USDOT or its operating administrations (i.e., Federal Highway Administration, Federal Transit Administration, Federal Aviation Administration) are required to submit a written policy statement, signed by the Agency Executive and addressed to the State, documenting that all programs, activities, and services will be conducted in compliance with Section 504 and the Americans with Disabilities Act (ADA).

### **Additional Provisions**

# Instructions

- 1. Agency Name and Billing Address Enter the Agency of primary interest which will become a party to the agreement.
- 2. **Project Number** Leave blank. This number will be assigned by WSDOT.
- 3. Agreement Number Leave blank. This number will be assigned by WSDOT.
- 4.
- a. **Project Description** Enter the project name, total length of the project (in miles), and a brief description of the termini. Data entered here must be consistent with the name, length, and termini noted in the STIP and Project Prospectus

*Example:* (Name) "Regal Road", (Length) "1.2 miles", (Termini) "Smith Road to Main Street"

b. **Description of Work** – Enter a concise statement of the major items of work to be performed. Statement must be consistent with the description of work noted in the STIP and Project Prospectus.

*Example:* "Overlay Regal Road; install curb, gutter, and sidewalk; illumination; and traffic signal at the intersection of Regal Road and Dakota Avenue."

c. **Project Agreement End Date** – Enter your Project Agreement End Date. This date is based on your projects Period of Performance (2 CFR 200.309).

For Planning Only projects – WSDOT recommends agencies estimate the end of the project's period of performance and add three years to determine the "Project Agreement End Date".

For PE and RW – WSDOT recommends agencies estimate when the phase will be completed and add three years to determine the "Project Agreement End Date".

For Construction – WSDOT recommends agencies estimate when construction will be completed and add three years to determine the "Project Agreement End Date".

- d. **Proposed Advertisement Date** At construction authorization only, enter the proposed project advertisement date.
- e. Claiming Indirect Cost Rate Check the Yes box if the agency will be claiming indirect costs on the project. For those projects claiming indirect costs, supporting documentation that clearly shows the indirect cost rate being utilized must be provided with the local agency agreement. Indirect cost rate approval by your cognizant agency or through your agency's self-certification and supporting documentation is required to be available for review by FHWA, WSDOT and /or State Auditor. Check the No box if the agency will not be claiming indirect costs on the project. See section 23.5 for additional guidance.
- 5. Type of Work and Funding (Round all dollar amounts to the nearest whole dollar)
  - a. **PE** Lines a through d show Preliminary Engineering costs for the project by type of work (e.g., consultant, agency, state services, etc.).

\*Federal aid participation ratio for PE – enter ratio for PE lines with amounts in column 3.

- Line a Enter the estimated amount of agency work in columns 1 through 3.
- Line b & c Identify user, consultant, etc., and enter the estimated amounts in columns 1 through 3.
- Line d State Services. Every project must have funding for state services.
   Enter the estimated amounts in columns 1 through 3.
- Line e Total of lines a + b + c + d.
- b. **Right of Way** If a Right of Way phase is authorized on the project, the appropriate costs are shown in lines f through i.

\*Federal aid participation ratio for RW – enter ratio for RW lines with amounts in column 3.

- Line **f** Enter the estimated amount of agency work in columns 1 through 3.
- Line g & h Identify user, consultant, etc., and enter the estimated amounts in columns 1 through 3.
- Line i State Services. Every project must have funding for state services. Enter the estimated amounts in columns 1 through 3.
- Line j Total of lines f + g + h + i.
- c. **Construction** Lines k through p show construction costs for the project by type of work (e.g., contract, consultant, agency, state services, etc.).

\*Federal aid participation ratio for CN – enter ratio for CN lines with amounts in column 3.

- Line k Enter the estimated cost of the contract.
- Lines l, m, & n Enter other estimated costs such as utility and construction contracts or non-federally matched contract costs.
- Line o Enter estimated costs of all construction related agency work.
- Line p State Services. Every project must have funding for state services. Enter the estimated amounts in columns 1 through 3.
- Line q Total Construction Cost Estimate. Total of lines k + 1 + m + n + o + p.

#### d. Total Project Cost Estimate

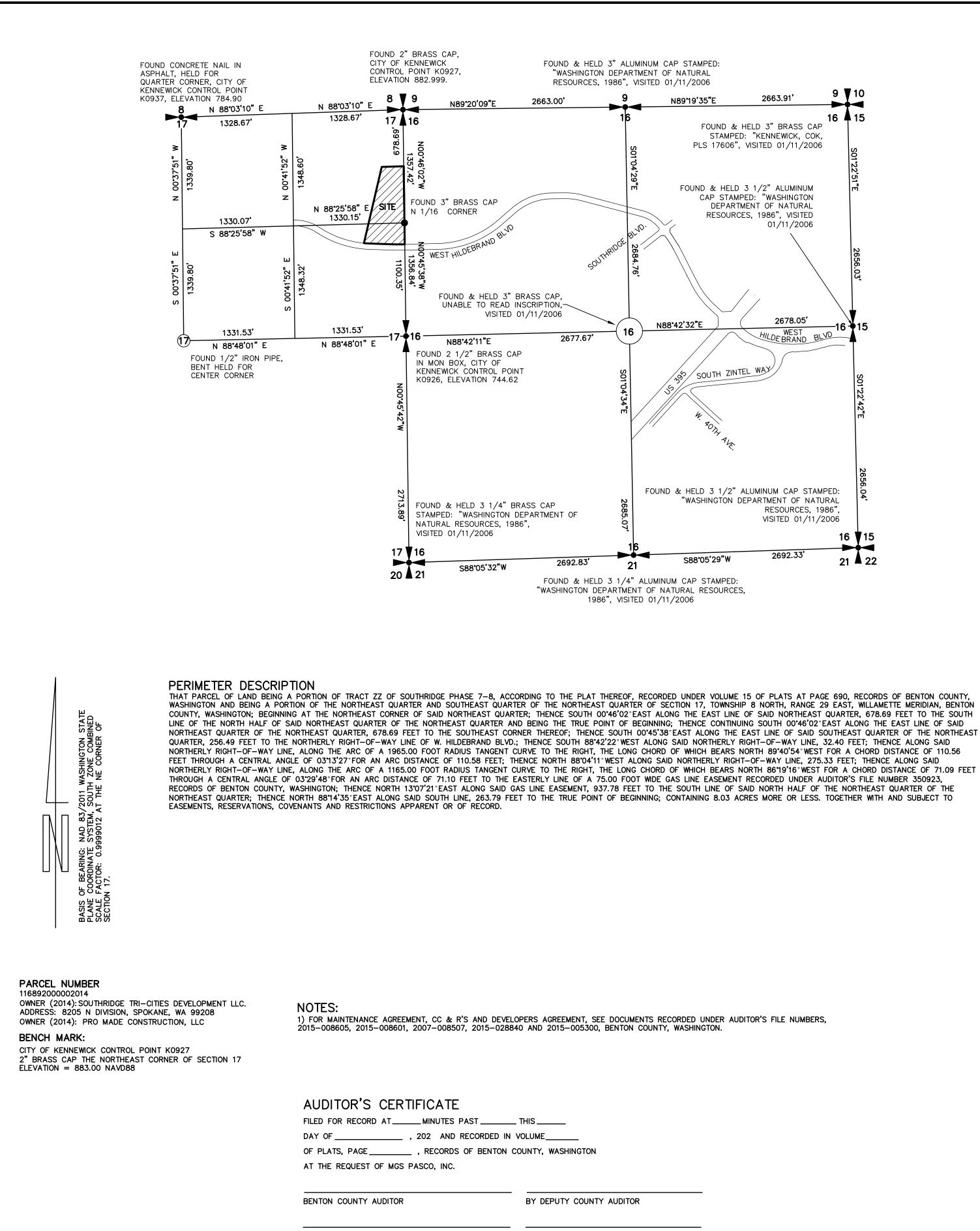
■ Line r – Total Cost Estimate of the Project. Total of lines e + j + q.

\*Please remember, if the federal aid participation rate entered is not the maximum rate allowed by FHWA, then the participation rate entered becomes the maximum rate allowed.

6. **Signatures** – An authorized official of the local agency signs the agreement, and writes in their title. *Note:* Do **NOT** enter a date on the Date Executed line.

- 7. **Method of Construction Financing** Choose the method of financing for the construction portion of the project.
  - a. Method "A" is used when the state administers the contract for the agency.
  - b. Method "B" is also used when the state administers the contract for the agency.
  - c. **Method "C"** is used with projects administered by the local agency. The agency will submit billings monthly through the state to FHWA for all eligible costs. The billings must document the payment requests from the contractor. If state-force work, such as audit and construction engineering, is to receive federal participation, it will be billed to the agency and FHWA simultaneously at the indicated ratio. To show continuous progress agencies should bill monthly until agreement is closed.
- 8. **Resolutions/Ordinances** When someone other than the County Executive/Chairman, County Commissioners/Mayor is authorized to sign the agreement, the agency must submit to WSDOT with the agreement a copy of the Resolution/Ordinance designating that individual.
- 9. Parties to the Agreement Submit one originally signed agreement form to the Region Local Programs Engineer. It is the responsibility of the local agency to submit an additional, originally signed agreement form if they need an executed agreement for their files. The agreement is first executed by the agency official(s) authorized to enter into the agreement. It is then transmitted to the state for execution by Local Programs. The agreement is dated at the time of final execution by Local Programs.

Council Agen	<b>da</b> Agenda Item Number	3.f.	Council Date	06/15/2021	Consent Agenda 🗶	
Coversheet		Final Plat				
	Subject		states Phase 4	Ordinance/Reso		
	Ordinance/Reso #		Contract		Public Mtg / Hrg	
	Project #	FP 21-03	<u></u>	# PLN-2021-00967	Other	
KENNEWICK	Department	Planning			Quasi-Judicial	
Recommendation						
	horize the Mayor (or in his ab	sence Mayor I	Pro Tem) to sid	n the Final Plat of South	hridge Estates Phase 4	
	ment of fees and bonding for i	•	· · ·	•	5	
Motion for Consider	ation					
I move to authorize the	ne Mayor (or in his absence N	layor Pro Tem	i) to sign the F	nal Plat of Southridge E	states Phase 4	
contingent upon payr	ment of fees and bodning for i	ncomplete sid	ewalk and land	lscape work.		
Summary						
	een submitted by Kevin Bethje			•		
	ated north of Hildebrand Boul minimum lot size of 7,500 squ					
· /	average lot size is 12,071 squ				•	
· ·	Council's Resolution Number		•	C .	``````````````````````````````````````	
	e final plat application and ha		. ,			
preliminary plat have	exception of payment of fees been met. Following Council ior to City signatures, fees wil	approval and	plat signatures	, the plat can be recorde		
Alternatives	· · · ·					
No alternatives were	reviewed or are recommende	e as the appli	cant has met ti	ne applicable standards.		
Fiscal Impact						
None.						
There	Chris Bo	wman				
Through	Jun 09, 17:15:11 0	3MT-0700 2021		Attachments: Final Plat Drawing		
Dept Head Approval	Anthony					
Dopt nead Apploval	Jun 10, 07:14:03 0					
City Mgr Approval	Dan Le	-	4	Recording		
	Jun 10, 11:27:10 (	5IVET-0700 202'	1	Required?		



SURVEYOR'S CERTIFICATE

FEE NO.

I KEVIN L. BETHJE, A PROFESSIONAL LAND SURVEYOR IN THE STATE OF WASHINGTON (REGISTRATION No. 38490) HEREBY CERTIFY THAT THE SURVEY SHOWN HEREON IS BASED ON ÀN ACTUAL FIELD SURVEY OF THE LAND DESCRIBED HEREON AND THAT SAID SURVEY IS TRUE AND CORRECT TO THE BEST OF MY KNOWLEDGE. SAID SURVEY WAS PERFORMED BY ME OR UNDER MY DIRECT SUPERVISION IN CONFORMANCE WITH THE REQUIREMENTS OF THE SURVEY RECORDING ACT AT THE REQUEST OF BEN KRUSE IN JANUARY 2021.

INDEX No.

KEVIN L. BETHJE, PROFESSIONAL LAND SURVEYOR CERTIFICATE NO. 38490

DATE

## SURVEY REFERENCE

1) WASHINGTON DEPARTMENT OF NATURAL RESOURCES

SURVEY, BOOK 1, PAGE 1037, DATED 1986 2) SHORT PLAT VOLUME 1, PAGE 1772, DATED 1992

- 3) WASHINGTON DEPARTMENT OF TRANSPORTATION, SR 82 "GOOSE GAP ROAD VICINITY TO JCT 14" RIGHT-OF-WAY & LIMITED ACCESS PLAN, SHEET 28 & 34, DATED 01–18–1980
- 4) MUNNELL SURVEY VOLUME 1, PAGE 10, DATED 1985 5) GALVIN SURVEY VOLUME 1, PAGE 3944, DATED 2008
- 6) GALVIN SURVEY VOLUME 1, PAGE 3945, DATED 2008
- ) AMENDED SHORT PLAT VOLUME 1, PAGE 3188, DATED 2009 8) AMENDED SHORT PLAT VOLUME 1, PAGE 3085, DATED
- 2008
- 9) BINDING SITE PLAN RECORD OF SURVEY VOLUME 1, PAGE 3984 , DATED 2009 9) BINDING SITE PLAN RECORD OF SURVEY VOLUME 1, PAGE
- 3984 , DATED 2009 10) "SOUTHRIDGE PHASE 1" VOLUME 15, PAGE 325
- 11) "SOUTHRIDGE PHASE 2A" VOLUME 15, PAGE 445 12) "SOUTHRIDGE PHASE 2B" VOLUME 15, PAGE 462
- 13) "SOUTHRIDGE PHASE 3" VOLUME 15, PAGE 522
- 14) "SOUTHRIDGE PHASE 4" VOLUME 15, PAGE 558 15) "SOUTHRIDGE PHASE 5" VOLUME 15, PAGE 679
- 16) "SOUTHRIDGE PHASE 7-8" VOLUME 15, PAGE 690
- 17) BETHJE SURVEY, VOLUME 1, PAGE 5250 18) "SOUTHRIDGE PHASE 6" VOLUME 15, PAGE 700
- 19) "SOUTHRIDGE PHASE 9" VOLUME 15, PAGE 699
- 20) WIEBER SURVEY, VOLUME 1, PAGE 4417 21) "SOUTHRIDGE PHASE 7" VOLUME 15, PAGE XXXX

ACKNOWLEDGMENT

STATE OF \_\_\_\_\_\_SS. } COUNTY OF

\_\_\_\_\_

I THE UNDERSIGNED, A NOTARY IN AND FOR THE STATE OF \_\_\_\_\_\_\_HEREBY CERTIFY THAT ON THIS \_\_\_\_\_ DAY OF \_\_\_\_\_, 2021

PERSONALLY APPEARED BEFORE ME, KNOWN TO ME TO BE THE INDIVIDUAL WHO EXECUTED THE FOREGOING "DEDICATION", AND ACKNOWLEDGED TO ME THAT HE SIGNED SAID INSTRUMENT AS HIS FREE AND VOLUNTARY ACT AND DEED FOR THE USES AND PURPOSES THEREIN MENTIONED, AND ON OATH STATED THAT HE IS AUTHORIZED TO EXECUTE SAID INSTRUMENT.

IN WITNESS WHEREOF I HAVE HEREUNTO SET MY HAND AND AFFIXED MY OFFICIAL SEAL THE DAY AND YEAR FIRST ABOVE WRITTEN.

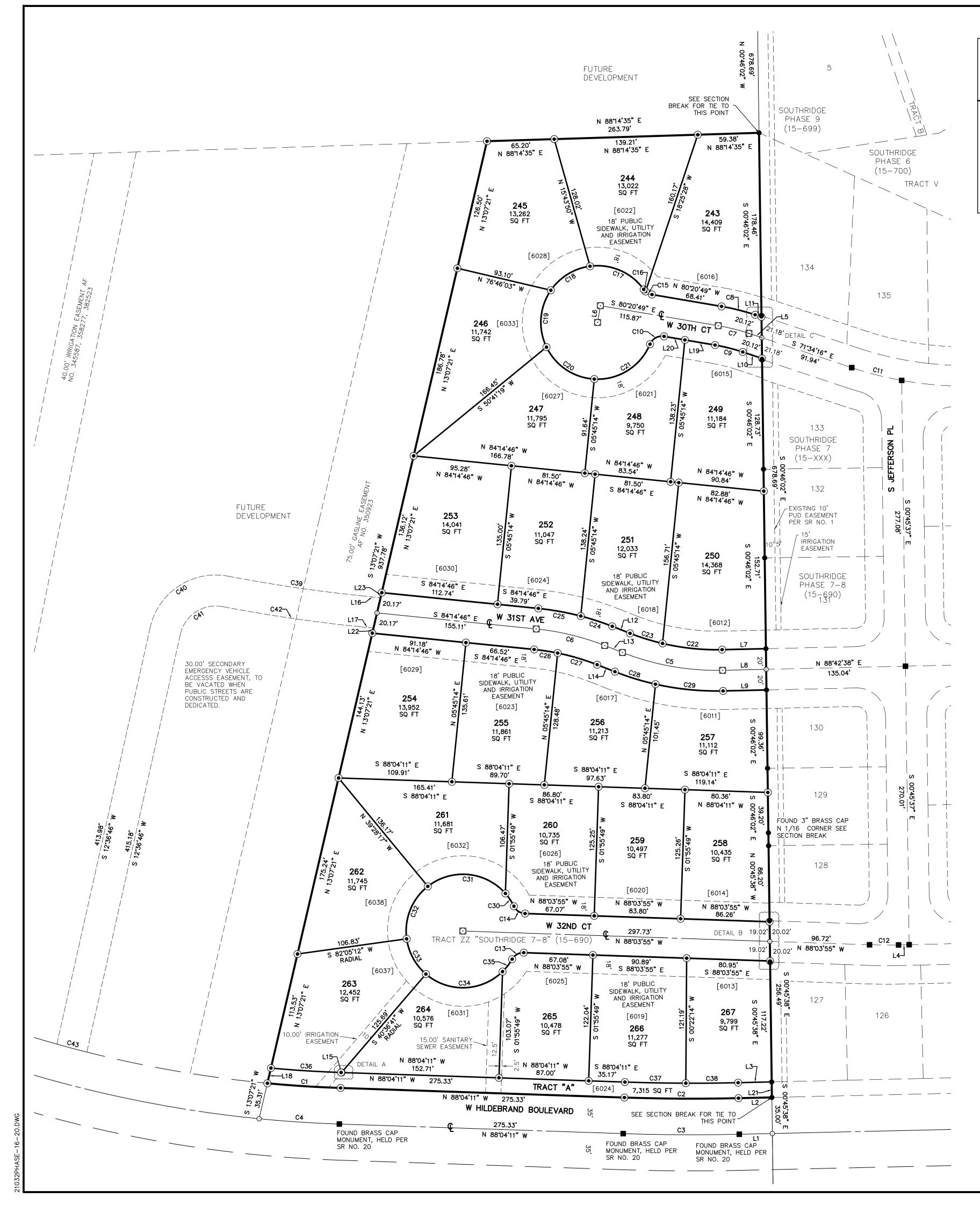
NOTARY PUBLIC IN AND FOR THE STATE OF RESIDING AT \_\_\_\_\_

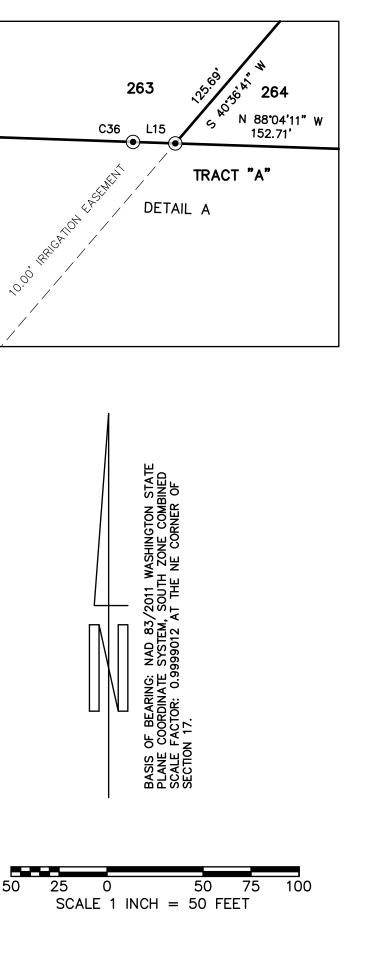
MY COMMISSION EXPIRES: \_\_\_\_\_

A SUBDIVISION OF A POR		
PHASE 7-8" (15-69	-	
NORTHEAST AND SOUTH	•	•
	7 T8N, R29E	
	OF KENNEWIC	
	UNTY, WASH	INGTON
	ET 1 OF 2	
APPROVALS		
 ZIPLY FIBER	- TITLE	DATE
CASCADE NATURAL GAS CORPORATION	- TITLE	DATE
CHARTER COMMUNICATION	TITLE	DATE
THE ANNEXED PLAT IS HEREBY APPROVED BY AND I STATE OF WASHINGTON.	FOR THE CITY OF KENNEW	ICK,
	DATE	
FP 21-03/PLN-2021-00967 1-1689-200-0002-01	4	
KENNEWICK CITY ENGINEER	DATE	
MAYOR, CITY OF KENNEWICK	DATE	
ATTEST:		
CITY CLERK	DATE	_
KENNEWICK IRRIGATION DISTRIC	CT APPROVAL	
I HEREBY CERTIFY THAT THE PROPERTY DESCRIBED KENNEWICK IRRIGATION DISTRICT, THAT THE IRRIGATION	ON EASEMENTS SHOWN ON	N THIS PLAT ARE ADEQUATE TO
SERVE ALL LOTS SHOWN HEREON. I FURTHER CERTIF WATER UNDER THE OPERATING RULES AND REGULAT		
OF RCW 58.17.310 AND THAT ALL ASSESSMENTS HA	VE BEEN PAID THROUGH	THE YEAR 20 A.D.
KENNEWICK IRRIGATION DISTRICT		
	DATE	
	DATE	
	DATE	
PUBLIC UTILITY DISTRICT CERT THE UTILITY EASEMENTS ARE HEREBY APPROVED BY	IFICATE	UTILITY DISTRICT NO. 1.
PUBLIC UTILITY DISTRICT CERT	IFICATE	UTILITY DISTRICT NO. 1.
PUBLIC UTILITY DISTRICT CERT	IFICATE	UTILITY DISTRICT NO. 1.
PUBLIC UTILITY DISTRICT CERT THE UTILITY EASEMENTS ARE HEREBY APPROVED BY	IFICATE BENTON COUNTY PUBLIC	UTILITY DISTRICT NO. 1.
PUBLIC UTILITY DISTRICT CERT THE UTILITY EASEMENTS ARE HEREBY APPROVED BY BENTON PUD BENTON COUNTY TREASURER I HEREBY CERTIFY THAT THE TAXES ON THE LAND I	IFICATE BENTON COUNTY PUBLIC DATE DATE	
PUBLIC UTILITY DISTRICT CERT THE UTILITY EASEMENTS ARE HEREBY APPROVED BY BENTON PUD BENTON COUNTY TREASURER	IFICATE BENTON COUNTY PUBLIC DATE DATE	
PUBLIC UTILITY DISTRICT CERT THE UTILITY EASEMENTS ARE HEREBY APPROVED BY BENTON PUD BENTON COUNTY TREASURER I HEREBY CERTIFY THAT THE TAXES ON THE LAND I INCLUDING THE YEAR A.D., PARCEL NUMBER	IFICATE BENTON COUNTY PUBLIC DATE DESCRIBED HEREON HAVE R 116892000002014	
PUBLIC UTILITY DISTRICT CERT THE UTILITY EASEMENTS ARE HEREBY APPROVED BY BENTON PUD BENTON COUNTY TREASURER I HEREBY CERTIFY THAT THE TAXES ON THE LAND I	IFICATE BENTON COUNTY PUBLIC DATE DATE	
PUBLIC UTILITY DISTRICT CERT THE UTILITY EASEMENTS ARE HEREBY APPROVED BY BENTON PUD BENTON COUNTY TREASURER I HEREBY CERTIFY THAT THE TAXES ON THE LAND I INCLUDING THE YEAR A.D., PARCEL NUMBER	IFICATE BENTON COUNTY PUBLIC DATE DESCRIBED HEREON HAVE R 116892000002014	
PUBLIC UTILITY DISTRICT CERT THE UTILITY EASEMENTS ARE HEREBY APPROVED BY BENTON PUD BENTON PUD BENTON COUNTY TREASURER I HEREBY CERTIFY THAT THE TAXES ON THE LAND I INCLUDING THE YEARA.D., PARCEL NUMBER BENTON COUNTY TREASURER	IFICATE BENTON COUNTY PUBLIC DATE DESCRIBED HEREON HAVE R 116892000002014 DATE	
PUBLIC UTILITY DISTRICT CERT THE UTILITY EASEMENTS ARE HEREBY APPROVED BY BENTON PUD BENTON PUD BENTON COUNTY TREASURER I HEREBY CERTIFY THAT THE TAXES ON THE LAND I INCLUDING THE YEARA.D., PARCEL NUMBER BENTON COUNTY TREASURER	IFICATE BENTON COUNTY PUBLIC DATE DESCRIBED HEREON HAVE R 116892000002014 DATE	
PUBLIC UTILITY DISTRICT CERT THE UTILITY EASEMENTS ARE HEREBY APPROVED BY BENTON PUD BENTON COUNTY TREASURER I HEREBY CERTIFY THAT THE TAXES ON THE LAND I INCLUDING THE YEARA.D., PARCEL NUMBER BENTON COUNTY TREASURER BENTON COUNTY ASSESSOR DEDICATION:	IFICATE BENTON COUNTY PUBLIC DATE DESCRIBED HEREON HAVE R 116892000002014 DATE DATE DATE	BEEN PAID TO AND
PUBLIC UTILITY DISTRICT CERT         THE UTILITY EASEMENTS ARE HEREBY APPROVED BY         BENTON PUD         BENTON COUNTY TREASURER         I HEREBY CERTIFY THAT THE TAXES ON THE LAND INCLUDING THE YEAR	IFICATE         BENTON COUNTY PUBLIC         DATE         DATE         DESCRIBED HEREON HAVE         R 116892000002014         DATE	BEEN PAID TO AND DN, LLC, HEREBY CERTIFY THAT WE ARE AUSED SAID LAND TO BE SURVEYED AND
PUBLIC UTILITY DISTRICT CERT         THE UTILITY EASEMENTS ARE HEREBY APPROVED BY         BENTON PUD         BENTON COUNTY TREASURER         I HEREBY CERTIFY THAT THE TAXES ON THE LAND INCLUDING THE YEAR	IFICATE         BENTON COUNTY PUBLIC         DATE         DATE         DESCRIBED HEREON HAVE         R 116892000002014         DATE	BEEN PAID TO AND N, LLC, HEREBY CERTIFY THAT WE ARE AUSED SAID LAND TO BE SURVEYED AND RIGHT-OF-WAYS AND THE UTILITY EAS
PUBLIC UTILITY DISTRICT CERT         THE UTILITY EASEMENTS ARE HEREBY APPROVED BY         BENTON PUD         BENTON COUNTY TREASURER         I HEREBY CERTIFY THAT THE TAXES ON THE LAND INCLUDING THE YEAR	IFICATE         BENTON COUNTY PUBLIC         DATE         DATE         DESCRIBED HEREON HAVE         R 116892000002014         DATE	BEEN PAID TO AND N, LLC, HEREBY CERTIFY THAT WE ARE AUSED SAID LAND TO BE SURVEYED AND RIGHT-OF-WAYS AND THE UTILITY EAS
PUBLIC UTILITY DISTRICT CERT         THE UTILITY EASEMENTS ARE HEREBY APPROVED BY         BENTON PUD         BENTON COUNTY TREASURER         I HEREBY CERTIFY THAT THE TAXES ON THE LAND INCLUDING THE YEAR	IFICATE         BENTON COUNTY PUBLIC         DATE         DATE         DESCRIBED HEREON HAVE         R 116892000002014         DATE	BEEN PAID TO AND N, LLC, HEREBY CERTIFY THAT WE ARE AUSED SAID LAND TO BE SURVEYED AND RIGHT-OF-WAYS AND THE UTILITY EAS
PUBLIC UTILITY DISTRICT CERT         THE UTILITY EASEMENTS ARE HEREBY APPROVED BY         BENTON PUD         BENTON COUNTY TREASURER         I HEREBY CERTIFY THAT THE TAXES ON THE LAND INCLUDING THE YEAR	IFICATE         BENTON COUNTY PUBLIC         DATE         DATE         DESCRIBED HEREON HAVE         R 116892000002014         DATE         DATAT         DATAT         DATAT         DATAT	BEEN PAID TO AND N, LLC, HEREBY CERTIFY THAT WE ARE AUSED SAID LAND TO BE SURVEYED AND T RIGHT-OF-WAYS AND THE UTILITY EAS JISION SHALL HEREAFTER BE DESIGNATED FOR DATE
PUBLIC UTILITY DISTRICT CERT         THE UTILITY EASEMENTS ARE HEREBY APPROVED BY         BENTON PUD         BENTON COUNTY TREASURER         I HEREBY CERTIFY THAT THE TAXES ON THE LAND INCLUDING THE YEAR	IFICATE         BENTON COUNTY PUBLIC         DATE         DATE         DESCRIBED HEREON HAVE         R 116892000002014         DATE         DATAT     <	BEEN PAID TO AND N, LLC, HEREBY CERTIFY THAT WE ARE AUSED SAID LAND TO BE SURVEYED AND T RIGHT-OF-WAYS AND THE UTILITY EAS JISION SHALL HEREAFTER BE DESIGNATED FOR DATE
PUBLIC UTILITY DISTRICT CERT         THE UTILITY EASEMENTS ARE HEREBY APPROVED BY         BENTON PUD         BENTON COUNTY TREASURER         I HEREBY CERTIFY THAT THE TAXES ON THE LAND INCLUDING THE YEAR	IFICATE         BENTON COUNTY PUBLIC         DATE         DATE         DESCRIBED HEREON HAVE         R 116892000002014         DATE         DATAT         DATAT         DATAT         DATAT         DATAT         DATAT	BEEN PAID TO AND N, LLC, HEREBY CERTIFY THAT WE ARE AUSED SAID LAND TO BE SURVEYED AND T RIGHT-OF-WAYS AND THE UTILITY EAS JISION SHALL HEREAFTER BE DESIGNATED FOR DATE
PUBLIC UTILITY DISTRICT CERT         THE UTILITY EASEMENTS ARE HEREBY APPROVED BY         BENTON PUD         BENTON COUNTY TREASURER         I HEREBY CERTIFY THAT THE TAXES ON THE LAND INCLUDING THE YEAR	IFICATE         BENTON COUNTY PUBLIC         DATE         DATE         DESCRIBED HEREON HAVE         R 116892000002014         DATE         DATAT         DATAT         DATAT         DATAT         DATAT         DATAT	BEEN PAID TO AND N, LLC, HEREBY CERTIFY THAT WE ARE AUSED SAID LAND TO BE SURVEYED AND T RIGHT-OF-WAYS AND THE UTILITY EAS AISION SHALL HEREAFTER BE DESIGNATED FOR DATE IES
PUBLIC UTILITY DISTRICT CERT         THE UTILITY EASEMENTS ARE HEREBY APPROVED BY         BENTON PUD         BENTON COUNTY TREASURER         I HEREBY CERTIFY THAT THE TAXES ON THE LAND IT         INCLUDING THE YEARA.D., PARCEL NUMBER         BENTON COUNTY TREASURER         BENTON COUNTY TREASURER         BENTON COUNTY ASSESSOR         DEDICATION:         WE, SOUTHRIDGE TRI-CTIES DEVELOPMENT, LLC AND OWNERS OF THE TRACT OF LAND DESCRIBED HERECO PLATTED INTO LOTS AND BLOCKS AS SHOWN HERECO PLATTED INTO LOTS AND BLOCKS AS SHOWN HERECO PLATTED TO THE USE OF THE PUBLICATED TO THE USE OF THE PUBLIC THE NAME "SOUTHRIDGE ESTATES PHASE 4".         BEN KRUSE	IFICATE         BENTON COUNTY PUBLIC         DATE         DATE         DESCRIBED HEREON HAVE         R 116892000002014         DATE         MANAGING PARTNER         SOUTHRIDGE TRI-CIT         DEVELOPMENT, LLC	BEEN PAID TO AND N, LLC, HEREBY CERTIFY THAT WE ARE AUSED SAID LAND TO BE SURVEYED AND T RIGHT-OF-WAYS AND THE UTILITY EAS AISION SHALL HEREAFTER BE DESIGNATED FOR DATE IES
PUBLIC UTILITY DISTRICT CERT         THE UTILITY EASEMENTS ARE HEREBY APPROVED BY         BENTON PUD         BENTON COUNTY TREASURER         I HEREBY CERTIFY THAT THE TAXES ON THE LAND INCLUDING THE YEARA.D., PARCEL NUMBER         BENTON COUNTY TREASURER         BENTON COUNTY TREASURER         BENTON COUNTY ASSESSOR         DEDICATION:         WE, SOUTHRIDGE TRI-CTIES DEVELOPMENT, LLC AND OWNERS OF THE TRACT OF LAND DESCRIBED HERECPLATED INTO LOTS AND BLOCKS AS SHOWN HEREOF ARE HEREBY DEDICATED TO THE USE OF THE PUBLITHE NAME "SOUTHRIDGE ESTATES PHASE 4".         BEN KRUSE         PETER P. STRIZHAK       TITLE         ACKNOWLEDGMENT       ITLE	IFICATE         BENTON COUNTY PUBLIC         DATE         DATE         DESCRIBED HEREON HAVE         R 116892000002014         DATE         MANAGING PARTNER         SOUTHRIDGE TRI-CIT         DEVELOPMENT, LLC	BEEN PAID TO AND N, LLC, HEREBY CERTIFY THAT WE ARE AUSED SAID LAND TO BE SURVEYED AND T RIGHT-OF-WAYS AND THE UTILITY EAS AISION SHALL HEREAFTER BE DESIGNATED FOR DATE IES
PUBLIC UTILITY DISTRICT CERT         THE UTILITY EASEMENTS ARE HEREBY APPROVED BY         BENTON PUD         BENTON COUNTY TREASURER         I HEREBY CERTIFY THAT THE TAXES ON THE LAND TO         INCLUDING THE YEAR         BENTON COUNTY TREASURER         BENTON COUNTY TREASURER         BENTON COUNTY TREASURER         BENTON COUNTY TREASURER         BENTON COUNTY ASSESSOR         DEDICATION:         WE, SOUTHRIDGE TRI-CTIES DEVELOPMENT, LLC AND OWNERS OF THE TRACT OF LAND DESCRIBED HERECO         PLATTED INTO LOTS AND BLOCKS AS SHOWN HERECO         ARE HEREBY DEDICATED TO THE USE OF THE PUBLITHE NAME "SOUTHRIDGE ESTATES PHASE 4".         BEN KRUSE         PETER P. STRIZHAK       TITLE         ACKNOWLEDGMENT       STATE OFSS. }	IFICATE         BENTON COUNTY PUBLIC         DATE         DATE         DESCRIBED HEREON HAVE         DATE         MANAD THAT WE HAVE C.         N AND THAT WE HAVE C.         N AND THAT SAID SUBDIV         MANAGING PARTNER         SOUTHRIDGE TRI-CIT         DEVELOPMENT, LLC         DATE	BEEN PAID TO AND N, LLC, HEREBY CERTIFY THAT WE ARE AUSED SAID LAND TO BE SURVEYED AND TRIGHT-OF-WAYS AND THE UTILITY EAS AUSION SHALL HEREAFTER BE DESIGNATED FOR DATE IES
PUBLIC UTILITY DISTRICT CERT         THE UTILITY EASEMENTS ARE HEREBY APPROVED BY         BENTON PUD         BENTON COUNTY TREASURER         I HEREBY CERTIFY THAT THE TAXES ON THE LAND TO         INCLUDING THE YEAR         BENTON COUNTY TREASURER         BENTON COUNTY TREASURER         BENTON COUNTY TREASURER         BENTON COUNTY TREASURER         BENTON COUNTY ASSESSOR         DEDICATION:         WE, SOUTHRIDGE TRI-CTIES DEVELOPMENT, LLC AND OWNERS OF THE TRACT OF LAND DESCRIBED HERECO PLATTED INTO LOTS AND BLOCKS AS SHOWN HERECO ARE HEREBY DEDICATED TO THE USE OF THE PUBLITHE NAME "SOUTHRIDGE ESTATES PHASE 4".         BEN KRUSE         PETER P. STRIZHAK       TITLE         ACKNOWLEDGMENT       State of	IFICATE         BENTON COUNTY PUBLIC         DATE         DATE         DESCRIBED HEREON HAVE         DATE         DATE      D	BEEN PAID TO AND N, LLC, HEREBY CERTIFY THAT WE ARE AUSED SAID LAND TO BE SURVEYED AND TRIGHT-OF-WAYS AND THE UTILITY EAS AUSION SHALL HEREAFTER BE DESIGNATED FOR DATE IES
PUBLIC UTILITY DISTRICT CERT         THE UTILITY EASEMENTS ARE HEREBY APPROVED BY         BENTON PUD         BENTON COUNTY TREASURER         I HEREBY CERTIFY THAT THE TAXES ON THE LAND TO         INCLUDING THE YEAR         BENTON COUNTY TREASURER         BENTON COUNTY TREASURER         BENTON COUNTY TREASURER         BENTON COUNTY TREASURER         BENTON COUNTY ASSESSOR         DEDICATION:         WE, SOUTHRIDGE TRI-CTIES DEVELOPMENT, LLC AND OWNERS OF THE TRACT OF LAND DESCRIBED HERECO         PLATTED INTO LOTS AND BLOCKS AS SHOWN HERECO         ARE HEREBY DEDICATED TO THE USE OF THE PUBLITHE NAME "SOUTHRIDGE ESTATES PHASE 4".         BEN KRUSE         PETER P. STRIZHAK       TITLE         ACKNOWLEDGMENT       STATE OFSS. }	IFICATE         BENTON COUNTY PUBLIC         DATE         DATE         DESCRIBED HEREON HAVE         DATE         DATE      D	BEEN PAID TO AND N, LLC, HEREBY CERTIFY THAT WE ARE AUSED SAID LAND TO BE SURVEYED AND TRIGHT-OF-WAYS AND THE UTILITY EAS AUSION SHALL HEREAFTER BE DESIGNATED FOR DATE IES
PUBLIC UTILITY DISTRICT CERT         THE UTILITY EASEMENTS ARE HEREBY APPROVED BY         BENTON PUD         BENTON COUNTY TREASURER         I HEREBY CERTIFY THAT THE TAXES ON THE LAND INCLUDING THE YEAR	IFICATE         BENTON COUNTY PUBLIC         DATE         DATE         DESCRIBED HEREON HAVE         DESCRIBED HEREON HAVE         DATE         MANAGING PARTNER         SOUTHRIDGE TRI-CIT         DEVELOPMENT, LLC         DATE         DATE         DATE         MANAGING PARTNER         SOUTHRIDGE TRI-CIT         DEVELOPMENT, LLC         DATE         DATE	BEEN PAID TO AND ON, LLC, HEREBY CERTIFY THAT WE ARE AUSED SAID LAND TO BE SURVEYED AND TRIGHT-OF-WAYS AND THE UTILITY EASI ISION SHALL HEREAFTER BE DESIGNATED FOR DATE IES HEREBY CERTIFY
PUBLIC UTILITY DISTRICT CERT         THE UTILITY EASEMENTS ARE HEREBY APPROVED BY         BENTON PUD         BENTON COUNTY TREASURER         I HEREBY CERTIFY THAT THE TAXES ON THE LAND I INCLUDING THE YEAR	IFICATE         BENTON COUNTY PUBLIC         DATE         DATE         DESCRIBED HEREON HAVE         I16892000002014         DATE         DATE <td>BEEN PAID TO AND  N, LLC, HEREBY CERTIFY THAT WE ARE AUSED SAID LAND TO BE SURVEYED AND  RIGHT-OF-WAYS AND THE UTILITY EASI RIGHT-OF-WAYS AND THE UTILITY EASI FOR DATE FOR DATE IES HEREBY CERTIFY  HEREBY CERTIFY</td>	BEEN PAID TO AND  N, LLC, HEREBY CERTIFY THAT WE ARE AUSED SAID LAND TO BE SURVEYED AND  RIGHT-OF-WAYS AND THE UTILITY EASI RIGHT-OF-WAYS AND THE UTILITY EASI FOR DATE FOR DATE IES HEREBY CERTIFY  HEREBY CERTIFY
PUBLIC UTILITY DISTRICT CERT         THE UTILITY EASEMENTS ARE HEREBY APPROVED BY         BENTON PUD         BENTON COUNTY TREASURER         I HEREBY CERTIFY THAT THE TAXES ON THE LAND I         INCLUDING THE YEAR	IFICATE         BENTON COUNTY PUBLIC         DATE         DATE         DESCRIBED HEREON HAVE         DATE         DATE      D	BEEN PAID TO AND  N, LLC, HEREBY CERTIFY THAT WE ARE AUSED SAID LAND TO BE SURVEYED AND  RIGHT-OF-WAYS AND THE UTILITY EASI RIGHT-OF-WAYS AND THE UTILITY EASI FOR DATE FOR DATE IES HEREBY CERTIFY  HEREBY CERTIFY
PUBLIC UTILITY DISTRICT CERT         THE UTILITY EASEMENTS ARE HEREBY APPROVED BY         BENTON PUD         BENTON COUNTY TREASURER         I HEREBY CERTIFY THAT THE TAXES ON THE LAND IT         INCLUDING THE YEAR	IFICATE         BENTON COUNTY PUBLIC         DATE         DATE         DESCRIBED HEREON HAVE         R 116892000002014         DATE         DATE </td <td>BEEN PAID TO AND ON, LLC, HEREBY CERTIFY THAT WE ARE AUSED SAID LAND TO BE SURVEYED AND I RIGHT-OF-WAYS AND THE UTILITY EASI ISION SHALL HEREAFTER BE DESIGNATED FOR DATE IES HEREBY CERTIFY HEREBY CERTIFY HEREBY CERTIFY</td>	BEEN PAID TO AND ON, LLC, HEREBY CERTIFY THAT WE ARE AUSED SAID LAND TO BE SURVEYED AND I RIGHT-OF-WAYS AND THE UTILITY EASI ISION SHALL HEREAFTER BE DESIGNATED FOR DATE IES HEREBY CERTIFY HEREBY CERTIFY HEREBY CERTIFY
PUBLIC UTILITY DISTRICT CERT         THE UTILITY EASEMENTS ARE HEREBY APPROVED BY         BENTON PUD         BENTON COUNTY TREASURER         I HEREBY CERTIFY THAT THE TAXES ON THE LAND TO         INCLUDING THE YEAR         BENTON COUNTY TREASURER         BENTON COUNTY TREASURER         BENTON COUNTY TREASURER         BENTON COUNTY TREASURER         BENTON COUNTY ASSESSOR         DEDICATION:         WE, SOUTHRIDGE TRI-CTIES DEVELOPMENT, LLC AND         OWNERS OF THE TRACT OF LAND DESCRIBED HERED         PLEDICATION:         WE, SOUTHRIDGE TRI-CTIES DEVELOPMENT, LLC AND         OWNERS OF THE TRACT OF LAND DESCRIBED HERED         PLEDICATED TO THE USE OF THE PUBLITHE NAME "SOUTHRIDGE ESTATES PHASE 4".         BEN KRUSE         PETER P. STRIZHAK         TITLE         ACKNOWLEDGMENT         STATE OF         COUNTY OF         STATE OF         COUNTY OF         SS. }         I THE UNDERSIGNED, A NOTARY IN AND FOR THE S         THAT ON THIS         DAY OF         PERSONALLY APPEARED BEFORE ME, KNOWN TO ME         PERSONALLY APPEARED BEFORE ME, KNOWN TO ME         PORGEONIG "DEDICATION", AND ACKNOWLEDGED TO I         AND VOLUNTARY ACT AND DEED FOR	IFICATE         BENTON COUNTY PUBLIC         DATE         DATE         DESCRIBED HEREON HAVE         R 116892000002014         DATE         DATE </td <td>BEEN PAID TO AND ON, LLC, HEREBY CERTIFY THAT WE ARE AUSED SAID LAND TO BE SURVEYED AND I RIGHT-OF-WAYS AND THE UTILITY EASI ISION SHALL HEREAFTER BE DESIGNATED FOR DATE IES HEREBY CERTIFY HEREBY CERTIFY HEREBY CERTIFY</td>	BEEN PAID TO AND ON, LLC, HEREBY CERTIFY THAT WE ARE AUSED SAID LAND TO BE SURVEYED AND I RIGHT-OF-WAYS AND THE UTILITY EASI ISION SHALL HEREAFTER BE DESIGNATED FOR DATE IES HEREBY CERTIFY HEREBY CERTIFY HEREBY CERTIFY
PUBLIC UTILITY DISTRICT CERT         THE UTILITY EASEMENTS ARE HEREBY APPROVED BY         BENTON PUD         BENTON COUNTY TREASURER         INCLUDING THE YEAR	IFICATE         BENTON COUNTY PUBLIC         DATE         DATE         DESCRIBED HEREON HAVE         R 116892000002014         DATE         DATE </td <td>BEEN PAID TO AND ON, LLC, HEREBY CERTIFY THAT WE ARE AUSED SAID LAND TO BE SURVEYED AND I RIGHT-OF-WAYS AND THE UTILITY EASI ISION SHALL HEREAFTER BE DESIGNATED FOR DATE IES HEREBY CERTIFY HEREBY CERTIFY HEREBY CERTIFY</td>	BEEN PAID TO AND ON, LLC, HEREBY CERTIFY THAT WE ARE AUSED SAID LAND TO BE SURVEYED AND I RIGHT-OF-WAYS AND THE UTILITY EASI ISION SHALL HEREAFTER BE DESIGNATED FOR DATE IES HEREBY CERTIFY HEREBY CERTIFY HEREBY CERTIFY
PUBLIC UTILITY DISTRICT CERT         THE UTILITY EASEMENTS ARE HEREBY APPROVED BY         BENTON PUD         BENTON COUNTY TREASURER         I HEREBY CERTIFY THAT THE TAXES ON THE LAND INCLUDING THE YEAR	IFICATE         BENTON COUNTY PUBLIC         DATE         DATE         DESCRIBED HEREON HAVE         R 116892000002014         DATE         DATE </td <td>BEEN PAID TO AND ON, LLC, HEREBY CERTIFY THAT WE ARE AUSED SAID LAND TO BE SURVEYED AND I RIGHT-OF-WAYS AND THE UTILITY EASI ISION SHALL HEREAFTER BE DESIGNATED FOR DATE IES HEREBY CERTIFY HEREBY CERTIFY HEREBY CERTIFY</td>	BEEN PAID TO AND ON, LLC, HEREBY CERTIFY THAT WE ARE AUSED SAID LAND TO BE SURVEYED AND I RIGHT-OF-WAYS AND THE UTILITY EASI ISION SHALL HEREAFTER BE DESIGNATED FOR DATE IES HEREBY CERTIFY HEREBY CERTIFY HEREBY CERTIFY
PUBLIC UTILITY DISTRICT CERT         THE UTILITY EASEMENTS ARE HEREBY APPROVED BY         BENTON PUD         BENTON COUNTY TREASURER         INCLUDING THE YEAR	IFICATE         BENTON COUNTY PUBLIC         DATE         DATE         DESCRIBED HEREON HAVE         R 116892000002014         DATE         DATE </td <td>BEEN PAID TO AND ON, LLC, HEREBY CERTIFY THAT WE ARE AUSED SAID LAND TO BE SURVEYED AND I RIGHT-OF-WAYS AND THE UTILITY EASI ISION SHALL HEREAFTER BE DESIGNATED FOR DATE IES HEREBY CERTIFY HEREBY CERTIFY HEREBY CERTIFY</td>	BEEN PAID TO AND ON, LLC, HEREBY CERTIFY THAT WE ARE AUSED SAID LAND TO BE SURVEYED AND I RIGHT-OF-WAYS AND THE UTILITY EASI ISION SHALL HEREAFTER BE DESIGNATED FOR DATE IES HEREBY CERTIFY HEREBY CERTIFY HEREBY CERTIFY

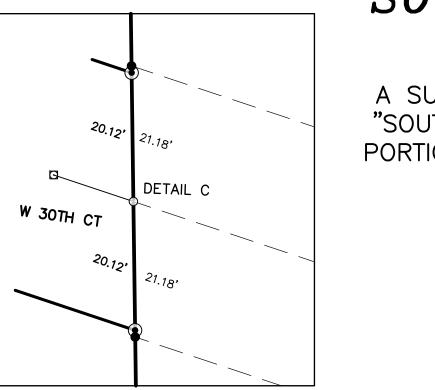
UNWRITTEN TITLE SUCH AS ADVERSE POSSESSION, ACQUIESCENCE, PASCO, WA 99301 ESTOPPLE, ETC. (509) 544-7802

(509) 544–7802





CURVE TABLE							
CURVE	RADIUS	DELTA	ARC DIST.	CHORD BEARING	CHORD DIST.		
C1	1165.00'	3*29'48"	71.10'	S 86°19'16" E	71.09'		
C2	1965.00'	3"13'27"	110.58'	S 89 <b>°</b> 40'54" E	110.56'		
С3	2000.00'	3 <b>°</b> 13'27"	112.55'	S 89 <b>°</b> 40'54" E	112.53'		
C4	1200.00'	3*43'21"	77.96'	S 86°12'30" E	77.95'		
C5	250.00'	22•44'37"	99.24'	S 79 <b>°</b> 55'03" E	98.59'		
C6	250.00'	15 <b>•</b> 42'01"	68.51'	N 76°23'45" W	68.29'		
C7	200.00'	8•46'33"	30.63'	N 75 <b>°</b> 57'32 <b>"</b> W	30.60'		
C8	219.00'	8 <b>•</b> 46'33"	33.54'	N 75 <b>°</b> 57'32 <b>"</b> W	33.51'		
C9	181.00'	8•46'33"	27.72'	N 75 <b>°</b> 57'32" W	27.70 <b>'</b>		
C10	12.50'	77 <b>°</b> 09'31"	16.83'	S 61°04'25" W	15.59'		
C11	350.00'	8"11'13"	50.01'	S 75 <b>°</b> 39'52" E	49.97'		
C12	500.00'	3"13'27"	28.14'	S 89°40'38" E	28.13'		
C13	12.50'	62*10'55"	13.57'	S 60 <b>°</b> 50'38" W	12.91'		
C14	12.50'	62*10'55"	13.57'	S 56•58'27" E	12.91'		
C15	12.50'	32*08'53"	7.01'	S 64"16'23" E	6.92'		
C16	12.50'	12 <b>'</b> 31'44"	2.73'	S 41°56'04" E	2.73'		
C17	55.00'	61 <b>°</b> 58'14"	59.49'	N 66°39'19" W	56.63'		
C18	55.00'	47•45'56"	45.85'	S 58*28'36" W	44.54'		
C19	55.00'	60 <b>°</b> 21'55"	57.95'	S 04°24'40" W	55.30'		
C20	55.00'	60 <b>°</b> 54'25"	58.47'	S 56°13'30" E	55.75 <b>'</b>		
C21	55.00'	70•49'37"	67.99'	N 57 <b>°</b> 54'28" E	63.74'		
C22	230.00'	14 <b>°</b> 30'47"	58.26'	S 84°01'58" E	58.10'		
C23	230.00'	8"13'50"	33.04'	S 72 <b>°</b> 39'40" E	33.01'		
C24	270.00'	6 <b>°</b> 48'45"	32.10'	N 71 <b>°</b> 57'07" W	32.08'		
C25	270.00'	8*53'16"	41.88'	N 79°48'08" W	41.84'		
C26	230.00'	5 <b>°</b> 44'04"	23.02'	N 81°22'44" W	23.01'		
C27	230.00'	9 <b>°</b> 57'57"	40.01'	N 73°31'43" W	39.95'		
C28	270.00'	8 <b>°</b> 44'20"	41.18'	S 72 <b>°</b> 54'55" E	41.14'		
C29	270.00'	14 <b>°</b> 00'17"	66.00'	S 84"17'14" E	65.83'		
C30	55.00'	15 <b>°</b> 33'56"	14.94'	N 33 <b>°</b> 39'58" W	14.90'		
C31	55.00'	86•39'57"	83.19'	N 84°46'54" W	75.49'		
C32	55.00'	59 <b>°</b> 47'55"	57.40'	S 21°59'10" W	54.83'		
C33	55.00'	41°28'31"	39.81'	S 28 <b>°</b> 39'04" E	38.95'		
C34	55.00'	85.00'23"	81.60'	N 88°06'29" E	74.32'		
C35	55.00'	15 <b>°</b> 51'07"	15.22'	N 37°40'44" E	15.17'		
C36	1150.00'	3 <b>°</b> 23'45"	68.16'	S 86°22'18" E	68.15'		
C37	1950.00'	1 <b>°</b> 44'03"	59.02'	S 88 <b>°</b> 56'12" E	59.02'		
C38	1950.00'	1 <b>°</b> 29'24"	50.71'	N 89°27'04" E	50.71'		
C39	1485.00'	5 <b>°</b> 07'54"	133.00'	S 81°40'49" E	132.96'		
C40	65.00'	88 16'23"	100.14'	S 56°44'57" W	90.53'		
C41	35.00'	88"16'23"	53.92'	S 56°44'57" W	48.75'		
C42	1515.00'	5 <b>°</b> 07'54"	135.69'	S 81°40'49" E	135.64'		
C43	1165.00'	1*28'36"	30.02'	S 75°05'38" E	30.02'		



# SOUTHRIDGE ESTATES PHASE 4

A SUBDIVISION OF A PORTION OF TRACT ZZ "SOUTHRIDGE PHASE 7-8" (15-690) AND A PORTION OF THE NORTHEAST AND SOUTHEAST 1/4 OF THE NE 1/4 OF SECTION 17 T8N, R29E, W.M., CITY OF KENNEWICK BENTON COUNTY, WASHINGTON JOB NO. 21-032 MAY 24, 2021 SHEET 2 OF 2

# NOTES:

1) FOR MAINTENANCE AGREEMENT, CC & R'S AND DEVELOPERS AGREEMENT, SEE DOCUMENTS RECORDED UNDER AUDITOR'S FILE NUMBERS, 2015-008605, 2015-008601, 2007-008507, 2015-028840 AND 2015-005300, BENTON COUNTY, WASHINGTON.

### LEGEND

- INDICATES FOUND 5/8" IRON REBAR WITH YPC AS SET IN SURVEY REFERENCE NO'S 16 AND 21, HELD.
- INDICATES SET 5/8" x 30" IRON REBAR WITH YPC STAMPED:
- "BETHJE 38490"
- INDICATES SET BRASS CAP STAMPED: "BETHJE 38490" IN MONUMENT CASE
- INDICATES FOUND BRASS CAP IN MONUMENT CASE AS SET IN SURVEY REFERENCE NO. 16 AND 21, UNLESS NOTED OTHERWISE. HELD.
- [XXXX] INDICATES INDICATES STREET ADDRESS
- O INDICATES CALCULATED POSITION, NOTHING SET

#### SURVEYOR'S CERTIFICATE

I KEVIN L. BETHJE, A PROFESSIONAL LAND SURVEYOR IN THE STATE OF WASHINGTON (REGISTRATION No. 38490) HEREBY CERTIFY THAT THE SURVEY SHOWN HEREON IS BASED ON AN ACTUAL FIELD SURVEY OF THE LAND DESCRIBED HEREON AND THAT SAID SURVEY IS TRUE AND CORRECT TO THE BEST OF MY KNOWLEDGE. SAID SURVEY WAS PERFORMED BY ME OR UNDER MY DIRECT SUPERVISION IN CONFORMANCE WITH THE REQUIREMENTS OF THE SURVEY RECORDING ACT AT THE REQUEST OF BEN KRUSE IN JANUARY 2021.

KEVIN L. BETHJE, PROFESSIONAL LAND SURVEYOR CERTIFICATE NO. 38490 PARCEL NUMBER 116892000002014

OWNER (2014): SOUTHRIDGE TRI-CITIES DEVELOPMENT LLC. ADDRESS: 8205 N DIVISION, SPOKANE, WA 99208 OWNER (2014): PRO MADE CONSTRUCTION, LLC

BENCH MARK: CITY OF KENNEWICK CONTROL POINT K0927 2" PRASS CAR THE NORTHEAST CORNER OF SECT

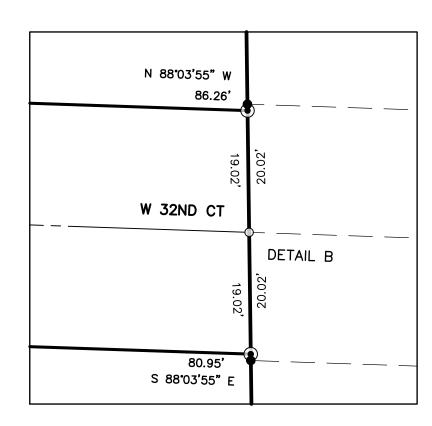
2" BRASS CAP THE NORTHEAST CORNER OF SECTION 17 ELEVATION = 883.00 NAVD88



SURVEY REFERENCE

DATE

- WASHINGTON DEPARTMENT OF NATURAL RESOURCES SURVEY, BOOK 1, PAGE 1037, DATED 1986
   SHORT PLAT VOLUME 1, PAGE 1772, DATED 1992
- 3) WASHINGTON DEPARTMENT OF TRANSPORTATION, SR 82 "GOOSE GAP ROAD VICINITY TO JCT 14" RIGHT-OF-WAY & LIMITED ACCESS PLAN, SHEET 28 & 34, DATED 01-18-1980
- 4) MUNNELL SURVEY VOLUME 1, PAGE 10, DATED 19855) GALVIN SURVEY VOLUME 1, PAGE 3944, DATED 2008
- 6) GALVIN SURVEY VOLUME 1, PAGE 3945, DATED 2008
- 7) AMENDED SHORT PLAT VOLUME 1, PAGE 3188 , DATED 2009
  8) AMENDED SHORT PLAT VOLUME 1, PAGE 3085 , DATED 2008
- BINDING SITE PLAN RECORD OF SURVEY VOLUME 1, PAGE 3984, DATED 2009
- 9) BINDING SITE PLAN RECORD OF SURVEY VOLUME 1, PAGE 3984, DATED 2009
- 10) "SOUTHRIDGE PHASE 1" VOLUME 15, PAGE 325
- 11) "SOUTHRIDGE PHASE 2A" VOLUME 15, PAGE 445 12) "SOUTHRIDGE PHASE 2B" VOLUME 15, PAGE 462
- 13) "SOUTHRIDGE PHASE 3" VOLUME 15, PAGE 462
- 14) "SOUTHRIDGE PHASE 4" VOLUME 15, PAGE 558 15) "SOUTHRIDGE PHASE 5" VOLUME 15, PAGE 679
- 16) "SOUTHRIDGE PHASE 5 VOLUME 15, PAGE 6/9
- 17) BETHJE SURVEY, VOLUME 1, PAGE 5250
- 18) "SOUTHRIDGE PHASE 6" VOLUME 15, PAGE 700 19) "SOUTHRIDGE PHASE 9" VOLUME 15, PAGE 699
- 20) WIEBER SURVEY, VOLUME 1, PAGE 4417
- 21) "SOUTHRIDGE PHASE 7" VOLUME 15, PAGE XXXX




	LINE TABL	-E
LINE	BEARING	DISTANCE
L1	S 88°42'22" W	32.07'
L2	S 88°42'22" W	32.40'
L3	S 88•39'31" W	32.54'
L4	S 88°42'38" W	10.28'
L5	S 71 <b>°</b> 34'16" E	13.12'
L6	N 09 <b>°</b> 39'11" E	16.50'
L7	N 88°42'38" E	42.44'
L8	N 88°42'38" E	42.26'
L9	N 88°42'38" E	42.08'
L10	S 71 <b>°</b> 34'16" E	19.74'
L11	S 71 <b>°</b> 34'16" E	6.51'
L12	S 68 <b>*</b> 32'45" E	18.50'
L13	S 68 <b>'</b> 32'45" E	18.50'
L14	S 68 <b>'</b> 32'45" E	18.50'
L15	N 88°04'11" W	0.44'
L16	S 84°14'46" E	16.13'
L17	S 84°14'46" E	12.25'
L18	S 13°07'21" W	15.14'
L19	S 80°20'49" E	29.63'
L20	S 80°20'49" E	20.43'
L21	S 00°45'38" E	15.03'
L22	S 13°07'21" W	5.04'

L23 S 13°07'21" W 5.04'

MGS PASCO, INC. MAKES NO WARRANTIES AS TO MATTERS OF 6303 BURDEN BLVE UNWRITTEN TITLE SUCH AS ADVERSE POSSESSION, ACQUIESCENCE, PASCO, WA 99301 ESTOPPLE, ETC. (509) 544-7802

PREPARED BY: MGS PASCO, INC 6303 BURDEN BLVD., SUITE E PASCO, WA 99301 (509) 544-7802

Council Agen		3.g.	Council Date	e 06/15/2021	Consent Agenda 🗶			
Coversheet	Agenda Item Type	Final Plat		Ordinance/Reso				
	Subject	Southridge P	hase 10		Public Mtg / Hrg			
	Ordinance/Reso #		Contract	#				
	Project #	FP 21-04	Permit	# PLN-2021-00975	Other			
KENNEW CK	Department	Planning		-	Quasi-Judicial			
Recommendation	1							
	That City Council authorize the Mayor (or in his absence the Mayor Pro Tem) to sign the final plat of Southridge Phase 10, contingent upon payment of fees and bonding for incomplete street and landscape work.							
Motion for Consideration	ation							
	ne Mayor (or in his absence t nent of fees and bonding for	•	, 0		Phase 10,			
Summary								
An application has been submitted by Kevin Bethje, for the Final Plat of Southridge Phase 10. The plat consists of 11 lots on 2.6 acres, located north of Hildebrand Boulevard and west of Grant Street. The site is currently zoned Residential, Low (RL), which allows a minimum lot size of 7,500 square feet. The smallest lot is 8,625 square feet, the largest lot is 15,014 square feet and the average lot size is 10,328 square feet. The Preliminary Plat of Southridge (PP 04-01) was approved by the City Council's Resolution Number 05-26 on July 5, 2005. Staff has reviewed the final plat application and has found it to be in conformance with all applicable City development regulations. With the exception of payment of fees and bonding for incomplete street and landscape work, conditions of the preliminary plat have been met. Following Council approval and plat signatures, the plat can be recorded and lots sold to individual owners. Prior to City signatures, fees will be paid and bonding will be in place.								
Alternatives								
No alternatives were	reviewed or are recommend	ed as the appli	cant has met t	he applicable standards				
Fiscal Impact								
None.								
Through	Chris Bo Jun 09, 17:27:39			Attachments: Final Plat Drawing				
Dept Head Approval	Gregory M Jun 09, 17:33:37							
City Mgr Approval	Dan Le Jun 10, 11:28:28	-	1	Recording Required?				



BENTON COUNTY AUDITOR

BY DEPUTY COUNTY AUDITOR

INDEX No.

FEE NO.

SURVEYOR'S CERTIFICATE

I KEVIN L. BETHJE, A PROFESSIONAL LAND SURVEYOR IN THE STATE OF WASHINGTON (REGISTRATION No. 38490) HEREBY CERTIFY THAT THE SURVEY SHOWN HEREON IS BASED ON ÀN ACTUAL FIELD SURVEY OF THE LAND DESCRIBED HEREON AND THAT SAID SURVEY IS TRUE AND CORRECT TO THE BEST OF MY KNOWLEDGE. SAID SURVEY WAS PERFORMED BY ME OR UNDER MY DIRECT SUPERVISION IN CONFORMANCE WITH THE REQUIREMENTS OF THE SURVEY RECORDING ACT AT THE REQUEST OF BEN KRUSE IN JANUARY 2021.

KEVIN L. BETHJE, PROFESSIONAL LAND SURVEYOR CERTIFICATE NO. 38490

DATE

#### SURVEY REFERENCE

- 1) WASHINGTON DEPARTMENT OF NATURAL RESOURCES SURVEY, BOOK 1, PAGE 1037, DATED 1986 2) SHORT PLAT VOLUME 1, PAGE 1772, DATED 1992
- 3) WASHINGTON DEPARTMENT OF TRANSPORTATION, SR 82 "GOOSE GAP ROAD VICINITY TO JCT 14" RIGHT- OF-WAY & LIMITED ACCESS PLAN, SHEET 28 & 34, DATED 01–18–1980
- 4) MUNNELL SURVEY VOLUME 1, PAGE 10, DATED 1985 5) GALVIN SURVEY VOLUME 1, PAGE 3944, DATED 2008
- 6) GALVIN SURVEY VOLUME 1, PAGE 3945, DATED 2008
- 7) AMENDED SHORT PLAT VOLUME 1, PAGE 3188 , DATED 2009 8) AMENDED SHORT PLAT VOLUME 1, PAGE 3085, DATED
- 2008 9) BINDING SITE PLAN RECORD OF SURVEY VOLUME 1, PAGE
- 3984 , DATED 2009 9) BINDING SITE PLAN RECORD OF SURVEY VOLUME 1. PAGE
- 3984 , DATED 2009 10) "SOUTHRIDGE PHASE 1" VOLUME 15, PAGE 325
- 11) "SOUTHRIDGE PHASE 2A" VOLUME 15, PAGE 445
- 12) "SOUTHRIDGE PHASE 2B" VOLUME 15, PAGE 462 13) "SOUTHRIDGE PHASE 3" VOLUME 15, PAGE 522
- 14) "SOUTHRIDGE PHASE 4" VOLUME 15, PAGE 558
- 15) "SOUTHRIDGE PHASE 5" VOLUME 15, PAGE 679 16) "SOUTHRIDGE PHASE 7-8" VOLUME 15, PAGE 690
- 17) BETHJE SURVEY, VOLUME 1, PAGE 5250 18) "SOUTHRIDGE PHASE 6" VOLUME 15, PAGE 700
- 19) "SOUTHRIDGE PHASE 9" VOLUME 15, PAGE 699



ACKNOWLEDGMENT

\_\_\_\_\_

STATE OF \_\_\_\_\_\_SS. } COUNTY OF\_\_\_\_\_ I THE UNDERSIGNED, A NOTARY IN AND FOR THE STATE OF \_\_\_\_\_\_\_HEREBY CERTIFY

THAT ON THIS \_\_\_\_\_ DAY OF \_\_\_\_\_, 2021

PERSONALLY APPEARED BEFORE ME, KNOWN TO ME TO BE THE INDIVIDUAL WHO EXECUTED THE FOREGOING "DEDICATION", AND ACKNOWLEDGED TO ME THAT HE SIGNED SAID INSTRUMENT AS HIS FREE AND VOLUNTARY ACT AND DEED FOR THE USES AND PURPOSES THEREIN MENTIONED, AND ON OATH STATED THAT HE IS AUTHORIZED TO EXECUTE SAID INSTRUMENT.

IN WITNESS WHEREOF I HAVE HEREUNTO SET MY HAND AND AFFIXED MY OFFICIAL SEAL THE DAY AND YEAR FIRST ABOVE WRITTEN.

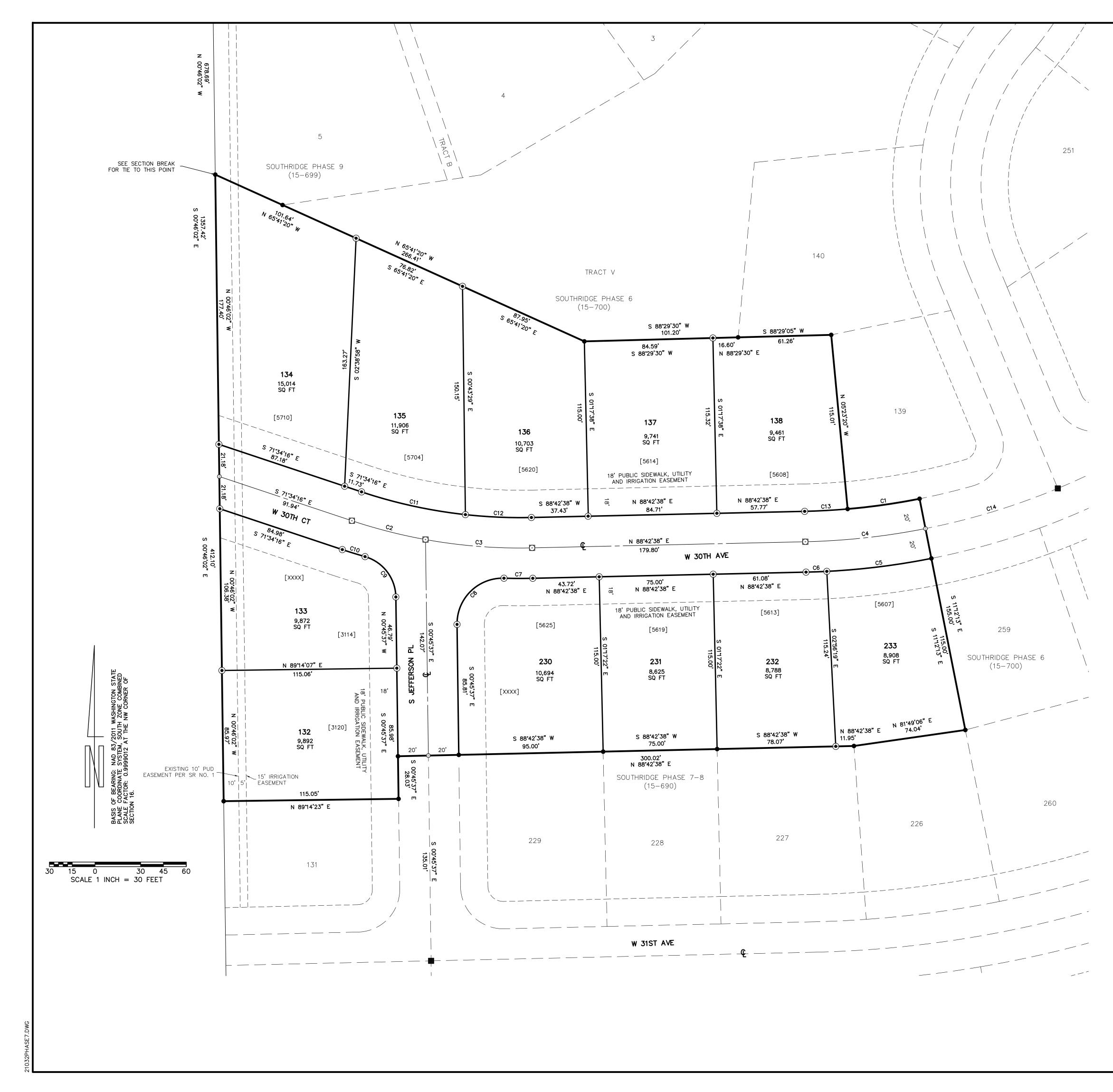
NOTARY PUBLIC IN AND FOR THE STATE OF RESIDING AT \_\_\_\_\_

MY COMMISSION EXPIRES:

A SUF		OF A POR	<b>IASE 10</b> TION OF	
		OF THE NW		
SECT		T8N, R29E, KENNEWICI	•	
BENT	•••••••	INTY, WASHI	•	
	JOB NO. 21-	032 MAY 11, 2021		
	SHE	ET 2 OF 2		
APPROVALS				
ZIPLY FIBER		TITLE	DATE	
CASCADE NATURAL GAS CORPORATION		TITLE	DATE	
CHARTER COMMUNICATION		TITLE	DATE	
THE ANNEXED PLAT IS HEREBY APPROV STATE OF WASHINGTON.	VED BY AND FOR	THE CITY OF KENNEWICH	<i>ς</i> ,	
CITY OF KENNEWICK PLAT ADMINISTRAT	OR	DATE		
FP 21-04/PLN-2021-00975 1-1689-2				
KENNEWICK CITY ENGINEER		DATE		
MAYOR, CITY OF KENNEWICK		DATE		
ATTEST:				
CITY CLERK		DATE		
KENNEWICK IRRIGATION HEREBY CERTIFY THAT THE PROPERTY KENNEWICK IRRIGATION DISTRICT, THAT SERVE ALL LOTS SHOWN HEREON. I FU WATER UNDER THE OPERATING RULES J OF RCW 58.17.310 AND THAT ALL ASSI	Y DESCRIBED HER THE IRRIGATION I RTHER CERTIFY T AND REGULATION	EIN IS LOCATED WITHIN EASEMENTS SHOWN ON T HAT THOSE LOTS WHICH OF THE DISTRICT HAVE	HIS PLAT ARE ADEQUATE TO ARE ENTITLED TO IRRIGATION SATISFIED THE REQUIREMENTS	
KENNEWICK IRRIGATION DISTRICT		DATE		
			TILITY DISTRICT NO. 1.	
PUBLIC UTILITY DISTRIC THE UTILITY EASEMENTS ARE HEREBY A BENTON PUD BENTON COUNTY TREA	APPROVED BY BEI 	NTON COUNTY PUBLIC U		
THE UTILITY EASEMENTS ARE HEREBY A BENTON PUD BENTON COUNTY TREA	APPROVED BY BEI 	NTON COUNTY PUBLIC U		
THE UTILITY EASEMENTS ARE HEREBY A BENTON PUD BENTON COUNTY TREA I HEREBY CERTIFY THAT THE TAXES OF INCLUDING THE YEAR A.D., PA BENTON COUNTY TREASURER	APPROVED BY BEI 	NTON COUNTY PUBLIC UT DATE CRIBED HEREON HAVE BE 16892000002014 DATE		
THE UTILITY EASEMENTS ARE HEREBY A BENTON PUD BENTON COUNTY TREA I HEREBY CERTIFY THAT THE TAXES OF INCLUDING THE YEAR A.D., PA BENTON COUNTY TREASURER	APPROVED BY BEI 	NTON COUNTY PUBLIC U		
THE UTILITY EASEMENTS ARE HEREBY A BENTON PUD BENTON COUNTY TREAS I HEREBY CERTIFY THAT THE TAXES OF INCLUDING THE YEARA.D., PA BENTON COUNTY TREASURER BENTON COUNTY TREASURER BENTON COUNTY ASSESSOR DEDICATION: WE, SOUTHRIDGE TRI-CTIES DEVELOPMI OWNERS OF THE TRACT OF LAND DESC PLATTED INTO LOTS AND BLOCKS AS	APPROVED BY BEI	NTON COUNTY PUBLIC UT DATE CRIBED HEREON HAVE BE 6892000002014 DATE DATE DATE DATE	EN PAID TO AND LLC, HEREBY CERTIFY THAT WE A SED SAID LAND TO BE SURVEYED IGHT-OF-WAYS AND THE UTILITY	AND EASEME
THE UTILITY EASEMENTS ARE HEREBY A BENTON PUD BENTON COUNTY TREAS I HEREBY CERTIFY THAT THE TAXES OF INCLUDING THE YEAR A.D., PA BENTON COUNTY TREASURER BENTON COUNTY TREASURER BENTON COUNTY ASSESSOR DEDICATION: WE, SOUTHRIDGE TRI-CTIES DEVELOPMI OWNERS OF THE TRACT OF LAND DESC PLATTED INTO LOTS AND BLOCKS AS S ARE HEREBY DEDICATED TO THE USE	APPROVED BY BEI	NTON COUNTY PUBLIC UT DATE CRIBED HEREON HAVE BE 6892000002014 DATE DATE DATE DATE	EN PAID TO AND LLC, HEREBY CERTIFY THAT WE A SED SAID LAND TO BE SURVEYED IGHT-OF-WAYS AND THE UTILITY ON SHALL HEREAFTER BE DESIGN DATE	AND EASEMEI
THE UTILITY EASEMENTS ARE HEREBY A BENTON PUD BENTON COUNTY TREAS I HEREBY CERTIFY THAT THE TAXES OF INCLUDING THE YEARA.D., PA BENTON COUNTY TREASURER BENTON COUNTY TREASURER BENTON COUNTY ASSESSOR DEDICATION: WE, SOUTHRIDGE TRI-CTIES DEVELOPMI OWNERS OF THE TRACT OF LAND DESC PLATTED INTO LOTS AND BLOCKS AS S ARE HEREBY DEDICATED TO THE USE THE NAME "SOUTHRIDGE PHASE 10".	APPROVED BY BEI	NTON COUNTY PUBLIC UT DATE DATE CRIBED HEREON HAVE BE 16892000002014 DATE DATE DATE DATE DATE DATE MADE CONSTRUCTION, ND THAT WE HAVE CAU AND THAT WE HAVE CAU AND THAT SAID SUBDIVISI	EN PAID TO AND LLC, HEREBY CERTIFY THAT WE A SED SAID LAND TO BE SURVEYED IGHT-OF-WAYS AND THE UTILITY ON SHALL HEREAFTER BE DESIGN DATE	AND EASEME
THE UTILITY EASEMENTS ARE HEREBY A BENTON PUD BENTON COUNTY TREASUREAL HEREBY CERTIFY THAT THE TAXES ON INCLUDING THE YEARA.D., PA BENTON COUNTY TREASURER BENTON COUNTY TREASURER DEDICATION: WE, SOUTHRIDGE TRI-CTIES DEVELOPMI OWNERS OF THE TRACT OF LAND DESC PLATTED INTO LOTS AND BLOCKS AS S ARE HEREBY DEDICATED TO THE USE THE NAME "SOUTHRIDGE PHASE 10". BEN KRUSE PETER P. STRIZHAK	APPROVED BY BEI	NTON COUNTY PUBLIC UT DATE CRIBED HEREON HAVE BE 16892000002014 DATE DATE DATE DATE DATE DATE MANAGING PARTNER FO SOUTHRIDGE TRI-CITIES DEVELOPMENT, LLC	EN PAID TO AND LLC, HEREBY CERTIFY THAT WE A SED SAID LAND TO BE SURVEYED IGHT-OF-WAYS AND THE UTILITY ON SHALL HEREAFTER BE DESIGN DATE	AND EASEME
THE UTILITY EASEMENTS ARE HEREBY A BENTON PUD BENTON COUNTY TREAS HEREBY CERTIFY THAT THE TAXES OF INCLUDING THE YEAR	APPROVED BY BEI	NTON COUNTY PUBLIC UT DATE CRIBED HEREON HAVE BE 16892000002014 DATE DATE DATE DATE DATE DATE MANAGING PARTNER FO SOUTHRIDGE TRI-CITIES DEVELOPMENT, LLC	EN PAID TO AND LLC, HEREBY CERTIFY THAT WE A SED SAID LAND TO BE SURVEYED IGHT-OF-WAYS AND THE UTILITY ON SHALL HEREAFTER BE DESIGN DATE	AND EASEME
THE UTILITY EASEMENTS ARE HEREBY A BENTON PUD BENTON COUNTY TREAS HEREBY CERTIFY THAT THE TAXES OF INCLUDING THE YEARA.D., PA BENTON COUNTY TREASURER BENTON COUNTY TREASURER BENTON COUNTY ASSESSOR DEDICATION: WE, SOUTHRIDGE TRI-CTIES DEVELOPMI OWNERS OF THE TRACT OF LAND DESC PLATTED INTO LOTS AND BLOCKS AS ARE HEREBY DEDICATED TO THE USE THE NAME "SOUTHRIDGE PHASE 10". BEN KRUSE PETER P. STRIZHAK ACKNOWLEDGMENT STATE OFSS. } I THE UNDERSIGNED, A NOTARY IN AN	APPROVED BY BEI	NTON COUNTY PUBLIC UT DATE CRIBED HEREON HAVE BE 6892000002014 DATE DATE DATE DATE DATE ND THAT WE HAVE CAUS ND THAT WE HAVE CAUS ND THAT SAID SUBDIVISI MANAGING PARTNER FO SOUTHRIDGE TRI-CITIES DEVELOPMENT, LLC DATE	EN PAID TO AND LLC, HEREBY CERTIFY THAT WE A SED SAID LAND TO BE SURVEYED IGHT-OF-WAYS AND THE UTILITY ON SHALL HEREAFTER BE DESIGN DATE	AND EASEME
THE UTILITY EASEMENTS ARE HEREBY / BENTON PUD BENTON COUNTY TREAS HEREBY CERTIFY THAT THE TAXES ON INCLUDING THE YEAR	APPROVED BY BEI	NTON COUNTY PUBLIC UT DATE CRIBED HEREON HAVE BE 6892000002014 DATE DATE DATE DATE OATE ND THAT WE HAVE CAU AND THAT WE HAVE CAU AND THAT SAID SUBDIVISI MANAGING PARTNER FO SOUTHRIDGE TRI-CITIES DEVELOPMENT, LLC DATE	EN PAID TO AND  LLC, HEREBY CERTIFY THAT WE A SED SAID LAND TO BE SURVEYED IGHT-OF-WAYS AND THE UTILITY ON SHALL HEREAFTER BE DESIGN  DR DATE  HEREBY CERTIFY  E EXECUTED THE STRUMENT AS HIS FREE	AND EASEME
THE UTILITY EASEMENTS ARE HEREBY A BENTON PUD BENTON COUNTY TREA I HEREBY CERTIFY THAT THE TAXES OF INCLUDING THE YEARA.D., PA BENTON COUNTY TREASURER BENTON COUNTY TREASURER BENTON COUNTY ASSESSOR DEDICATION: WE, SOUTHRIDGE TRI-CTIES DEVELOPMI OWNERS OF THE TRACT OF LAND DESC PLATTED INTO LOTS AND BLOCKS AS S ARE HEREBY DEDICATED TO THE USE THE NAME "SOUTHRIDGE PHASE 10". BEN KRUSE PETER P. STRIZHAK ACKNOWLEDGMENT STATE OFSS. } I THE UNDERSIGNED, A NOTARY IN ANI THAT ON THIS DAY OF PERSONALLY APPEARED BEFORE ME, K FOREGOING "DEDICATION", AND ACKNO' AND VOLUNTARY ACT AND DEED FOR STATED THAT HE IS AUTHORIZED TO E	APPROVED BY BEI SURER N THE LAND DESC ARCEL NUMBER 11 ENT, LLC AND PR CRIBED HEREON A SHOWN HEREON A OF THE PUBLIC A OF THE PUBLIC A TITLE TITLE CNOWN TO ME TO WLEDGED TO ME THE USES AND P EXECUTE SAID INS	NTON COUNTY PUBLIC UT DATE CRIBED HEREON HAVE BE 6892000002014 DATE DATE DATE DATE DATE OATE MANAGING PARTNER FO SOUTHAT SAID SUBDIVISI MANAGING PARTNER FO SOUTHRIDGE TRI-CITIES DEVELOPMENT, LLC DATE DATE	EN PAID TO AND  LLC, HEREBY CERTIFY THAT WE A SED SAID LAND TO BE SURVEYED IGHT-OF-WAYS AND THE UTILITY ON SHALL HEREAFTER BE DESIGN  DATE  HEREBY CERTIFY  EXECUTED THE STRUMENT AS HIS FREE ONED, AND ON OATH	AND EASEMEI
THE UTILITY EASEMENTS ARE HEREBY A BENTON PUD BENTON PUD BENTON COUNTY TREASURER BENTON COUNTY TREASURER BENTON COUNTY TREASURER BENTON COUNTY ASSESSOR DEDICATION: WE, SOUTHRIDGE TRI-CTIES DEVELOPMI OWNERS OF THE TRACT OF LAND DESK PETER P. STRIZHAK BEN KRUSE PETER P. STRIZHAK ACKNOWLEDGMENT STATE OFSS. } I THE UNDERSIGNED, A NOTARY IN ANI THAT ON THIS DAY OF PERSONALLY APPEARED BEFORE ME, K FOREGOING "DEDICATION", AND ACKNO' AND VOLUNTARY ACT AND DEED FOR STATED THAT HE IS AUTHORIZED TO E IN WITNESS WHEREOF I HAVE HEREUNT YEAR FIRST ABOVE WRITTEN.	APPROVED BY BEI SURER N THE LAND DESC ARCEL NUMBER 11 ENT, LLC AND PR CRIBED HEREON A SHOWN HEREON A OF THE PUBLIC A OF THE PUBLIC A TITLE TITLE TITLE TO SET MY HAND TE OF	NTON COUNTY PUBLIC UT DATE DATE CRIBED HEREON HAVE BE 16892000002014 DATE DATE DATE DATE DATE DATE DATE ND THAT WE HAVE CAUS AND THAT WE HAVE CAUS AND THAT SAID SUBDIVISI MANAGING PARTNER FO SOUTHRIDGE TRI-CITIES DEVELOPMENT, LLC DATE DATE	EN PAID TO AND  LLC, HEREBY CERTIFY THAT WE A SED SAID LAND TO BE SURVEYED IGHT-OF-WAYS AND THE UTILITY ON SHALL HEREAFTER BE DESIGN  DATE  HEREBY CERTIFY  EXECUTED THE STRUMENT AS HIS FREE ONED, AND ON OATH	AND EASEMEI
THE UTILITY EASEMENTS ARE HEREBY / BENTON PUD BENTON COUNTY TREAS I HEREBY CERTIFY THAT THE TAXES OF INCLUDING THE YEARA.D., PA BENTON COUNTY TREASURER BENTON COUNTY TREASURER BENTON COUNTY ASSESSOR DEDICATION: WE, SOUTHRIDGE TRI-CTIES DEVELOPMI OWNERS OF THE TRACT OF LAND DESS PLATED INTO LOTS AND BLOCKS AS PLATED INTO LOTS AND BLOCKS AS ARE HEREBY DEDICATED TO THE USE OF THE NAME "SOUTHRIDGE PHASE 10". BEN KRUSE PETER P. STRIZHAK ACKNOWLEDGMENT STATE OFSS. } I THE UNDERSIGNED, A NOTARY IN ANI THAT ON THIS DAY OF PERSONALLY APPEARED BEFORE ME, K FOREGOING "DEDICATION", AND ACKNO' AND VOLUNTARY ACT AND DEED FOR STATED THAT HE IS AUTHORIZED TO E IN WITNESS WHEREOF I HAVE HEREUNT YEAR FIRST ABOVE WRITTEN.	APPROVED BY BEI	NTON COUNTY PUBLIC UT DATE DATE CRIBED HEREON HAVE BE 16892000002014 DATE DATE DATE DATE DATE DATE DATE ND THAT WE HAVE CAUS AND THAT WE HAVE CAUS AND THAT SAID SUBDIVISI MANAGING PARTNER FO SOUTHRIDGE TRI-CITIES DEVELOPMENT, LLC DATE DATE	EN PAID TO AND  LLC, HEREBY CERTIFY THAT WE A SED SAID LAND TO BE SURVEYED IGHT-OF-WAYS AND THE UTILITY ON SHALL HEREAFTER BE DESIGN  DATE  HEREBY CERTIFY  EXECUTED THE STRUMENT AS HIS FREE ONED, AND ON OATH	AND EASEME

MGS PASCO, INC. MAKES NO WARRANTIES AS TO MATTERS OF 6303 BURDEN BLVD., SUITE E UNWRITTEN TITLE SUCH AS ADVERSE POSSESSION, ACQUIESCENCE, PASCO, WA 99301 ESTOPPLE, ETC. (509) 544-7802

(509) 544–7802



# SOUTHRIDGE PHASE 10

A SUBDIVISION OF A PORTION OF THE NW 1/4 OF THE NW 1/4 OF SECTION 16 T8N, R29E, W.M., CITY OF KENNEWICK BENTON COUNTY, WASHINGTON JOB NO. 21-032 MAY 11, 2021 SHEET 2 OF 2

DATE

## NOTES:

1) FOR MAINTENANCE AGREEMENT, CC & R'S AND DEVELOPERS AGREEMENT, SEE DOCUMENTS RECORDED UNDER AUDITOR'S FILE NUMBERS, 2015-008605, 2015-008601, 2007-008507, 2015-028840 AND 2015-005300, BENTON COUNTY, WASHINGTON.

### LEGEND

- INDICATES FOUND 5/8" IRON REBAR WITH YPC AS SET IN SURVEY REFERENCE NO'S 16, 18, 19.
- INDICATES SET 5/8" x 30" IRON REBAR WITH YPC STAMPED:
- "BETHJE 38490" INDICATES SET BRASS CAP STAMPED: "BETHJE 38490" IN MONUMENT CASE
- INDICATES FOUND BRASS CAP IN MONUMENT CASE AS SET IN SURVEY REFERENCE NO. 16 AND 18.
- [XXXX] INDICATES INDICATES STREET ADDRESS

O INDICATES CALCULATED POSITION, NOTHING SET

#### SURVEYOR'S CERTIFICATE

I KEVIN L. BETHJE, A PROFESSIONAL LAND SURVEYOR IN THE STATE OF WASHINGTON (REGISTRATION No. 38490) HEREBY CERTIFY THAT THE SURVEY SHOWN HEREON IS BASED ON AN ACTUAL FIELD SURVEY OF THE LAND DESCRIBED HEREON AND THAT SAID SURVEY IS TRUE AND CORRECT TO THE BEST OF MY KNOWLEDGE. SAID SURVEY WAS PERFORMED BY ME OR UNDER MY DIRECT SUPERVISION IN CONFORMANCE WITH THE REQUIREMENTS OF THE SURVEY RECORDING ACT AT THE REQUEST OF BEN KRUSE IN JANUARY 2021.

KEVIN L. BETHJE, PROFESSIONAL LAND SURVEYOR CERTIFICATE NO. 38490

CURVE TABLE								
CURVE	RADIUS	DELTA	ARC DIST.	CHORD BEARING	CHORD DIST.			
C1	440.00'	6"13'36"	47.82'	N 81°54'35" E	47.79'			
C2	350.00'	8"11'13"	50.01'	S 75 <b>°</b> 39'52" E	49.97'			
C3	350.00'	11 <b>°</b> 31'53"	70.44'	S 85°31'25" E	70.32'			
C4	460.00'	9 <b>*</b> 54'51"	79.60'	N 83°45'12" E	79.50'			
C5	480.00'	8 <b>*</b> 16'55"	69.38'	N 82 <b>°</b> 56'15" E	69.32'			
C6	480.00'	1 <b>•</b> 37'56"	13.67'	N 87°53'40" E	13.67'			
C7	370.00'	2 <b>*</b> 56'09"	18.96'	S 89 <b>°</b> 49'17" E	18.96'			
C8	30.00'	92 <b>°</b> 24'24"	48.38'	S 45°26'35" W	43.31'			
C9	28.00'	73"14'09"	35.79'	N 37°22'41" W	33.40'			
C10	370.00'	2 <b>°</b> 25'30"	15.66'	S 72°47'01" E	15.66'			
C11	330.00'	12 <b>°</b> 10'00"	70.08'	S 77 <b>°</b> 39'16" E	69.94'			
C12	330.00'	7 <b>°</b> 33'06"	43.49'	S 87 <b>°</b> 30'49" E	43.46'			
C13	440.00'	3•41'15"	28.32'	N 86°52'00" E	28.31'			
C14	460.00'	11 <b>°</b> 21'05"	91.13'	N 73°07'14" E	90.99'			

### SURVEY REFERENCE

1) WASHINGTON DEPARTMENT OF NATURAL RESOURCES SURVEY, BOOK 1, PAGE 1037, DATED 1986

- 2) SHORT PLAT VOLUME 1, PAGE 1772, DATED 1992
- 3) WASHINGTON DEPARTMENT OF TRANSPORTATION, SR 82 "GOOSE GAP ROAD VICINITY TO JCT 14" RIGHT- OF-WAY & LIMITED ACCESS PLAN, SHEET 28 & 34, DATED 01-18-1980
- 4) MUNNELL SURVEY VOLUME 1, PAGE 10, DATED 1985 5) GALVIN SURVEY VOLUME 1, PAGE 3944, DATED 2008
- 6) GALVIN SURVEY VOLUME 1, PAGE 3945, DATED 2008
- AMENDED SHORT PLAT VOLUME 1, PAGE 3188, DATED 2009 8) AMENDED SHORT PLAT VOLUME 1, PAGE 3085, DATED 2008
- 9) BINDING SITE PLAN RECORD OF SURVEY VOLUME 1, PAGE 3984 , DATED 2009 9) BINDING SITE PLAN RECORD OF SURVEY VOLUME 1, PAGE
- 3984 , DATED 2009
- 10) "SOUTHRIDGE PHASE 1" VOLUME 15, PAGE 325 11) "SOUTHRIDGE PHASE 2A" VOLUME 15, PAGE 445
- 12) "SOUTHRIDGE PHASE 2B" VOLUME 15, PAGE 462
- 13) "SOUTHRIDGE PHASE 3" VOLUME 15, PAGE 522 14) "SOUTHRIDGE PHASE 4" VOLUME 15, PAGE 558
- 15) "SOUTHRIDGE PHASE 5" VOLUME 15, PAGE 679 16) "SOUTHRIDGE PHASE 7-8" VOLUME 15, PAGE 690
- 17) BETHJE SURVEY, VOLUME 1, PAGE 5250
- 18) "SOUTHRIDGE PHASE 6" VOLUME 15, PAGE 700 19) "SOUTHRIDGE PHASE 9" VOLUME 15, PAGE 699

MGS PASCO, INC. MAKES NO WARRANTIES AS TO MATTERS OF UNWRITTEN TITLE SUCH AS ADVERSE POSSESSION, ACQUIESCENCE, ESTOPPLE, ETC. (509) 544-7802

PREPARED BY: MGS PASCO, INC

PARCEL NUMBER 116892000002014

OWNER (2014): SOUTHRIDGE TRI-CITIES DEVELOPMENT LLC. ADDRESS: 8205 N DIVISION, SPOKANE, WA 99208 OWNER (2014): PRO MADE CONSTRUCTION, LLC

BENCH MARK: CITY OF KENNEWICK CONTROL POINT K0927 2" BRASS CAP THE NORTHWEST CORNER OF SECTION 16 ELEVATION = 883.00 NAVD88



Council Agenda	Agenda Item Number	3.h.	Council Date	06/15/2021	Consent Agenda 🗴
Coversheet	Agenda Item Type	Contract/Agre	ement/Lease		Ordinance/Reso
	Subject	A-1 Purchase	& Sale Agreem	ent Amendment No. 3	
	Ordinance/Reso #		Contract #		Public Mtg / Hrg
	Project #		Permit #		Other
KENNEW CK	Department	City Attorney			Quasi-Judicial

#### **Recommendation**

Staff recommends approval of Addendum No. 3 amending the Purchase and Sale Agreement with A-1 Pearl Development Group LLC.

#### Motion for Consideration

I move to authorize the Mayor to sign Addendum No.3 to the Purchase and Sale Agreement between the City of Kennewick and A-1 Pearl Development Group, LLC.

#### <u>Summary</u>

On September 3, 2019 the City and A1 Pearl Development Group, LLC. entered into a Purchase and Sale Agreement for City property adjacent to the Three Rivers Convention Center for the purposes of a public private project to expand the convention center and construct a second hotel connected to the expansion. At that time, the parties did not anticipate the impacts of COVID-19 and the shutdown of the state's economy due to the Governor's Stay Home Stay Healthy emergency orders as well as the shutdown of numerous states throughout the country. The continued restrictions on travel, large event gatherings and the downturn in the economy has made it challenging for A-1 Pearl to obtain investors for the private portion of the project as contemplated in the Purchase and Sale Agreement. At the May 25, 2021 council workshop, A-1 Pearl provided a status report regarding their efforts to pursue financing for the project. A-1 Pearl requested council consider an additional amendment to the Purchase and Sale Agreement removing the requirement to construct the 40,000 square foot commercial retail structure on Parcel A in conjunction with the hotel. A-1 Pearl also requested an additional extension of the due diligence deadlines. As council may recall, on July 21, 2020, the parties approved Addendum No. 2 which extended the due diligence period by 24 months. The Purchase and Sale Agreement as amended by Addendum No. 2 gives the Purchaser until September 3, 2023 to complete the due diligence, obtain financing and proceed to closing. As such, staff is not recommending council agree to an additional extension at this time. Staff has prepared Addendum No. 3, which removes the requirement to construct the commercial retail structure on Parcel A, and instead requires a Deed restriction limiting the uses that may be constructed on the undeveloped portion of Parcel A to those which are compatible with the hotel and convention center.

Alternetives		
Alternatives		
None		
Fiscal Impact		
None		
r	Christina Perez	
Through	Jun 09, 13:47:52 GMT-0700 2021	Attachments: Addendum No 3
Dentiliand Annual	Lisa Beaton	
Dept Head Approval	Jun 09, 13:55:07 GMT-0700 2021	
	Dan Legard	
City Mgr Approval	Jun 10, 11:32:40 GMT-0700 2021	Recording Required?

### Addendum No. 3 Amending Purchase and sale agreement Between The City of Kennewick And A1 Pearl Development Group, LLC

THIS MODIFICATION TO THE PURCHASE AND SALE AGREEMENT for City property adjacent to the Three Rivers Convention Center is made and entered into this \_\_\_\_\_ day of \_\_\_\_\_, 2021, by and between the CITY OF KENNEWICK, a Washington municipal corporation, hereinafter referred to as "City", and A1 PEARL DEVELOPMENT GROUP, L.L.C., a Washington Limited Liability Company, hereinafter referred to as "Purchaser."

WHEREAS, the current Purchase and Sale Agreement between the City and Purchaser was executed on September 3, 2019; and

WHEREAS, on December 17, 2019 the parties executed Addendum No. 1 which amended the Purchase and Sale Agreement to change the purchaser from A-1 Pearl, LLC to A-1 Pearl Development Group, LLC; and

WHEREAS, at the time the agreement was executed the parties did not anticipate the impacts of COVID-19 and the shutdown of the state's economy due to the Governor's Stay Home Stay Healthy emergency orders as well as the shutdown of numerous states throughout the country; and

WHEREAS, as a result of the shutdown the tourist and convention industry, as well as all private business and municipal government experienced revenue loss; and

WHEREAS, on July 21, 2020 the parties executed Addendum No. 2 which further amended the Purchase and Sale Agreement by extending the due diligence, inspection and financing deadlines for both parties by 24 months; and

WHEREAS, the Purchase and Sale Agreement as amended by Addendum No. 2 gives the Seller until September 3, 2022 to secure financing for the public portion of the project and the Purchaser has until September 3, 2023 to secure financing for the private portion and complete its due diligence to proceed to closing; and

WHEREAS, the parties acknowledge the year-long restrictions on travel, large event gatherings and the downturn in the economy has and will continue to make it challenging for the Purchaser to obtain investors for the private portion of the project; and WHEREAS, the parties acknowledge the impacts of COVID-19 and the shutdown of the economy has affected the commercial lending market making it difficult for the Purchaser to obtain financing for all of the components of the project on Parcel A; and

WHEREAS, the Purchaser has requested an additional amendment to the Purchase and Sale Agreement, Purchaser is asking Seller to remove the requirement to construct a 40,000 square foot commercial/retail structure on Parcel A in conjunction with construction of the hotel project; and

WHEREAS, the Seller agrees to defer construction of the 40,000 square foot commercial/retail structure on Parcel A, so long as only uses complimentary and compatible with the entertainment and convention complexes are constructed on Parcel A in the future; NOW THEREFORE,

IN CONSIDERATION OF THE MUTUAL COVENANTS CONTAINED HEREIN, it is agreed as follows:

Section 1. Amendment to Section 1(e) "Purchase and Sale":

(a) Paragraph (e) of Section 1 is hereby amended to state "If the conditions in Section 3 of this Agreement are met, the Purchaser intends to construct on Parcel A, a high quality hotel facility and required surface parking for this new facility."

Section 2. Amendment to Section 3 "Conditions for Closing":

- (a) Paragraph (a) of Section 3(a), the first sentence is hereby amended to state, "Purchaser and Seller agree that closing of the sale of Parcel A and the Option to Purchase Parcel B noted above is contingent upon the Purchaser acquiring the EB-5 and bank financing necessary to construct at its sole cost the project described as follows: (1)a four to sevenstory high quality convention hotel facility, equivalent to an upper mid-scale hotel; and (2) the required surface parking to support these additional structures with a reciprocal parking agreement with the City and related to the Convention Center expansion parcel, in a form reasonably acceptable to both parties."
- (b) Starting with the second sentence of Paragraph (b) of Section 3(b), this section is hereby amended to state, "the parties agree that if Seller does not secure financing for the public portion of the project within 36 months of the execution of this Agreement, and Purchaser elects to purchase Parcel A, the Purchaser may construct a retail structure and the required parking first and delay construction of the hotel facility until such time as the Seller secures its financing for the Convention Center expansion. The parties agree that if Parcel A is sold to Purchaser without the Seller securing financing for the public portion of the project prior to closing, Parcel A will be conveyed subject to a deed restriction limiting the use of the property to only the hotel connected to the future expansion of the Convention Center, and a commercial retail structure designed for commercial uses supporting the Convention Center as described herein, and the required parking as depicted in Exhibit C."

ADDENDUM NO. 3 - Page 2

(c) Paragraph (b) of Section 3(b) is further amended with the addition of the following provision, "The parties agree that if Purchaser obtains financing for the hotel and Seller obtains financing for the Convention Center expansion, Parcel A will be sold to Purchaser with a deed restriction limiting the use of the remaining undeveloped portion of Parcel A to the following commercial uses which support the project and the entertainment district as a whole: sports bars and taverns, restaurants, brewpub and micro-breweries, bakeries retail, craft distilleries, Espresso stands, retail clothing stores, wineries type A per KMC 18.09.2215(1) and fitness facilities."

<u>Section 3</u>. All other terms and conditions contained in the Purchase and Sale Agreement dated September 3, 2019, as Amended on December 17, 2019 by Addendum No. 1, and as Amended on July 21, 2020 by Addendum No. 2, and not specifically amended above or inconsistent with the terms as amended above, shall remain in full force and effect.

#### **SELLER**

#### CITY OF KENNEWICK

By:\_\_

DON BRITAIN, Mayor

Approved as to form:

LISA BEATON, City Attorney

#### **PURCHASER**

A1 PEARL DEVELOPMENT GROUP, L.L.C.

By: \_

VIJAY PATEL, Managing Member

Approved as to form:

Print Name	
Attorney for	, L.L.C.

ADDENDUM NO. 3 – Page 3

STATE OF WASHINGTON ) ) ss.

)

) ss.

)

County of Benton

On the \_\_\_\_\_ day of \_\_\_\_\_, 2021 before me, the undersigned, a Notary Public in and for the State of Washington, duly commissioned and sworn, personally appeared DON BRITAIN, to me known to be the Mayor of the CITY OF KENNEWICK, the corporation that executed the within and foregoing instrument and acknowledged said instrument to be the free and voluntary act and deed of said municipal corporation for the uses and purposes therein mentioned, and on oath stated that he is authorized to execute said instrument and that the seal affixed is the corporate seal of the City of Kennewick.

IN WITNESS WHEREOF, I have hereunto set my hand and affixed my official seal the day and year first above written.

Notary Public in and for the State of Washington, residing at \_\_\_\_\_\_. My Commission Expires: \_\_\_\_\_\_.

#### STATE OF WASHINGTON )

County of Benton

On the \_\_\_\_\_ day of \_\_\_\_\_, 2021 before me, the undersigned, a Notary Public in and for the State of Washington, duly commissioned and sworn, personally appeared VIJAY PATEL to me known to be the Managing Member of A1 PEARL DEVELOPMENT GROUP, LLC., the corporation that executed the within and foregoing instrument and acknowledged said instrument to be the free and voluntary act and deed of said corporation for the uses and purposes therein mentioned, and on oath stated that he is authorized to execute said instrument.

IN WITNESS WHEREOF, I have hereunto set my hand and affixed my official seal the day and year first above written.

Notary Public in and for the State of Washington, residing at \_\_\_\_\_\_. My Commission Expires: \_\_\_\_\_\_.

ADDENDUM NO. 3 – Page 4

Council Agenda	Agenda Item Number	5 a (1)	Council Date	06/15/2021	Consent Agenda
Coversheet	Agenda Item Type	Ordinance	_		1
	Subject		s to KMC 9.32		Ordinance/Reso 🗴
	Ordinance/Reso #	5917	Contract #	ŧ	Public Mtg / Hrg
	Project #		Permit #		Other
KENNEWICK				*	Quasi-Judicial
	Department	City Attorney			
Recommendation					
Adopt Ordinance 5917.					
Motion for Consideration	on				
I move to adopt Ordinar					
Summary					
	ernor Inslee signed Engros				
paraphernalia for persor	trolled Substance from a final use.	elony to a mise	demeanor. The	o di also decriminalizes	possession of arug
	nendments were discussed				· · ·
	e prosecute drug possessi			•	
	e is recommending that R0 nto the KMC by reference			· · ·	
	plicative and/or inconsister		-		seded to remove
	s KMC 9.32.020 by remov	-			
	oducts by those under 21), rdinance 5917 also amend			, .	
	ate law which in effect dec			с с	
	es subsection 5 due to lack	of utility giver	n the other chan	nges and to address pote	ential preemption
concerns with State law					
Alternetives					
Alternatives					
None recommended.					
Fiscal Impact					
None.					
	Jessica	Foltz			
Through	Jun 09, 11:30:20 (			Attachments: Ordinance	
	Lisa Be			Ordinance - Redline	
Dept Head Approval	Jun 09, 11:43:25 0	GMT-0700 2021			
City Mgr Approval	Dan Le	-		Recording	
	Jun 10, 11:43:15 (	3MT-0700 202	1	Required?	

#### CITY OF KENNEWICK ORDINANCE NO. 5917

#### AN ORDINANCE RELATING TO DRUGS AND DRUG PARAPHERNALIA AND AMENDING SECTION 9.32.020 OF THE KENNEWICK MUNICIPAL CODE

# THE CITY COUNCIL OF THE CITY OF KENNEWICK, WASHINGTON, DO ORDAIN AS FOLLOWS:

<u>Section 1</u>. Section 9.32.020 of the Kennewick Municipal Code, be, and the same hereby is, amended to read as follows:

9.32.020: - Prohibited Acts.

- (1) It is unlawful for any person to intentionally smell or inhale the fumes of any type of substance containing a solvent having the property of releasing toxic vapors or fumes as defined in RCW 9.47A.010, which is hereby incorporated by reference as it is now or hereafter amended, or to induce any other person to do so, for the purpose of causing a condition of, or inducing symptoms of intoxication, elation, euphoria, dizziness, excitement, irrational behavior, exhilaration, paralysis, stupefaction, or dulling of the senses of the nervous system, or for the purpose of, in any manner, changing, distorting, or disturbing the audio, visual, or mental processes. This subsection does not apply to the inhalation of any anesthesia for medical or dental purposes. Unlawful inhalation under this subsection is a misdemeanor.
- (2) It is unlawful for any person to use drug paraphernalia to plant, propagate, cultivate, grow, harvest, manufacture, compound, convert, produce, process or prepare a controlled substance as defined by RCW 69.50 other than marijuana. Violation of this subsection is a misdemeanor.
- (3) It is unlawful for any person to deliver, possess with the intent to deliver, or manufacture with the intent to deliver, drug paraphernalia, knowing, or under circumstances where one reasonably should know, that it will be used to plant, propagate, cultivate, grow, harvest, manufacture, compound, convert, produce, process or prepare a controlled substance as defined by RCW 69.50 other than marijuana. Violation of this subsection is a misdemeanor.
- (4) It is unlawful to open a package containing marijuana, useable marijuana, marijuanainfused products, or marijuana concentrates, or consume marijuana, useable marijuana, marijuana-infused products, or marijuana concentrates in view of the general public. A person who violates this section is guilty of a class 3 civil infraction under KMC 1.12.030(3) and Chapter 7.80 RCW, not including statutory assessments.

(Ord. 5917 Sec. 1, 2021; Ord. 5893 Sec. 2, 2021; Ord. 5510 Sec. 1, 2013: Ord. 5475 Sec. 2, 2012: Ord. 5336 Sec. 2, 2011: Ord. 5169 Sec. 1, 2007: Ord. 3955 Sec. 1, 2001: Ord. 3924 Sec. 1, 2000: Ord. 3881 Sec. 1, 1999: Ord. 3790 Sec. 1, 1998: Ord. 3433 Sec. 1, 1993: Ord. 3060 Sec. 1, 1987: Ord. 2504 Sec. 1 (part), 1980: Ord. 2089 Sec. 2 (part), 1977)

<u>Section 2</u>. This ordinance shall be in full force and effect five days from and after its passage, approval and publication as required by law.

PASSED BY THE CITY COUNCIL OF THE CITY OF KENNEWICK, WASHINGTON, this 15<sup>th</sup> day of June, 2021, and signed in authentication of its passage this 15<sup>th</sup> day of June, 2021.

Attest:

#### DON BRITAIN, Mayor

June, 2021.

TERRI L. WRIGHT, City Clerk

Approved as to Form:

LISA BEATON, City Attorney

TERRI L. WRIGHT, City Clerk

ORDINANCE NO. 5917 filed and recorded in the office of the City Clerk of the City of Kennewick, Washington this 16<sup>th</sup> day of

DATE OF PUBLICATION\_\_\_\_\_

#### CITY OF KENNEWICK ORDINANCE NO. 5917

#### AN ORDINANCE RELATING TO DRUGS AND DRUG PARAPHERNALIA AND AMENDING SECTION 9.32.020 OF THE KENNEWICK MUNICIPAL CODE

# THE CITY COUNCIL OF THE CITY OF KENNEWICK, WASHINGTON, DO ORDAIN AS FOLLOWS:

<u>Section 1</u>. Section 9.32.020 of the Kennewick Municipal Code, be, and the same hereby is, amended to read as follows:

9.32.020: - Prohibited Acts.

- (1) It is unlawful for a person under the age of 21 to possess marijuana, marijuana infused products, or marijuana concentrates, regardless of THC concentration, unless the same was obtained directly from, or pursuant to, a valid prescription or order from a medical practitioner while acting in the course of his medical practice, or except as otherwise authorized by the laws of the State of Washington. Unlawful possession of marijuana by a person under the age of 21 is a misdemeanor.
- (2) It is unlawful for any person to intentionally smell or inhale the fumes of any type of substance containing a solvent having the property of releasing toxic vapors or fumes as defined in RCW 9.47A.010, which is hereby incorporated by reference as it is now or hereafter amended, or to induce any other person to do so, for the purpose of causing a condition of, or inducing symptoms of intoxication, elation, euphoria, dizziness, excitement, irrational behavior, exhilaration, paralysis, stupefaction, or dulling of the senses of the nervous system, or for the purpose of, in any manner, changing, distorting, or disturbing the audio, visual, or mental processes. This subsection does not apply to the inhalation of any anesthesia for medical or dental purposes. Unlawful inhalation under this subsection is a misdemeanor.
- (32) \_It is unlawful for any person to use drug paraphernalia to plant, propagate, cultivate, grow, harvest, manufacture, compound, convert, produce, process, or prepare, test, analyze, pack, repack, store, contain, conceal, inject, ingest, inhale, or otherwise induce into the human body a controlled substance as defined by RCW 69.50 other than marijuana. Violation of this subsection is a misdemeanor.
- (43) It is unlawful for any person to deliver, possess with the intent to deliver, or manufacture with the intent to deliver, drug paraphernalia, knowing, or under circumstances where one reasonably should know, that it will be used to plant, propagate, cultivate, grow, harvest, manufacture, compound, convert, produce, process, or prepare, test, analyze, pack, repack, store, contain, conceal, inject, ingest, inhale, or otherwise introduce into the human body a controlled substance as defined by RCW 69.50 other than marijuana. Violation of this subsection is a misdemeanor.
- (5) Except for violations of KMC 9.32.020(6), any person who violates any provision of this Chapter in a school or on a school bus, or within 1,000 feet of a school bus route stop

designated by the Kennewick or Richland School Districts, or within 1,000 feet of the perimeter of Kennewick or Richland School District grounds, in a public park, in a public housing project designated by the City Council as a drug free zone, or on a public transit vehicle or in a public transit stop shelter, shall be punished by a fine of not less than \$500.00 and ten days imprisonment, and no portion of such fine or imprisonment shall be suspended.

- (64) It is unlawful to open a package containing marijuana, useable marijuana, marijuana-infused products, or marijuana concentrates, or consume marijuana, useable marijuana, marijuana-infused products, or marijuana concentrates in view of the general public. A person who violates this section is guilty of a class 3 civil infraction under KMC 1.12.030(3) and Chapter 7.80 RCW, not including statutory assessments.
- (7) The possession, by a person 21 years of age or older of useable marijuana or marijuana infused products in amounts that do not exceed the following:
  - (a) One ounce of useable marijuana;
  - (b) Sixteen ounces of marijuana infused product in solid form; or
  - (c) Seventy two ounces of marijuana infused product in liquid form; is not a violation of this section, this chapter, or any other provision of the Kennewick Municipal Code.
- (8) It is unlawful for a person to possess useable marijuana in excess of one ounce, but less than 40 grams, except as otherwise authorized by the laws of the State of Washington. Unlawful possession of marijuana in excess of one ounce, but less than 40 grams, is a misdemeanor.

(Ord. 5917 Sec. 1, 2021; Ord. 5893 Sec. 2, 2021; Ord. 5510 Sec. 1, 2013: Ord. 5475 Sec. 2, 2012: Ord. 5336 Sec. 2, 2011: Ord. 5169 Sec. 1, 2007: Ord. 3955 Sec. 1, 2001: Ord. 3924 Sec. 1, 2000: Ord. 3881 Sec. 1, 1999: Ord. 3790 Sec. 1, 1998: Ord. 3433 Sec. 1, 1993: Ord. 3060 Sec. 1, 1987: Ord. 2504 Sec. 1 (part), 1980: Ord. 2089 Sec. 2 (part), 1977)

<u>Section 2</u>. This ordinance shall be in full force and effect five days from and after its passage, approval and publication as required by law.

PASSED BY THE CITY COUNCIL OF THE CITY OF KENNEWICK, WASHINGTON, this 15<sup>th</sup> day of June, 2021, and signed in authentication of its passage this 15<sup>th</sup> day of June, 2021.

Attest:

TERRI L. WRIGHT, City Clerk

DON BRITAIN, Mayor

ORDINANCE NO. 5917 filed and recorded in the office of the City Clerk of the City of Kennewick, Washington this 16<sup>th</sup> day of June, 2021. Approved as to Form:

LISA BEATON, City Attorney

TERRI L. WRIGHT, City Clerk

DATE OF PUBLICATION\_\_\_\_\_

Council Agenda	Agenda Item Number	5.a.(2) Co	uncil Date	06/15/2021	Consent Agenda	
Coversheet	Agenda Item Type	Ordinance	E		Ordinance/Reso 🗴	
	Subject	Subject Adding New Section to KMC 9.32				
	Ordinance/Reso #		Contract #		Public Mtg / Hrg	
	Project #		Permit #		Other	
KENNEWICK	Department	City Attorney			Quasi-Judicial	
Recommendation				I		
Adopt Ordinance 5918.						
Motion for Consideration	<u>n</u>					
I move to adopt Ordinanc	e 5918.					
Summary	or Inclos signed Engres	and Sanata Pill 547	6 which om	anda tha papalty act aut	tip BCW/60 50 4012	
On May 13, 2021, Goverr for Possession of a Contr				ends the penalty set out	. III KOVV 69.50.4013	
		,				
The bill and potential ame						
the City Attorney's Office						
the City Attorney's Office Marijuana) be adopted int	•		69.50.4014	(which provides the per	haity for Possession of	
		to accomption that.				
Ordinance 5918 adds a n			•	•		
substance—Penalty—Po		• • •	-	• •	• /	
69.50.4014 (Possession of offenses by the City Attor		narijuana—Penaity)	Into the KIM	C by reference to enable	e prosecution of these	
	ney s onice.					
<u>Alternatives</u>						
None recommended.						
Fiscal Impact None.						
 	11					
Through	Jessica Jun 09, 11:37:14 (			ttaahmanta:		
	Lisa Be			ttachments: Ordinance Ordinance - Redline		
Dept Head Approval	Jun 09, 11:44:18 (					
	Dan Le	gard				
City Mgr Approval	Jun 10, 11:45:35 (	-		Recording Required?		

#### CITY OF KENNEWICK ORDINANCE NO. 5918

AN ORDINANCE RELATING TO DRUGS AND DRUG PARAPHERNALIA AND ADDING SECTION 9.32.040 OF THE KENNEWICK MUNICIPAL CODE

THE CITY COUNCIL OF THE CITY OF KENNEWICK, WASHINGTON, DO ORDAIN AS FOLLOWS:

<u>Section 1</u>. There is hereby added a new Section 9.32.040 to the Kennewick Municipal Code to read as follows:

#### 9.32.040: RCW Sections Adopted.

The following RCW sections, as now or hereafter amended, are hereby adopted by reference as a part of this Chapter in all respects as though such sections were set forth herein in full:

RCW 69.50.4013 – Possession of controlled substance—Penalty—Possession of useable marijuana, marijuana concentrates, or marijuana-infused products—Delivery; and

RCW 69.50.4014 – Possession of forty grams or less of marijuana—Penalty.

(Ord. 5918, Sec. 1, 2021)

<u>Section 2</u>. This ordinance shall be in full force and effect five days from and after its passage, approval and publication as required by law.

PASSED BY THE CITY COUNCIL OF THE CITY OF KENNEWICK, WASHINGTON, this 15<sup>th</sup> day of June, 2021, and signed in authentication of its passage this 15<sup>th</sup> day of June, 2021.

Attest:	DON BRITAIN, Mayor						
TERRI L. WRIGHT, City Clerk	ORDINANCE NO. 5918 filed and recorded in the office of the City Clerk of the City of Kennewick, Washington this 16 <sup>th</sup> day of June, 2021.						
Approved as to Form:							
LISA BEATON, City Attorney	TERRI L. WRIGHT, City Clerk						
DATE OF PUBLICATION							

ORDINANCE 5918 - Page 1

#### CITY OF KENNEWICK ORDINANCE NO. 5918

AN ORDINANCE RELATING TO DRUGS AND DRUG PARAPHERNALIA AND ADDING SECTION 9.32.040 OF THE KENNEWICK MUNICIPAL CODE

THE CITY COUNCIL OF THE CITY OF KENNEWICK, WASHINGTON, DO ORDAIN AS FOLLOWS:

<u>Section 1</u>. There is hereby added a new Section 9.32.040 to the Kennewick Municipal Code to read as follows:

#### 9.32.040: RCW Sections Adopted.

<u>The following RCW sections, as now or hereafter amended, are hereby adopted by</u> reference as a part of this Chapter in all respects as though such sections were set forth herein in <u>full:</u>

<u>RCW 69.50.4013 – Possession of controlled substance—Penalty—Possession of useable</u> marijuana, marijuana concentrates, or marijuana-infused products—Delivery; and

RCW 69.50.4014 – Possession of forty grams or less of marijuana—Penalty.

#### (Ord. 5918, Sec. 1, 2021)

<u>Section 2</u>. This ordinance shall be in full force and effect five days from and after its passage, approval and publication as required by law.

PASSED BY THE CITY COUNCIL OF THE CITY OF KENNEWICK, WASHINGTON, this 15<sup>th</sup> day of June, 2021, and signed in authentication of its passage this 15<sup>th</sup> day of June, 2021.

DON BRITAIN, Mayor
ORDINANCE NO. 5918 filed and recorded in the office of the City Clerk of the City of Kennewick, Washington this 16 <sup>th</sup> day of June, 2021.
TERRI L. WRIGHT, City Clerk

ORDINANCE 5918 - Page 1

Council Acron			Council Date	06/15/2021	
Council Agend Coversheet				00/13/2021	Consent Agenda
Oover Sheet	Agenda Item Type Subject	Resolution	sportation Impr	overant Plan	Ordinance/Reso 🗴
	Ordinance/Reso #	21-08	Contract #		Public Mtg / Hrg 🗴
		21-06	<u> </u>		Other
	Project #	<u> </u>	Permit #		
KENNEW CK	Department	Public Works			Quasi-Judicial
Recommendation					
Staff recommends tha Improvement Plan for	at the City Council hold a pub 2022 - 2027.	blic hearing and	d adopt the annu	ual update of the Six-Yea	ar Transportation
Motion for Considera					
I move to adopt Resol	lution 21-08.				
<u>Summary</u>					
1st of each year, by fi	res each city to adopt an an rst holding a public hearing t sportation related projects to	o allow citizen	input for the upo	dated plan. As the title in	· / ·
In order to receive cor Improvement Plan.	nsideration for state or federa	al highway grai	nts, projects mu	st be listed in the Six-Ye	ar Transportation
Washington St. (Com	cts and cost estimates have plete Streets) – 1st Ave. to C n the updated TIP include (hi	columbia Drive			
<u>Alternatives</u>					
None recommended					
Fiscal Impact					
None					
Through	Sorin Ju Jun 08, 15:47:11 0			Attachments: STIP	
Dept Head Approval	Cary F Jun 09, 09:34:46 0			Map Resolution Presentation	
City Mgr Approval	Dan Le Jun 10, 11:54:18 (		1	Recording Required?	

lap	ROA	DWAY CAPITAL PROJECTS	Year 2022 Costs in \$ Thousands										
D**	Location	Description	Cost Type	2022	2023	2024	2025	2026	2027	Total			
	10th Avenue Reconstruction	Developer-driven project to reconstruct to 3-lane road	PE				336						
1	Clearwater-Steptoe									4,032			
•		illumination. Widen Clearwater for left turn storage. Roundabout or Traffic Signal @ Clearwater & 10th	CN					3,696		.,			
	10th Avenue/Morain Street	Construct traffic signal	PE				53	·					
2	Intersection		RW							610			
			CN					557					
	27th Avenue/Southridge	Construct northbound right turn slip lane at roundabout	PE			42							
3	Intersection		RW			63				525			
			CN				420						
	45th Avenue Widening	Reconstruct 2/3 lane road with curb, gutter, sidewalks,	PE					189					
4	Ely-Olympia	storm drainage, illumination, replace AC water lines.	RW					74		2,342			
			CN						2,079				
	Canal Drive/Edison Street	Construct second eastbound left turn lane (widen both	PE				145						
5	Intersection	east and west legs). Reconstruct accesses, sidewalk,	RW				158			1,497			
		frontage improvements, signal modification.						1,194					
	Traffic Signal @ Arrowhead and	Traffic Signal Construction	PE										
6	Steptoe		RW							400			
				400									
	5	Construct small diameter roundabout	PE			95							
7	Avenue Roundabout		RW			42				1,082			
			CN				945						
		Construct second southbound left turn lane. Signal	PE			98							
8	Street Intersection	modifications.	RW			112				1,187			
			CN				977						
		Developer-driven project to construct new 3-lane	PE					173					
9		collector road with curb, gutter, sidewalk, storm drainage	RW					457		2,536			
		and illumination	CN						1,906				
		Construct new 3rd northbound and southbound thru	PE			769							
10	Widening Deschutes to Quincult	lanes, curb, gutter, sidewalk, storm drainage, illumination,	RW				735			9.195			



		eastbound	CN					7,691		,	
		Construct westbound right turn lane onto CCB. In	PE					,			
11		addition, proposed work will be in preparation for	RW	200						1,200	
		extending a third lane for north and south-bound traffic on Columbia Center Blvd.	CN		1,000					1,200	
	Kellogg Street/Metaline Avenue	Construct traffic signal	PE			42					
12	Intersection					21				536	
		CN				473					
		Developer-driven project to construct new 3-lane	PE				105				
13		collector road with curb, gutter, sidewalk, storm drainage	RW					277		1,537	
		and illumination	CN						1,155		
	•	Developer driven project to construct new 3-lane collector	PE					294			
14		road with curb, gutter, sidewalk, storm drainage and vay - Colorado illumination						231		3,765	
	Center Farkway - Colorado		CN						3,240		
	Ridgeline Drive Reconstruction	Developer-driven project to construct 3-lane road with	PE			84					
15	Sherman-Southridge	curb, gutter, sidewalks, illumination, intersection control.	RW			53				1,059	
			CN				922				
		Construct 3-lane road with curb, gutter, sidewalks,	PE			79					
16	Ridgeline-Bob Olson	illumination, intersection control.	RW							945	
		CN				866					
		Construct double left turn lanes and single right turn	PE								
17		lanes at all approaches (where not existing). Eliminate split phase timing.	RW	400						3,400	
		split phase timing.									

Мар	ROA	DWAY CAPITAL PROJECTS			Year 2022	2 Costs ir	າ \$ Thous	ands		
ID**	Location	Description	Cost Type 2022 2023			2024	2025 2026 2027		Total	
		Construct eastbound right turn lane	PE			53				
18	Drive Intersection		RW							610
			CN				557			
	US395/10th Avenue Intersection	Construct southbound dual left turn lanes	PE			105				
19			RW							1,113
			CN				1,008			

	US395/Clearwater Avenue	Construct dual eastbound left turn lanes, dual northbound	PE					263					
20	Intersection	left turn lanes, eastbound and westbound right turn lanes.	RW							263			
			CN										
	US395/Hildebrand Intersection	Construct northbound and southbound dual left turn	RW										
21		lanes, channelize eastbound and westbound dual left	PE							315			
		turn lanes, construct eastbound and westbound right turn lanes	CN	315									
	US395/Ridgeline Drive	Construct grade separated intersection at US395 and	PE										
22	Interchange	Ridgeline Drive, and associated vicinity improvements	RW							7,800			
			CN	7,800									
	intel Way/Ridgeline Drive/Bofer Developer-driven project to construct remaining Zintel				105								
23	Canyon	Way to 3-lane urban street. Right-of-way by developer	RW		210					1,470			
		donation.	CN			1,155							
		Pavement infrastructure preservation capital projects, for	PE										
24	Citywide	arterials, collectors and local residential streets	RW							18,000			
			CN	3,000	3,000	3,000	3,000	3,000	3,000				
25	Traffic Signal System	New signal system equipment, software,	PE										
	Upgrades/Retiming	communications, retiming and modificiations	RW							1,020			
	Citywide		CN	170	170	170	170	170	170	′0			
	Southridge & Ridgeline	Expand Roundabout to a two-lanes roundabout	PE			105				1,208			
26	Intersection Roundabout		RW			53							
			CN					1,050					
	Kennewick Avenue Union to	Widening to three lanes	PE			210							
27	Morain					210				2,520			
			CN				2,100						
	Metaline & Edison Traffic Signal	Construct traffic signal	PE					42					
28			RW					21		536			
			CN						473				
	Grandridge/Columbia Center	Reconstruct intersection in preparation for future	PE				105						
20	Blvd Intersection	Intersection Columbia Center Blvd. third lane for both north-bound and south-bound traffic. Also includes improved turning movements off Grandridge Blvd. in addition to improved ADA access.					210			1 265			
29								1,050		- 1,365			
	Quinault/Columbia Center Blvd	Reconstruct intersection in preparation for future	PE					,					



30	and south-bound traffic. Also includes dual left turn lane for Quinault EB traffic and improved ADA access.
Subtotal Roadway Cap	vital Projects

Мар	NON-MC	OTORIZED CAPITAL PROJECTS			Year 2022	2 Costs ir	n \$ Thous	sands		
ID	Location	Description	Cost Type	2022	2023	2024	2025	2026	2027	Total
	Canal Drive Sidewalk	Construct new sidewalk - includes minor widening and	PE			19				
31	US395-Hartford	curb construction	RW							263
			CN				244			
	Cascade Elementary School	Construct approximately 3,700 linear feet of shoulder,	PE				40			
		RFB and pedestrian facilities, on the south side of the street from Lyle Street to Cascade Street. Project	RW					400		000
32		includes a crossing of Highland Drive with a pedestrian activated Rectangular Rapid Flash Beacon (RRFB).	CN						440	880
	East Columbia Park Bicycle	Construct pavement widening for dedicated bicycle lanes,	PE		29					
33	Improvements - Phase 2	including permanent pavement markings and signage	RW							239
	SR240 entrance to 1900' west	from roundabout to the golf course club house	CN			210				
	Hawthorne Elementary School	Construct a new crossing at the intersection of Neel &	PE			17				
	Crossing Improvements John Day-400' north	John Day, construct a median refuge at the existing crossing at mid-block, extend the school zone on Neel	RW							
34		Street to encompass both crosswalks, install RRFB at both crossings.					166			183
	Washington Elementary School	Install rectangular rapid flash beacon and associated	PE		5					
35	Crossing Improvements @21st	signage and channelization.	RW							52
			CN		47					
	Sidewalk	Repair/replace/construct sidewalk in areas of tripping	PE							
36	Renewals/Replacements/ADA	hazards, damaged sidewalk, missing sidewalk,	RW							750
	Citywide	substandard or missing ADA ramps	CN	125	125	125	125	125	125	
	Vancouver St. Pedestrian	Approx. 2,300 LF of paved pathway constructed on the	PE		50					
37	Pathway - 37th Ave. to 45th Ave.	west side of Vancouver to serve as a Safe Route to	RW							550
		School.				500				

2	RW	200						1,200	
Ð	CN		1 000					1,200	
		12 485	1,000 <b>8 485</b>	6 561	13 285	20 429	12 023	73 268	73268
		12,485	•	6,561	13,285	20,429	12,023	73,268	73268



	Subtotal Non-Motorized Capita	I Projects		200	2,884	5,056	12,310	600	640	21,690	21,690
	Subtated New Materiand Conits	On human him a time. District a sub-sharid as a sub-		200	0.004	EOEC	10,500	600		24 000	24 000
		barriers to active transportation travel. This will include a bridge over SR240, a crossing or bridge over the	CN				40 500			10,000	
43	Transportation Network	and on-street active transportation features to overcome	RW		,	3,000				16,000	
	Island View to Vista Field Active	Construct separate dedicated active transportation links	PE		2,500						
		accomodations for storm.	CN			450					
42		side of 6th Ave. adjacent to park. Will also include	RW							480	
	W. 6th Ave. Sidewalk -	Construct approximately 630 LF of sidewalk on the south	PE			30	. 0				
			CN	75	75	75	75	75	75		
	Beacons Citywide	locations as identified in the Local Road Safety Plan.	RW							450	
	Rectangular Rapid Flash	Installation of new crosswalk beacons at various	PE			100					
40			RW CN			100				111	
	Sidewalk from Yolo to Bob Olson	Applox. OUD LF OF SIDEWalk.	PE		11					111	
	Sidowalk from Vala to Bab Olaan	Approx 200 LE of cidowalk				420					
39		runus.	RW							462	
		Approx. 3,700 LF of 10 foot wide trail on KID ROW. Old channel has been piped. Presumes use of CDBG Funds.	PE		42						
			CN				1,160				
38	Highland Feeder	channel is slated to be enclosed .	RW							1,270	
		Approx. 11,200 LF of 10 foot wide trail on KID ROW. Old	PE			110					

# Added Projects for 2022-2027 TIP

υ



			CITY OF KENNEWICK	(TID) 2024	TO 2026								
Project	Мар	SIX-YEAR TRANSPORTATION IMPROVEMENT PLAN P ROADWAY CAPITAL PROJECTS			Year 2021 Costs in \$ Thousands								
ID	ID**	Location	Description	Cost Type	2021	2022	2023	2024	2025	2026	Total		
		10th Avenue Reconstruction	Reconstruct to 3-lane road with curb, gutter, sidewalk, storm drainage and illumination.	PE				336					
	1	Clearwater-Steptoe	Widen Clearwater for left turn storage. Roundabout or Traffic Signal @ Clearwater &	RW							4,032		
			10th Avenue.	CN					3,696		,		
		10th Avenue/Morain Street Intersection	Construct traffic signal	PE				53	-,				
	2			RW							610		
				CN					557				
		27th Avenue/Southridge Intersection	Construct northbound right turn slip lane at roundabout	PE			42						
	3			RW			63				525		
				CN				420					
		45th Avenue Widening	Reconstruct 2/3 lane road with curb, gutter, sidewalks, storm drainage, illumination,	PE					189				
	4	Ely-Olympia	replace AC water lines.	RW					74		2,342		
				CN						2,079			
		Canal Drive/Edison Street Intersection	Construct second eastbound left turn lane (widen both east and west legs).	PE				145					
	5		Reconstruct accesses, sidewalk, frontage improvements, signal modification.	RW				158			1,497		
				CN					1,194				
	6	Traffic Signal @ Arrowhead and Steptoe	Traffic Signal Construction	PE			42						
				RW			21				536		
				CN				473					
			Center Parkway/Deschutes Avenue Roundabout	Construct small diameter roundabout	PE			95					
	7			RW			42				1,082		
				CN				945					
	(	Clearwater Avenue/Kellogg Street Intersection	Construct second southbound left turn lane. Signal modifications.	PE			98						
	8			RW			112				1,187		
				CN				977					
		Colorado Street Construction	Construct new 3-lane collector road with curb, gutter, sidewalk, storm drainage and	PE					173				
	9	Ridgeline-Bob Olson Parkway illumination	RW					457		2,536			
				CN						1,906			
		Columbia Center Boulevard Widening	utes to Quinault drainage, illumination, signal modifications. At Quinnault: construct 2nd eastbound	PE			769						
	10	Deschutes to Quinault		RW				735			9,195		
				CN					7,691				
		Deschutes/Columbia Center Blvd Intersection	es/Columbia Center Blvd Intersection Construct westbound right turn lane onto CCB. In addition, proposed work will be in	PE									
	11		preparation for extending a third lane for north and south-bound traffic on Columbia	RW	200						1,200		
			Center Blvd.	CN		1,000							
		Kellogg Street/Metaline Avenue Intersection	gg Street/Metaline Avenue Intersection Construct traffic signal	PE			42						
	12			RW			21				536		
				CN				473					
		3 Bob Olson Parkway-Ridgeline illumination		PE				105					
	13			RW					277		1,537		
				CN						1,155			
		Ridgeline Drive Extension Phase 3	Construct new 3-lane collector road with curb, gutter, sidewalk, storm drainage and	PE					294				
	14	Center Parkway-Sherman	illumination	RW					231		3,765		
			CN						3,240				
		Ridgeline Drive Reconstruction	Construct 3-lane road with curb, gutter, sidewalks, illumination, intersection control.	PE			84						
	15	Sherman-Southridge		RW			53				1,059		
				CN				922					
		Sherman Street Reconstruction	Construct 3-lane road with curb, gutter, sidewalks, illumination, intersection control.	PE			79						
	16	Ridgeline-Bob Olson		RW							945		
				CN				866					
		Steptoe Street/Gage Boulevard Intersection	Construct double left turn lanes and single right turn lanes at all approaches (where not								<b>-</b>		
	17	existing). Eliminate split phase timing.	RW	400						3,400			
	I			CN		3,000							

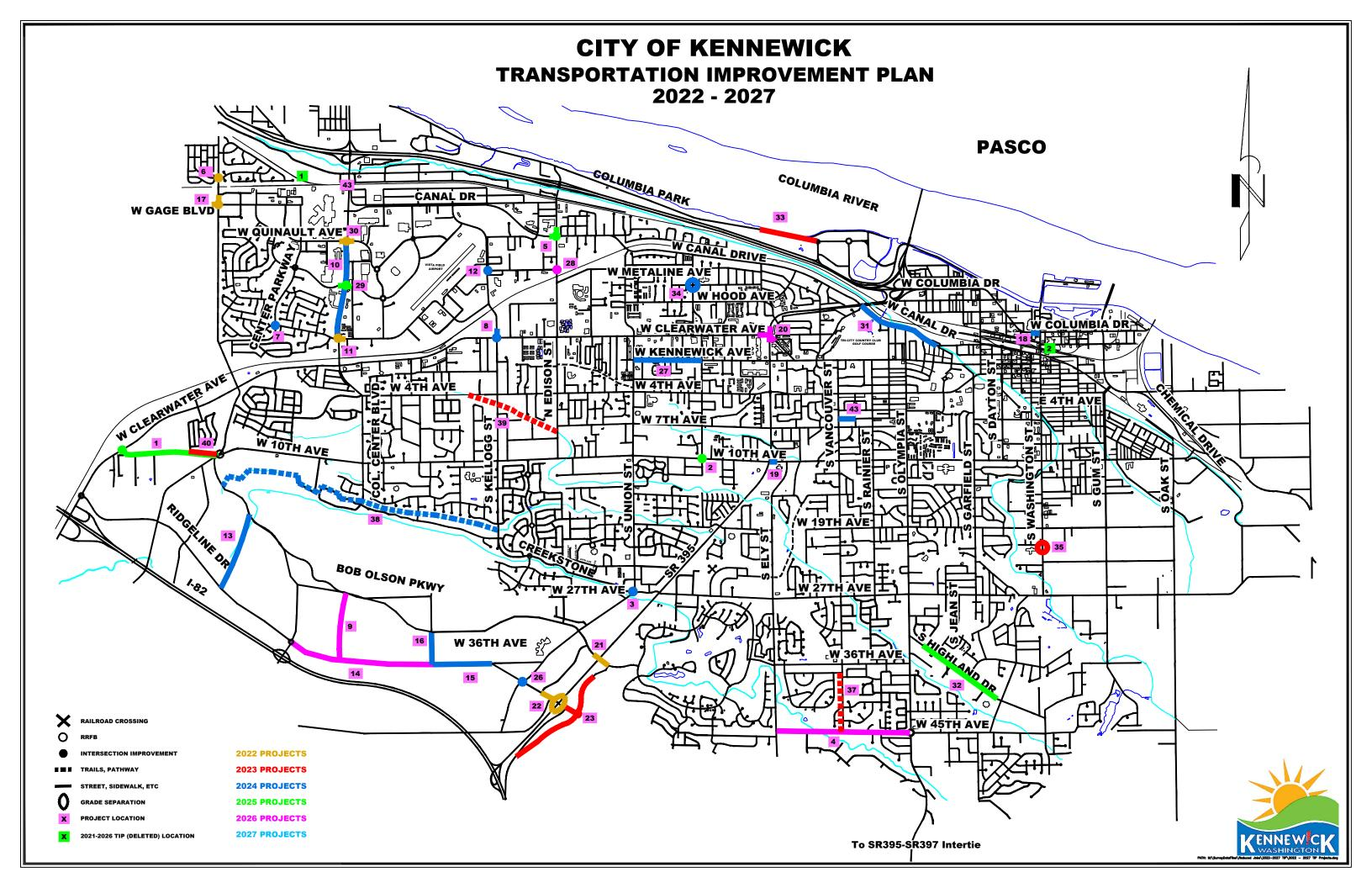
			CITY OF KENNEWICK										
_			SIX-YEAR TRANSPORTATION IMPROVEMENT PLAN										
Project	Мар ир**				Year 2021 Costs in \$ Thousands								
ID	ID**	Location	Description	Cost Type	2021	2022	2023	2024	2025	2026	Total		
		Washington Street - Complete Streets	Connect wine village area with downtown, including sidewalks, benches, landscaping,	PE	37								
	18	1st Avenue -Columbia Dr	railroad crossings, street lighting, and road widening/diet options	RW	37						900		
				CN	413	413							
		Washington Street/Columbia Drive Intersection	Construct eastbound right turn lane	PE			53						
	19			RW							610		
				CN				557					
		US395/10th Avenue Intersection	Construct southbound dual left turn lanes	PE			105						
	20			RW				4 000			1,113		
				CN				1,008					
		US395/Clearwater Avenue Intersection	Construct dual eastbound left turn lanes, dual northbound left turn lanes, eastbound and						263				
	21		westbound right turn lanes.	RW							263		
				CN									
		US395/Hildebrand Intersection 22	Construct northbound and southbound dual left turn lanes, channelize eastbound and	RW									
	22		westbound dual left turn lanes, construct eastbound and westbound right turn lanes	PE							315		
				CN		315							
		US395/Ridgeline Drive Interchange	Ridgeline Drive Interchange         Construct grade separated intersection at US395 and Ridgeline Drive, and associated           vicinity improvements         Vicinity improvements	PE									
	23			RW							15,600		
				CN	7,800	7,800							
		Zintel Way/Ridgeline Drive/Bofer Canyon	/ay/Ridgeline Drive/Bofer CanyonConstruct remaining Zintel Way to 3-lane urban street and realign Bofer Canyon per US395/RIdgeline interchange project. Right-of-way by developer donation.	PE		105							
	24	4		RW		210					1,470		
				CN			1,155						
		Pavement Preservation (Capital)	de residential streets	PE									
	25	Citywide		RW							18,000		
				CN	3,000	3,000	3,000	3,000	3,000	3,000			
		Traffic Signal System Upgrades/Retiming	ignal System Upgrades/Retiming New signal system equipment, software, communications, retiming and modificiations	PE									
	26	Citywide	RW							1,020			
				CN	170	170	170	170	170	170			
		Southridge & Ridgeline Intersection Roundabout	outhridge & Ridgeline Intersection Roundabout Expand Roundabout to a two-lanes roundabout	PE			105						
	27			RW			53				1,208		
				CN					1,050				
		Kennewick Avenue Union to Morain	Widening to three lanes	PE			210						
	28			RW			210				2,520		
				CN				2,100					
		Metaline & Edison Traffic Signal	Construct traffic signal	PE					42				
	29	U U U U U U U U U U U U U U U U U U U	Ŭ Ŭ	RW					21		536		
			CN						473				
		Grandridge/Columbia Center Blvd Intersection Intersection improvements	Intersection improvements	PE				105					
	30		intersection improvements	RW				210			1,365		
				CN					1,050				
		Quinault/Columbia Center Blvd Intersection	Intersection improvements	PE					,				
	31			RW	200						1,200		
				CN	200	1,000					-,		
		Subtotal Roadway Capital Projects			12,257	17,013	6,624	13,758	20,429	12,023	82,104		

			CITY OF KENNEWICK								
			SIX-YEAR TRANSPORTATION IMPROVEMENT PLAN								
ID	ID	Location	Description	Cost Type	2021	2022	2023	2024	2025	2026	Total
-		Canal Drive Sidewalks	Construct new sidwalk - includes minor widening and curb construction	PE			19				
B-4	32	US395-Hartford		RW							263
				CN				244			
		Cascade Elementary School Sidewalk	Construct approximately 3,700 linear feet of shoulder, RFB and pedestrian facilities, on	PE			40				
B-5	33	Highland Drive Walkway	the south side of the street from Lyle Street to Cascade Street. Project includes a	RW				400	140		880
			crossing of Highland Drive with a pedestrian activated Rectangular Rapid Flash Beacon						440		
<b>D</b> 4	24	East Columbia Park Bicycle Improvements - Phase 2	Construct pavement widening for dedicated bicycle lanes, including permanent	PE		29					000
B-1	34	SR240 entrance to 1900' west South Side	pavement markings and signage from rounabout to the golf course club house	RW			010				239
		Llouthanna Elementary Cabaal Organization Internet	Construct a new grassing at the interpretion of black 9, John Day, construct a median	CN			210				
<b>D</b> 0			Construct a new crossing at the intersection of Neel & John Day, construct a median	PE			17				400
B-2	35	John Day-400' north	refuge at the existing crossing at mid-block, extend the school zone on Neel Street to	RW				4.00			183
		Weshington Flowenters Osheel Organian	encompass both crosswalks, install RRFB at both crossings.	CN				166			
		Washington Elementary School Crossing Improvements @21st	its @21st	PE		5					50
B-6	30			RW			47				52
				CN			47				
		<ul><li>Sidewalk Renewals/Replacements/ADA</li><li>Citywide</li></ul>		PE							750
	37			RW	105	105	405	405	405	105	750
		Venerative Ot Dedestries Dethuses 27th Aug to 45th	A property $2,200$ L $\Gamma$ of provide otherway constructed on the weet side of $V$ are supported on the	CN	125	125	125	125	125	125	
	20	Vancouver St. Pedestrian Pathway - 37th Ave. to 45th	ay - 37th Ave. to 45th Approx. 2,300 LF of paved pathway constructed on the west side of Vancouver to serve as a Safe Route to School.		50						550
	38	Ave.		RW		500					550
		KID DOW Kallerer & 07th to Linkland Feeder	Annex 44,000 LE of 40 foot wide trail on KID DOW. Old showned is plated to be	CN		500	440				
		KID ROW Kellogg & 27th to Highland Feeder	OW Kellogg & 27th to Highland Feeder Approx. 11,200 LF of 10 foot wide trail on KID ROW. Old channel is slated to be enclosed.	PE			110				4 070
	39			RW				1 100			1,270
		KID DOWLAR to Editors	Annual 2 700 LE of 40 foot wide troil on KID DOW. Old sharped has been sized	CN	40			1,160			
		KID ROW 4th to Edison	D ROW 4th to Edison Approx. 3,700 LF of 10 foot wide trail on KID ROW. Old channel has been piped.	PE	42						400
	40			RW		400					462
		Cidewalk from Vale to Data Olean		CN		420					
		Sidewalk from Yolo to Bob Olson	Approx. 800 LF of sidewalk.	PE		11					
	41			RW			100				111
		Stantas Plud to Columbia Contas Plud. Pothusus	Construct pathway along abandoned roll line	CN			100				
		Steptoe Blvd. to Columbia Center Blvd. Pathway	Construct pathway along abandoned rail line.	PE			63	040			002
	42			RW				210	620		903
		Destangular Danid Flack Dessars Citywide	Installation of new areasy ally because at various leasting as identified in the Least	CN					630		
		Rectangular Rapid Flash Beacons Citywide	Installation of new crosswalk beacons at various locations as identified in the Local	PE							450
	43		Road Safety Plan.	RW	75	70	75	75	75	75	450
				CN	75	75	75	75	75	/5	
		W. 6th Ave. Sidewalk - Vancouver to Tacoma	Construct approximately 630 LF of sidewalk on the south side of 6th Ave. adjacent to	PE			30				400
	44		park. Will also include accomodations for storm.	RW			450				480
		Subtotal Non-Motorized Capital Projects		CN	292	1,165	450 <b>1,286</b>	2,380	1,270	200	6,593
		Subiolal Non-motorized Capital Projects			292	1,100	1,200	2,300	1,270	200	0,093
		TOTAL CAPITAL PROJECT COSTS			12,549	18,178	7,910	16,138	21,699	12,223	88,697

# Added Projects for 2021-2026 TIP

			CITY OF KENNEWICK SIX-YEAR TRANSPORTATION IMPROVEMENT PLAN	(TIP) - 2020 <sup>-</sup>	TO 2025								
Project	Мар				Year 2018 Costs in \$ Thousands								
	ID**	Location	Description	Cost Type	2020	2021	2022	2023	2024	2025	Total		
		10th Avenue Reconstruction	Reconstruct to 3-lane road with curb, gutter, sidewalk, storm drainage and illumination.	PE				320					
	1	Clearwater-Steptoe	Widen Clearwater for left turn storage. Roundabout or Traffic Signal @ Clearwater &	RW				020			3,840		
	-		10th Avenue.	CN					3,520		-,		
		10th Avenue/Morain Street intersection	Construct traffic signal	PE				50					
	2			RW							580		
	_			CN					530				
		27th Avenue/Southridge intersection	Construct northbound right turn slip lane at roundabout	PE			40						
	3		eonoride normbound right turn onp fand at roundabout	RW			60				500		
	Ŭ			CN			00	400			000		
		45th Avenue Widening	Reconstruct 2/3 lane road with curb, gutter, sidewalks, storm drainage, illumination,	PE				100	180				
	4	Ely-Olympia	replace AC water lines.	RW					70		2,230		
	4	Ету-Отуппріа	replace AC water lines.						/0	1,980	2,230		
		Canal Drive/Edison Street Intersection	Construct accord coethoursd left turn long (widen both cost and west long)	CN PE				400		1,900			
		Canal Drive/Edison Street Intersection	Construct second eastbound left turn lane (widen both east and west legs).					138	<del>_</del>		4 405		
	5		Reconstruct accesses, sidewalk, frontage improvements, signal modification.	RW				150	4 4 0 7		1,425		
				CN					1,137				
		Cascade Street Extension	Construct new 3-lane collector road with curb, gutter, sidewalk, storm drainage, canal	PE						205			
	6	45th Avenue-Highland Drive	crossing, and illumination.	RW							205		
				CN									
		Center Parkway/Deschutes Avenue Roundabout	Construct small diameter roundabout	PE			90						
	7			RW			40				1,030		
				CN				900					
		Clearwater Avenue/Kellogg Street Intersection	Construct second southbound left turn lane. Signal modifications.	PE		93							
	8			RW		107					1,130		
				CN			930						
		Colorado Street Construction	Construct new 3-lane collector road with curb, gutter, sidewalk, storm drainage and	PE					165	T			
	9	Ridgeline-Bob Olson Parkway	illumination	RW					435		2,415		
	-			CN						1,815	_,		
		Columbia Center Boulevard Widening	Construct new 3rd northbound and southbound thru lanes, curb, gutter, sidewalk, storm				732			1,010			
	10	Deschutes to Quinault	drainage, illumination, signal modifications. At Quinnault: construct 2nd eastbound	RW			102	700			8,757		
	10		dramage, marmhation, signar modifications. At gainhadit, construct zha eastbound	CN				700	7,325		0,757		
		Deschutes/Columbia Contex Dud intersection	Construct weathound right turn long		100				7,325				
		Deschutes/Columbia Center Blvd intersection	Construct westbound right turn lane	PE	100						4 200		
	11			RW	200	4 000			+		1,300		
				CN		1,000							
		Kellogg Street/Metaline Avenue intersection	Construct traffic signal	PE		40							
	12	2		RW		20					510		
				CN			450						
		Montana Street Extension	Construct new 3-lane collector road with curb, gutter, sidewalk, storm drainage and	PE				100					
	13	Bob Olson Parkway-Ridgeline	on Parkway-Ridgeline illumination	RW					264		1,464		
				CN						1,100			
		Ridgeline Drive Extension Phase 3	Construct new 3-lane collector road with curb, gutter, sidewalk, storm drainage and	PE					280				
	14	Center Parkway-Sherman	illumination	RW					220		3,586		
				CN						3,086			
		Ridgeline Drive Reconstruction	Construct 3-lane road with curb, gutter, sidewalks, illumination, intersection control.	PE		80							
	15	Sherman-Southridge		RW		50					1,008		
				CN			878						
		Sherman Street Reconstruction	construct 3-lane road with curb, gutter, sidewalks, illumination, intersection control.	PE			75						
	16			RW							900		
				CN				825					
			Construct double left turn lanes and single right turn lanes at all approaches (where not		230			525					
	17		existing). Eliminate split phase timing.	RW	200						2,310		
			existing). Einninate spit phase tining.	CN		2,080			+		_,010		
		Washington Street - Complete Streets	te Streets Connect wine village area with downtown, including sidewalks, benches, landscaping,	PE	50	2,000							
	18	1st Avenue -Columbia Dr	railroad crossings, street lighting, and road widening/diet options	RW	50						600		
	10		railroad crossings, street lighting, and road widening/diet options		50	E00					000		
			Construct another we design to the second se	CN		500							
		Washington Street/Columbia Drive intersection	Construct eastbound right turn lane	PE	50						Foo		
	19			RW							580		
				CN		530							
		US395/10th Avenue intersection	Construct southbound dual left turn lanes	PE			100						
	20			RW							1,060		
				CN				960					
		US395/Clearwater Avenue intersection	Construct dual eastbound left turn lanes, dual northbound left turn lanes, eastbound	PE					250				
	21		and westbound right turn lanes.	RW							250		
				CN									
		US395/Hildebrand intersection	Construct northbound and southbound dual left turn lanes, channelize eastbound and	RW									
	22		westbound dual left turn lanes, construct eastbound and westbound right turn lanes	PE							300		
	22			CN		300							
		205/Didgeline Drive Interchenge			1 200								
		US395/Ridgeline Drive Interchange	Construct grade separated intersection at US395 and Ridgeline Drive and associated		1 5000			•		_			
	23	US395/Ridgeline Drive Interchange	Construct grade separated intersection at US395 and Ridgeline Drive, and associated vicinity improvements	PE RW	1,300						18 000		
	23	US395/Ridgeline Drive Interchange	Construct grade separated intersection at US395 and Ridgeline Drive, and associated vicinity improvements	RW	3,700	13 000					18,000		
		US395/Ridgeline Drive Interchange Zintel Way/Ridgeline Drive/Bofer Canyon				13,000 100					18,000		

	Map ID** 25	Location Pavement Preservation (Capital)	Description           Pavement infrastructure preservation capital projects, for arterials, collectors and local	Cost Type CN	2020	2021	<b>2022</b> 1,100	i <mark>n \$ Thousands</mark> 2023	2024	2025	Total
			Payament infractructure procenuation capital projects, for arterials, collectors and local				1,100				
			Payament infractructure preservation capital projects, for arterials, collectors and local								
			ravement initiastructure preservation capital projects, for alterials, conectors and local	PE							
		Citywide	residential streets	RW							18,000
				CN	3,000	3,000	3,000	3,000	3,000	3,000	
		Traffic Signal System Upgrades/Retiming	New signal system equipment, software, communications, retiming and modificiations	PE							
	26	Citywide		RW							1,020
				CN	170	170	170	170	170	170	
		Southridge & Ridgeline Intersection Roundabout	Expand Roundabout to a two-lanes roundabout	PE	100						
	27			RW	50						1,150
				CN			1,000				
		Kennwwick Avenue Union to Morain	Widening to three lanes	PE			200				
	28			RW			200				2,400
				CN				2,000			
		Mataline & Edison Traffic Signal	Construct Traffic Signal	PE					40		
	29			RW					20		510
				CN						450	
		Grandridge/Columbia Center Blvd intersection	Intersection Improvements	PE		100					
	30			RW		200					1,300
				CN			1,000				
		Quinault/Columbia Center Blvd intersection	Intersection Improvements	PE			100				
	31			RW			200				1,300
				CN				1,000			
		<b>T</b> (" <b>O</b> ' <b>I O O I O O I O O I O O O O O O O O O O</b>		PE		40					
	32	Traffic Signal @ Arrowhead and Steptoe	Traffic Signal Construction	RW		20					510
		Outstatel Decision Occited Decision		CN		01.000	450		47 000	11.000	
		Subtotal Roadway Capital Projects		<b></b>	9,000	21,630	10,815	10,713	17,606	11,806	81,570
				ļ]							
					<u> </u>	X	0010 0				
	Мар		-MOTORIZED CAPITAL PROJECTS					in \$ Thousands		0005	Tatal
ID	ID	Location	Description	Cost Type	2020	2021	2022	2023	2024	2025	Total
<b>D</b> (		Canal Drive Sidewalks	Construct new sidwalk - includes minor widening and curb construction	PE	<b> </b>		18				050
B-4	33	US395-Hartford		RW	<b> </b>						250
				CN				232			
D.C.	24		Construct approximately 3,700 linear feet of shoulder, RFB and pedestrian facilities, on		40						500
B-5	34		the south side of the street from Lyle Street to Cascade Street. Project includes a crossing of Highland Drive with a pedestrian activated Rectangular Rapid Flash	RW	+	200	250				590
				CN	<b>├</b> ────		350				
B-1	35	East Columbia Park Bicycle Improvements - Phase 2	2 Construct pavement widening for dedicated bicycle lanes, including permanent pavement markings and signage from rounabout to the golf course club house	PE	<b>├</b> ──── <b>├</b>	28					000
B-1	35	SR240 entrance to 1900' west South Side	pavement markings and signage from rounabout to the goli course club house	RW	<b> </b>	<del></del>	200				228
		Llouthorne, Elementary School Creasing Improvements	Construct a new experience the interpretion of Neel 9, John Dov, construct a median	CN	10		200				
B-2	36		ne Elementary School Crossing Improvements Construct a new crossing at the intersection of Neel & John Day, construct a median	PE RW	16						174
D-2	30	•	refuge at the existing crossing at mid-block, extend the school zone on Neel Street to			159					174
		Washington Elementary School Crossing	encompass both crosswalks, install RRFB at both crossings.	CN PE		158					
B-6				RW	<u>├</u> ─────	<u>5</u>					50
0-0	51				<u>├</u> ─────		45				50
		Sidewalk Renewals/Replacements/ADA	Repair/replace/construct sidewalk in areas of tripping hazards, damaged sidewalk,	PE			40				
	38		missing sidewalk, substandard or missing ADA ramps	RW							750
			Theory ordenand, outstander of thissing ADA tamps	CN	125	125	125	125	125	125	750
		KID ROW Edison to Union Trail	Approx. 3,200 LF of 10 foot wide trail on KID ROW. Old channel has been tubed.	PE	30	120	120	120	120	120	
	39			RW							330
				CN		300					
		KID ROW Kellogg & 27th to Highland Feeder	Approx. 11,200 LF of 10 foot wide trail on KID ROW. Old channel is slatted to be	PE			10				
	40		enclosed.	RW			10				120
				CN				110			
		KID ROW 4th to Edison	Approx. 3,700 LF of 10 foot wide trail on KID ROW. Old channel has been tubed.	PE	40						
	41			RW							440
				CN		400					
		Sidewalk from YOLO to Bob Olson	Approx. 800 LF of sidewalk.	PE		10					
	42			RW							105
				CN			95				
		Steptoe Blvd. to Columbia Center Blvd. Pathway	Construct pathway along abandoned rail line.	PE			60				
	43			RW		<del> </del>		200			860
				CN	<u>├</u> ────┼			200	600		
		Subtotal Non-Motorized Capital Projects			251	1,226	903	667	725	125	3.897
		Subtotal Non-Motorized Capital Projects			251	1,226	903	667	725	125	3,897



#### CITY OF KENNEWICK RESOLUTION NO. 21-08

# A RESOLUTION ADOPTING THE SIX-YEAR TRANSPORTATION IMPROVEMENT PROGRAM AS REQUIRED BY RCW 35.77.010

# IT IS HEREBY RESOLVED BY THE CITY COUNCIL OF THE CITY OF KENNEWICK, WASHINGTON, AS FOLLOWS:

<u>Section 1</u>. The City Council, subsequent to a public hearing on June 15, 2021, approved the Six-Year Transportation Improvement Program of the City of Kennewick for the ensuing year. Said Six-Year Transportation Improvement Program is attached hereto as Exhibit "A", incorporated herein by this reference, and is hereby adopted by the City Council for the City of Kennewick.

<u>Section 2</u>. That annually hereafter the program shall be reviewed to determine current needs and to revise and extend the program for an additional one year subject to public hearings thereon.

<u>Section 3</u>. That a copy of the adopting resolution shall be filed with the Department of Transportation by July  $31^{st}$  of each year.

PASSED BY THE CITY COUNCIL OF THE CITY OF KENNEWICK, WASHINGTON, this 15<sup>th</sup> day of June, 2021, and signed in authentication of its passage this 15<sup>th</sup> day of June, 2021.

Attest:

DON BRITAIN, Mayor

TERRI WRIGHT, City Clerk

RESOLUTION NO. 21-08 filed and recorded in the office of the City Clerk of the City of Kennewick, Washington, this 16<sup>th</sup> day of June 2021.

Approved as to Form:

LISA BEATON, City Attorney

TERRI WRIGHT, City Clerk

Six-Year Transportation Improvement Plan Public Hearing

## 2022-2027

Kennewick City Council Presentation June 15, 2021 Sorin Juster, P.E., P.T.O.E. Transportation Manager

## **State Requirement**

**RCW 35.77.010** requires each city to adopt an annual revised six-year Transportation Improvement Plan (TIP) before July 1<sup>st</sup>

The TIP must address motorized transportation needs, as well as non-motorized needs (pedestrians, bicyclists, transit)

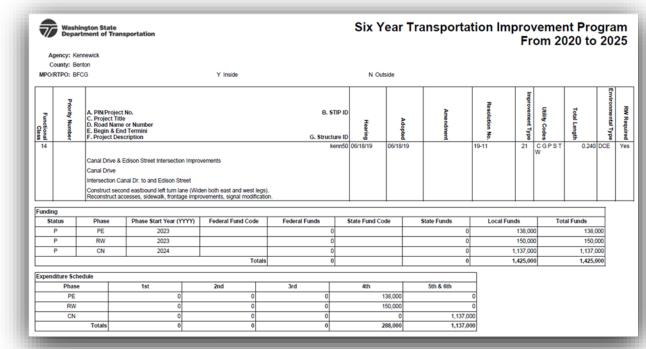
Our TIP is based on our 20-year Transportation System Plan adopted June 5, 2018

## **Projects**

#### **Projects in the TIP include:**

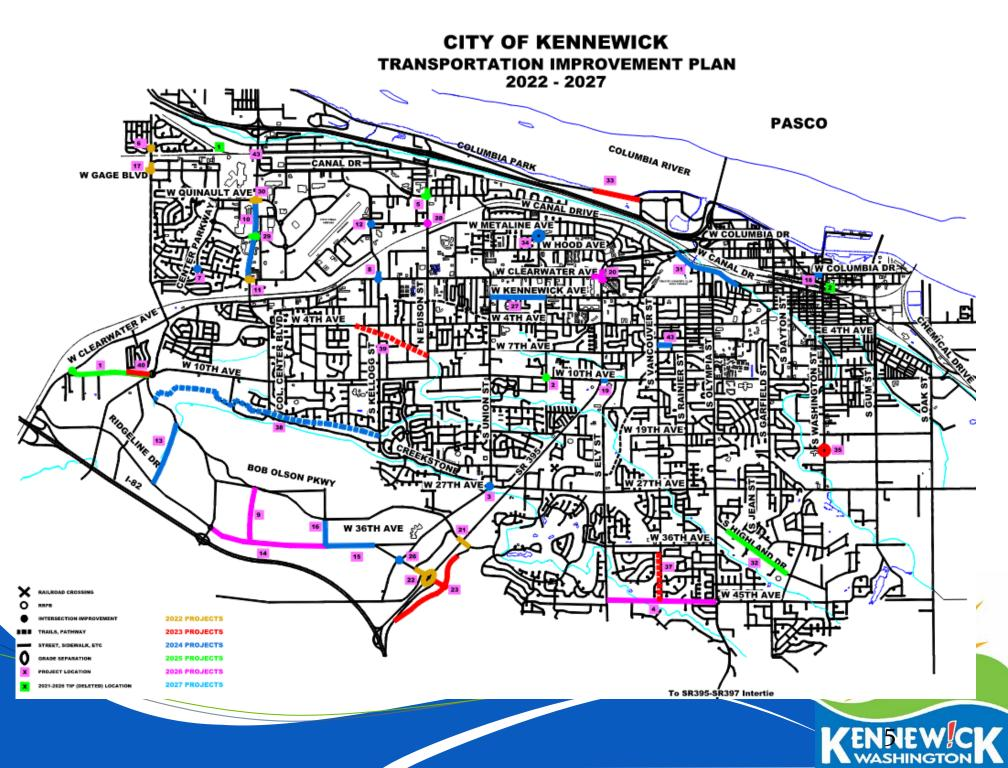
- Intersections
- Road reconstruction and widening
- New road extensions
- New sidewalks, bike lanes, pedestrian crosswalks/signals
- Annual pavement preservation, sidewalk repairs, and traffic signal upgrades/retiming
- Safety Projects Such as RRFBs

## Format



- All projects include brief descriptions of work, project limits, and whether it's either planned (P) or funded (F).
- Projects are shown with all phases (preliminary engineering (PE), right of way (RW), and construction (CN)) with approximate expenditure schedules.





Мар	ROA	DWAY CAPITAL PROJECTS			Year 202	2 Costs in	n \$ Thous	ands		
ID**	Location	Description	Cost Type	2022	2023	2024	2025	2026	2027	Total
	10th Avenue Reconstruction	Developer-driven project to reconstruct to 3-lane road	PE				336			
1	Clearwater-Steptoe	with curb, gutter, sidewalk, storm drainage and	RW							4,032
-		illumination. Widen Clearwater for left turn storage. Roundabout or Traffic Signal @ Clearwater & 10th	CN					3,696		-,
	10th Avenue/Morain Street	Construct traffic signal	PE				53			
2	Intersection		RW							610
			CN					557		
	27th Avenue/Southridge	Construct northbound right turn slip lane at roundabout	PE			42				
3	Intersection		RW			63				525
			CN				420			
	45th Avenue Widening Ely-OlympiaReconstruct 2/3 lane road with curb, gutter, sidewalks, storm drainage, illumination, replace AC water lines.	Reconstruct 2/3 lane road with curb, gutter, sidewalks,	PE					189		
4		RW					74		2,342	
			CN						2,079	
	Canal Drive/Edison Street	Construct second eastbound left turn lane (widen both	PE				145			
5	Intersection	east and west legs). Reconstruct accesses, sidewalk, frontage improvements, signal modification.	RW				158			1,497
			CN					1,194		-
		Traffic Signal Construction	PE							
6	Steptoe		RW							400
			CN	400						
	Center Parkway/Deschutes	Construct small diameter roundabout	PE			95				
7	Avenue Roundabout		RW			42				1,082
			CN				945			



	Clearwater Avenue/Kellogg	Construct second southbound left turn lane. Signal	PE			98				
8	Street Intersection	modifications.	RW			112				1,187
			CN				977			
	Colorado Street Construction	Developer-driven project to construct new 3-lane	PE					173		
9	Ridgeline-Bob Olson Parkway	collector road with curb, gutter, sidewalk, storm drainage and illumination	RW					457		2,536
		and liumination	CN						1,906	
	Columbia Center Boulevard	Construct new 3rd northbound and southbound thru	PE			769				
10	Widening Deschutes to Quinault	lanes, curb, gutter, sidewalk, storm drainage, illumination, signal modifications. At Quinnault: construct	RW				735			9,195
	Deschutes to Quinaut	2nd eastbound	CN					7,691		
		Construct westbound right turn lane onto CCB. In	PE							
11	Intersection	addition, proposed work will be in preparation for	RW	200						1,200
		Rending a third lane for north and south-bound traffic	CN		1,000					1,200
	00	Construct traffic signal	PE			42				
12	Intersection		RW			21				536
			CN				473			
	Montana Street Extension	Developer-driven project to construct new 3-lane	PE				105			
13	Bob Olson Parkway-Ridgeline	collector road with curb, gutter, sidewalk, storm drainage and illumination	RW					277		1,537
			CN						1,155	
	Ridgeline Drive Extension Phase	Developer driven project to construct new 3-lane	PE					294		
14	3 Center Parkway - Colorado	collector road with curb, gutter, sidewalk, storm drainage and illumination	RW					231		3,765
	Center Farkway - Colorado	Center Parkway - Colorado and illumination	CN						3,240	



	Ridgeline Drive Reconstruction	Developer-driven project to construct 3-lane road with	PE			84			
15	Sherman-Southridge	curb, gutter, sidewalks, illumination, intersection control.	RW			53			1,059
			CN				922		
	Sherman Street Reconstruction	Construct 3-lane road with curb, gutter, sidewalks,	PE			79			
16	Ridgeline-Bob Olson	illumination, intersection control.	RW						945
			CN				866		
		Construct double left turn lanes and single right turn	PE						
17	Intersection	lanes at all approaches (where not existing). Eliminate	RW	400					3,400
		split phase timing.	CN		3,000				

Мар	ROA	DWAY CAPITAL PROJECTS			Year 202	2 Costs in	1 \$ Thous	ands		
ID**	Location	Description	Cost Type	2022	2023	2024	2025	2026	2027	Total
	9	Construct eastbound right turn lane	PE			53				
18	Drive Intersection		RW							610
			CN				557			
	US395/10th Avenue Intersection	Construct southbound dual left turn lanes	PE			105				
19			RW							1,113
			CN				1,008			
	the state of the s	Construct dual eastbound left turn lanes, dual	PE					263		
20		northbound left turn lanes, eastbound and westbound	RW							263
		right turn lanes.	CN							
		Construct northbound and southbound dual left turn	RW							
21		lanes, channelize eastbound and westbound dual left	PE							315
		turn lanes, construct eastbound and westbound right turn lanes	CN	315						



	US395/Ridgeline Drive	Construct grade separated intersection at US395 and	PE							
22	Interchange	Ridgeline Drive, and associated vicinity improvements	RW							7,800
			CN	7,800						
		Developer-driven project to construct remaining Zintel	PE		105					
23	Canyon	Way to 3-lane urban street. Right-of-way by developer donation.	RW		210					1,470
			CN			1,155				
		Pavement infrastructure preservation capital projects, for	PE							
24	Citywide	arterials, collectors and local residential streets	RW							18,000
			CN	3,000	3,000	3,000	3,000	3,000	3,000	
		New signal system equipment, software,	PE							
25	Upgrades/Retiming Citywide		RW							1,020
	Citywide		CN	170	170	170	170	170	170	
		Expand Roundabout to a two-lanes roundabout	PE			105				
26	Intersection Roundabout		RW			53				1,208
			CN					1,050		
	Kennewick Avenue Union to	Widening to three lanes	PE			210				
27	Morain		RW			210				2,520
			CN				2,100			
	Metaline & Edison Traffic Signal	Construct traffic signal	PE					42	42 21 <b>536</b>	
28			RW					21		
			CN						473	



	•	Reconstruct intersection in preparation for future	PE				105			
	Blvd Intersection	Columbia Center Blvd. third lane for both north-bound	RW				210			
29		and south-bound traffic. Also includes improved turning movements off Grandridge Blvd. in addition to improved ADA access.	CN					1,050		1,365
		Reconstruct intersection in preparation for future	PE							
30	Intersection	Columbia Center Blvd. third lane for both north-bound	RW	200						1.200
30		and south-bound traffic. Also includes dual left turn lane for Quinault EB traffic and improved ADA access.	CN		1,000					1,200
	Subtotal Roadway Capital Proj	ects		12,485	8,485	6,561	13,285	20,429	12,023	73,268



Мар	NON-MC	TORIZED CAPITAL PROJECTS		,	Year 2022	2 Costs in	s Thous	ands		
ID	Location	Description	Cost Type	2022	2023	2024	2025	2026	2027	Total
	Canal Drive Sidewalk	Construct new sidewalk - includes minor widening and	PE			19				
31	US395-Hartford	curb construction	RW							263
			CN				244			
	Cascade Elementary School	Construct approximately 3,700 linear feet of shoulder,	PE				40			
	Sidewalk	RFB and pedestrian facilities, on the south side of the	RW					400		
32	Highland Drive Walkway	street from Lyle Street to Cascade Street. Project includes a crossing of Highland Drive with a pedestrian activated Rectangular Rapid Flash Beacon (RRFB).	CN						440	880
	East Columbia Park Bicycle	Construct pavement widening for dedicated bicycle	PE		29					
33	Improvements - Phase 2	lanes, including permanent pavement markings and	RW							239
	SR240 entrance to 1900' west (South side)	signage from roundabout to the golf course club house	CN			210				
	Hawthome Elementary School	Construct a new crossing at the intersection of Neel &	PE			17				
	Crossing Improvements	John Day-400' north John Day, construct a median refuge at the existing crossing at mid-block, extend the school zone on Neel Street to encompass both crosswalks, install RRFB at both crossings.	RW							
34	John Day-400 north		CN				166			183
	Washington Elementary School	Install rectangular rapid flash beacon and associated	PE		5					
35	Crossing Improvements @21st	signage and channelization.	RW							52
			CN		47					
	Sidewalk	Repair/replace/construct sidewalk in areas of tripping	PE							
36	Renewals/Replacements/ADA	hazards, damaged sidewalk, missing sidewalk,	RW							750
	Citywide substandard or missing ADA ramps	substandard of missing ADA ramps	CN	125	125	125	125	125	125	
	Vancouver St. Pedestrian	Approx. 2,300 LF of paved pathway constructed on the	PE		50					
37	Pathway - 37th Ave. to 45th Ave. west side of Vancouver to serve as a Safe Route to School.	RW							550	
			CN			500				

KENNEW CK

	TOTAL CAPITAL PROJECT COS	TS		12,685	11,369	11,617	25,595	21,029	12,663	94,958	
	Subtotal Non-Motorized Capita	Projects		200	2,884	5,056	12,310	600	640	21,690	
		bridge over SR240, a crossing or bridge over the	CN	0.00	0.00.1		10,500		0.40		
43	Transportation Network	and on-street active transportation features to overcome barriers to active transportation travel. This will include a	RW			3,000				16,000	
		Construct separate dedicated active transportation links	PE		2,500						
		accomodations for storm.	CN			450					
42	Vancouver to Tacoma	side of 6th Ave. adjacent to park. Will also include	RW			30				480	
	W. 6th Ave. Sidewalk -	Construct approximately 630 LF of sidewalk on the south	CN PE	75	75	75	75	75	75		
41	Beacons Citywide		RW							450	
	Rectangular Rapid Flash	Installation of new crosswalk beacons at various	PE								
			CN			100					
40			RW							111	
	Sidewalk from Yolo to Bob Olson	Approx. 800 LF of sidewalk.	PE		11	420					
39		Funds.	RW CN			100				462	
	KID ROW 4th to Edison	Approx. 3,700 LF of 10 foot wide trail on KID ROW. Old channel has been piped. Presumes use of CDBG	PE		42						
			CN				1,160				
38	Highland Feeder	channel is slated to be enclosed .	RW							1,270	
	KID ROW Kellogg & 27th to	Approx. 11,200 LF of 10 foot wide trail on KID ROW. Old	PE			110					

# Added Projects for 2022-2027 TIP



#### Added Projects: Island View to Vista Field Trail System



#### **Removed Projects**

 Washington St. (Complete Streets) – 1<sup>st</sup> Ave. to Columbia Drive



## **Next Major Milestones**

- City Council Workshop Presentation
   May 25
- City Council establish date for Public Hearing June 1
- City Council hold Public Hearing June 15
- Submit to BFCOG approved STIP 21
- BFCOG Area-wide public informational hearing August
- BFCOG board approval and forwarding to WSDOT October



# Questions?





#### City Council Meeting Schedule June 2021

City Council temporarily designated the location for regular, special and study session meetings to a virtual location until termination of the state of emergency or until rescinded. The City broadcasts City Council meetings on the City's website <a href="https://www.go2kennewick.com/CouncilMeetingBroadcasts">https://www.go2kennewick.com/CouncilMeetingBroadcasts</a>.

June 1, 2021 Tuesday, 6:30 p.m.

**REGULAR COUNCIL MEETING** 

June 8, 2021

Tuesday, 6:30 p.m.

WORKSHOP MEETING (the workshop meeting will be done via Zoom and broadcast on the City's website <u>https://www.go2kennewick.com/CouncilMeetingBroadcasts</u>)

- 1. Legislative Update
- 2. KMC Amendments following ESB 5476
- 3. Planning Development Projects Update

June 15, 2021 Tuesday, 6:30 p.m.

**REGULAR COUNCIL MEETING** 

June 22, 2021 Tuesday, 6:30 p.m.

WORKSHOP MEETING (the workshop meeting will be done via Zoom and broadcast on the City's website <u>https://www.go2kennewick.com/CouncilMeetingBroadcasts</u>)

- 1. Mid-Columbia Libraries Update
- 2. American Rescue Plan Act Update
- 3. Current City-Wide Projects Update

June 29, 2021 Tuesday, 6:30 p.m.

NO MEETING SCHEDULED

To assure disabled persons the opportunity to participate in or benefit from City services, please provide twentyfour (24) hour advance notice for additional arrangements to reasonably accommodate special needs.

Please be advised that all Kennewick City Council Meetings are Audio and Video Taped



#### City Council Meeting Schedule July 2021

City Council temporarily designated the location for regular, special and study session meetings to a virtual location until termination of the state of emergency or until rescinded. The City broadcasts City Council meetings on the City's website <a href="https://www.go2kennewick.com/CouncilMeetingBroadcasts">https://www.go2kennewick.com/CouncilMeetingBroadcasts</a>.

July 6, 2021 Tuesday, 6:30 p.m.

REGULAR COUNCIL MEETING

July 13, 2021 Tuesday, 6:30 p.m.

WORKSHOP MEETING (the workshop meeting will be done via Zoom and broadcast on the City's website <u>https://www.go2kennewick.com/CouncilMeetingBroadcasts</u>) 1. Micromobility Update

July 20, 2021 Tuesday, 6:30 p.m. REGULAR COUNCIL MEETING

July 27, 2021 Tuesday, 6:30 p.m. WORKSHOP MEETING (the workshop meeting will be done via Zoom and broadcast on the City's website <u>https://www.go2kennewick.com/CouncilMeetingBroadcasts</u>) 1. Development Related Code Amendments

2. Transportation System Overview

To assure disabled persons the opportunity to participate in or benefit from City services, please provide twentyfour (24) hour advance notice for additional arrangements to reasonably accommodate special needs.

Please be advised that all Kennewick City Council Meetings are Audio and Video Taped