Avalancherisk assessmentbulletin

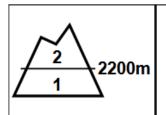
(valid outside marked and open slopes)

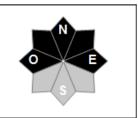
MASSIVE: CHABLAIS

written on Tuesday, December 22, 2020 at 4 p.m.

Risk estimation until Wednesday 23 December 2020 in the evening







Spontaneousdepartures: rare sunsets

Triggers skiers: rare trapping plates at altitude

Risk indices: 5 very strong - 4 strong - 3 marked - 2 limited - 1 weak - In black: the most dangerous slopes

Snowpack stability

Dense snowpack moistened by rain and warmth, fairly well stabilized.

Spontaneous departures: unlikely, rare flows near cliffs or rocks, very locally a steep ledge bleed.

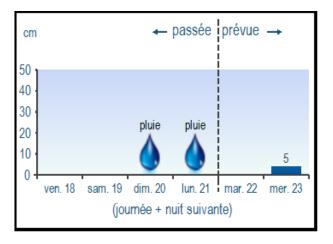
- lower than 2000/2200 m, unlikely, a little heavy snow pushed under the skis.
 higher than 2200/2400 m, there is still locally an old sub-layer without cohesion (powdered sugar type). Possibility of breaking a patch of dense snow, in E, N and NW or even W exposures. Break in blocks, size 2. Rare but tricky. A little more likely from Haut-Giffre to the summits of Hauts-Forts.

Rain snow

ISO 0 ° C

Wind 2000 m

Fresh snow at 1800 m



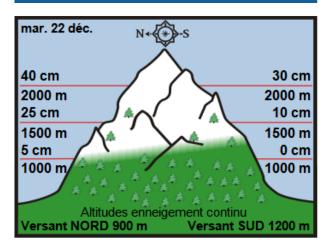


2800 m 2800 m 2800 m 50 km / h 30 km / h 50 km / h

Wind 2500 m 50 km / h 60 km / h 70 km / h

Weather preview

Off-piste snow depth

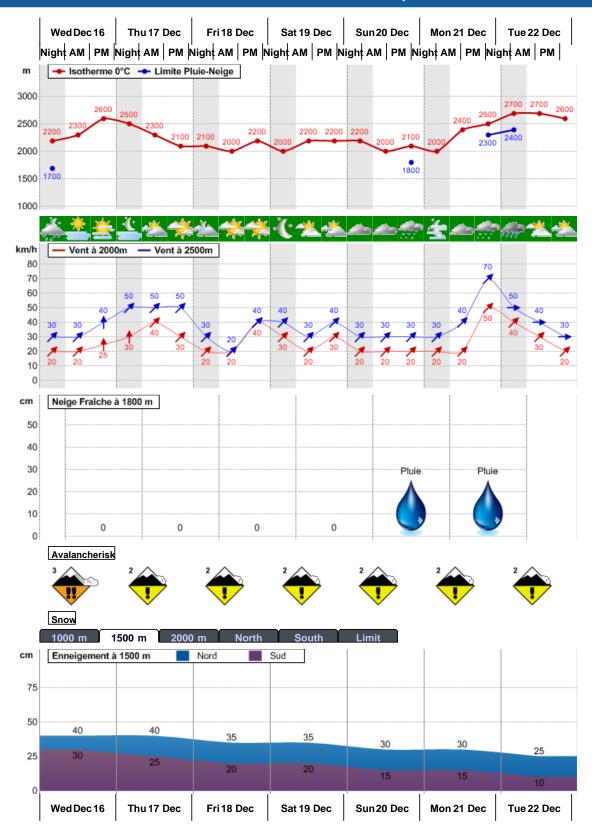


Snow quality

Snow cover in deficit, still packed by the rain. You can put on around 1000/1300 m depending on the exposure, but beware of stones on the descent, especially in adrets (even at high

Quality: dense snow, crust frozen on slopes exposed to SW wind, crusty to heavy wet elsewhere. Colder snow on shaded slopes higher than 2300/2500 m (Haut-Giffre), dense and puffy. Peeled edges.

Nivo-weather conditions of the last 7 days



Written by Météo-France with the contribution of observers from the snow-meteorological network. Partnership: ANMSM (Mayors of Mountain Stations), DSF(Ski Areas of France), ADSP(Directors of Piste and Safety of Winter Sports Stations) and other mountain players.