
Legacy Locator

TEAM SHAHZAD



Team Members

- Muhammad Shahzad
- Wajiha Saleem
- Osama Butt
- Ahmed Raza
- Abdullah Shamas



Agenda

- Problem Statement
- Solution
- Architecture Diagram
- Conclusion




Problem Statement

Navigating historical landmarks is challenging for those unfamiliar with their significance. Automated tools for image recognition and contextual information extraction are lacking, that are hindering users from fully appreciating these sites



Solution

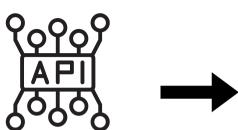
We are introducing a userfriendly web app legacy locator. It offers seamless image recognition and provides instant details on landmark names, locations, attractions, and reviews, democratizing access to comprehensive historical information.



Architecture Diagram



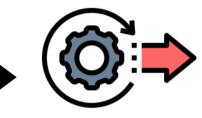
Users upload historical images to the web application



Gemini API do image recognition and analysis



Gemini API processes the images, extracting relevant information



The extracted data is presented to users

Conclusion

- Legacy Locator transforms
 historical tourism by connecting
 users with landmarks through
 advanced technology.
- With further enhancements and widespread adoption, this platform anticipates enriching countless individuals' experiences, fostering exploration and cultural appreciation on a global scale.

