


2017_P1C1 Daily Report



Flight Campaign ID: 2017_P1C1 FBO ID & City: Bismarck Municipal Airfield (KBIS) -Bismarck, ND Domain: 09 Sites Flown: None Days left in Domain: 12 Flight Hours: 0 Hours until maintenance: 112

Date: 2017-06-18 Report Author: Doug Cavender Pilots: Justin Eddington, Jared Kadis Flight Crew: Abe Morrison, Michael Wussow Ground/GPS: Doug Cavender Additional Personnel:

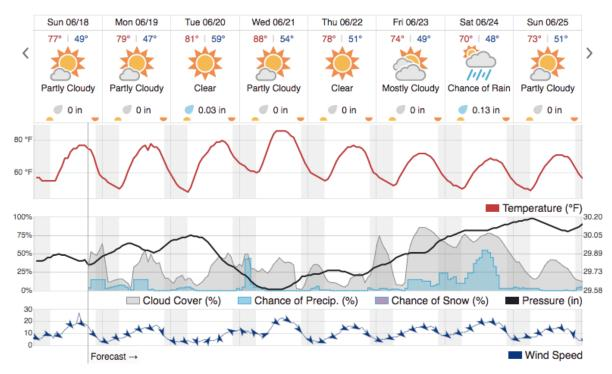
Summary: No flights today due to cloud cover.

Issues/Concerns: None.


Comments: Pilot Jared Kadis has arrived.

Weather Forecast:

Bismarck, ND







Flight collection Plan for 19 June 2017:

Flyority 1: Collection Area: Woodworth (WOOD) Dakota Coteau Field School (DCFS) Flight Plan Name: D09_WOOD_DCFS_C1_P1_v3.pln On Station: 1000L / 1500 UTC

Flyority 2:

Collection Area: Northern Great Plains (NOGP) Flight Plan Name: D09_NOGP_R2_P1_v1.pln On Station: 1010L / 1510 UTC

Flyority 3:

Collection Area: Nominal Runway-D09 Flight Plan Name: D09_N09A_Nominal_Runway_Test_v1.pln

Crew:

Lidar: Michael Wussow NIS: Abe Morrison Ground / GPS: Doug Cavender

Flight collection Plan for 20 June 2017:

Flyority 1: Collection Area: Woodworth (WOOD) Dakota Coteau Field School (DCFS) Flight Plan Name: D09_WOOD_DCFS_C1_P1_v3.pln On Station: 1000L / 1500 UTC

Flyority 2:

Collection Area: Northern Great Plains (NOGP) Flight Plan Name: D09_NOGP_R2_P1_v1.pln On Station: 1010L / 1510 UTC

Flyority 3:

Collection Area: Nominal Runway-D09 Flight Plan Name: D09_N09A_Nominal_Runway_Test_v1.pln

Crew:

Lidar: Doug Cavender NIS: Michael Wussow Ground / GPS: Abe Morrison