



Flight Campaign ID: 2017_P2C1 FBO ID & City: Fairbanks International Airport (PAFA) - Fairbanks, AK Domain: 19 Sites Flown: DEJU, BONA Days left in Domain: 8 Flight Hours: 04:40 Hours until maintenance: 59.62

Date: 2017-08-06 Report Author: John Adler Pilots: Kyler Dalton, Ross Rice Flight Crew: John Adler, Mitch Haynes Ground/GPS: Ivana Vu Additional Personnel: None

GPS Instruments:

04 - BONA, CORS - FAI1, UNAVCO - AC71, UNAVCO - AC72

Summary:

Completed initial coverage of BONA, with yellow conditions over the area. After heading to Delta Junction, we were able to complete 5 additional lines to bring our initial coverage to 90.6% at DEJU. Our next opportunity to fly DEJU will be after the Red Flag exercise (11Aug).

We have now extracted all previous flights, and are back to a normal data processing flow.

Issues/Concerns:

The spectrometer pressure indicator continues to show ~2*10^-3 Torr, but appears to be operating satisfactorily. We have send yesterday's spectrometer data to the Denver center via Fedex so HQ personnel can review the images collected in this possible degraded situation. We are also shipping Hotel Kit 2 to HQ.


Comments:

The spare hotel kit is extracting data correctly, but the QA/QC checks are not working. Perhaps it could be looked at Monday via a VPN connection.

Photo of the Fort Knox Mine




NIS/Lidar Screenshot



BONA lidar screenshot

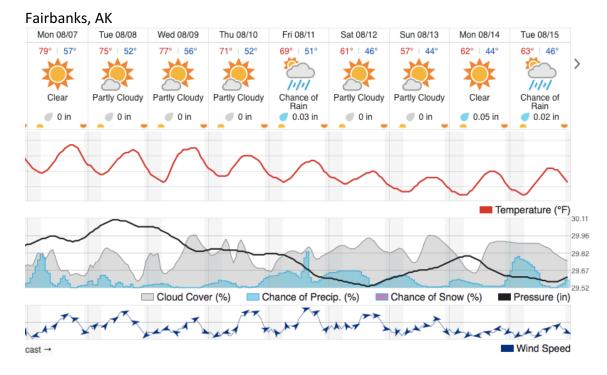
BONA NIS screenshot



DEJU lidar screenshot

DEJU NIS screenshot

Weather Forecast



Domain Coverage

D19 BONA	Line	SpecG	SpecY	SpecR	NIS	Lidar	Camera	Cumulative
	1							NLC
	2							NLC
	3							NLC
	4							NLC
	5							NLC
	6							NLC
	7							NLC
	8							NLC
	9							NLC
	10							NLC
	11							NLC
	12							NLC
	13							NLC
	40							NLC
	41						Х	NL
	42							NLC
	43							NLC
	44							NLC
	45							NLC
	46							NLC

Completed:	(0/20)							0.00%
D19 DEJU	Line	SpecG	SpecY	SpecR	NIS	Lidar	Camera	Cumulative
	1							NLC
	5							NLC
	6							NLC
	30							NLC
	31							NLC
	32							NLC
Completed:	(2/6)							5.13%

Flight Collection Plan for 07 August 2017:

Flyority 1:

Collection Area: Caribou Creek – Poker Flats Watershed (BONA) Flight Plan Name: D19_BONA_C1_P1_730max_v2.pln On Station: 1130L / 1930 UTC Flyority 2: Collection Area: Healy (HEAL) & Nominal Runway–D19 Flight Plan Name: D19_HEAL_R3_P1_730max_v1.pln & D19_N19A_Nominal_Runway_Test_v1.pln On Station: 1130L / 1930 UTC Crew Lidar: Ivana Vu NIS: Mitch Haynes Ground: John Adler

Flight Collection Plan for 08 August 2017:

Flyority 1: Collection Area: Caribou Creek – Poker Flats Watershed (BONA) Flight Plan Name: D19_BONA_C1_P1_730max_v2.pln On Station: 1130L / 1930 UTC Flyority 2: Collection Area: Healy (HEAL) & Nominal Runway–D19 Flight Plan Name: D19_HEAL_R3_P1_730max_v1.pln & D19_N19A_Nominal_Runway_Test_v1.pln On Station: 1130L / 1930 UTC Crew Lidar: Mitch Haynes NIS: John Adler Ground: Ivana Vu