


## 2017\_P1C1 Daily Report



Flight Campaign ID: 2017\_P1C1

FBO ID & City: Nashua (KASH) - Nashua, NH

Domain: 01 Sites Flown:

Days left in Domain: 13 Flight Hours: 00:00

**Hours until maintenance: 32.75** 

Date: 2017-08-11

**Report Author:** Heather Rogers

Pilots: Justin Eddington, Randy Schneider

Flight Crew: Heather Rogers, Cameron Chapman

**Ground/GPS:** Abe Morrison

**Additional Personnel:** 

#### **GPS Instruments:**

## **Summary:**

Low clouds and overcast conditions at both the southern and northern sites prevented collection today.

# **Issues/Concerns:**

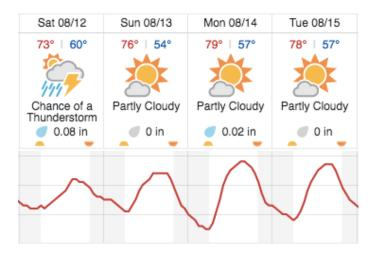
-Work continues on QA extraction for previous flights

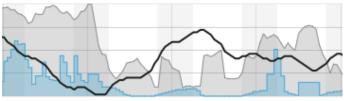
#### **Comments:**

-GPS 3 is logging at BART

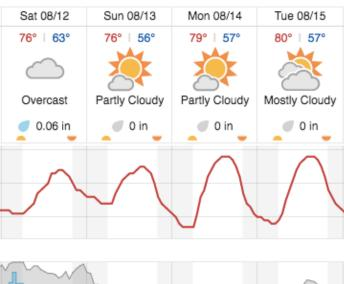
# **Weather Forecast**


# Petersham, MA





## Bartlett, NH





Flight collection Plan for 12 and 13 August 2017:

Flyority 1: Collection Area: Harvard Forest (HARV)

Flight Plan Name: D01\_HARV\_C1\_P1\_v1.pln

On Station: 9:40 Local/ 13:40 UTC

Flyority 2: Collection Area: Bartlett Experimental Forest (BART)

Flight Plan Name: D01\_BART\_R1\_P1\_v1.pln

On Station: 9:40 Local/ 13:40 UTC

Flyority 3: Collection Area: Hop Brook (HOPB)
Flight Plan Name: D01\_HOPB\_C1\_P2\_v1.pln

On Station: 9:40 Local/ 13:40 UTC

#### Crew:

#### August 12 2017

Lidar: Cameron Chapman NIS: Heather Rogers

Ground / GPS: Abe Morrison

## August 13 2017

Lidar: Heather Rogers
NIS: Cameron Chapman
Ground / GPS: Abe Morrison