

2017 P1C1 Daily Report



Flight Campaign ID: 2017_P1C1

FBO ID & City: Nashua (KASH) - Nashua, NH

Domain: 01

Sites Flown: HARV
Days left in Domain: 07
Flight Hours: 02:29

Hours until maintenance: 22.98

Date: 2017-08-17

Report Author: Cameron Chapman

Pilots: Justin Eddington, Randy Schneider

Flight Crew: Cameron Chapman, Heather Rogers

Ground/GPS: Abe Morrison

Additional Personnel:

GPS Instruments:

08 - HARV, 10 - FBO-KASH

Summary: The weather forecast in this region has proven to be very unreliable. As a result, we completed initial collection over HARV with "yellow" cloud conditions (10%-49% cloud coverage).

Issues/Concerns:

Still triggering the camera manually due to the banding issue.

Data Processors are investigating POS Pack issues with HK1; as a result we cannot process todays data until the issue is resolved.

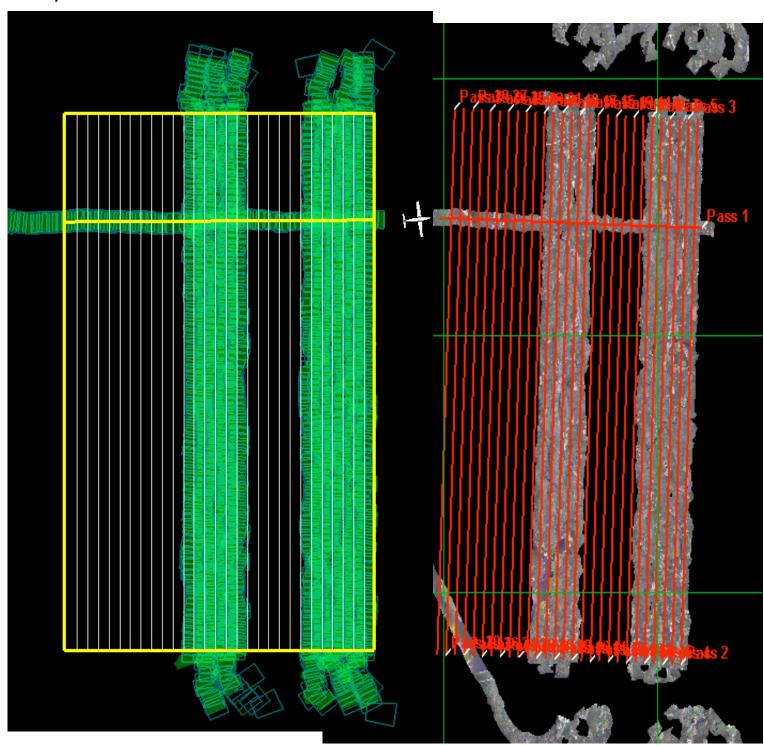
Comments:

Tomorrow is the crew rotation day. Abe Morrison and Heather Rogers will depart D01 and Ivana Vu and David Gambino will arrive in D01





Lidar/NIS Screenshot:



Pictures:
Picture acquired 20170817 while collecting HARV





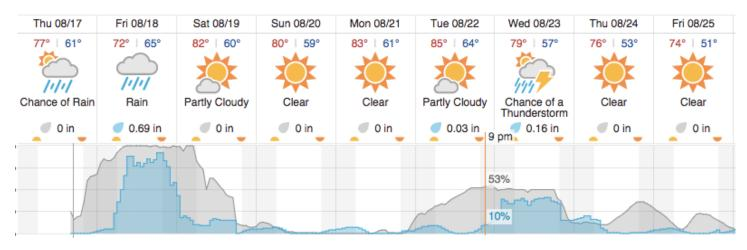
Picture acquired 20170817 while collecting HARV

Today's HARV Coverage

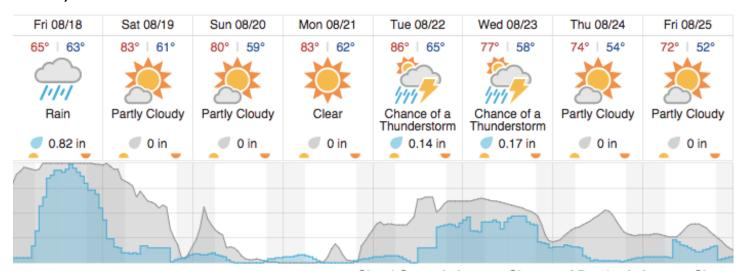
D01 HARV	Line	SpecG	SpecY	SpecR	NIS	Lidar	Camera	Cumulative
	1							NLC
	2							NLC
	3							NLC
	4							NLC
	5							NLC
	6							NLC
	7							NLC
	14							NLC
	15							NLC
	16							NLC
	17							NLC
	18							NLC
Completed:	(0/12)							0.00%

Weather Forecast

Petersham, MA



Bartlett, NH



Flight collection Plan for 18 August 2017:

Crew Rotation Day: No scheduled Flight Activity

Flight collection Plan for 19 August 2017:

Flyority 1: Collection Area: Harvard Forest (HARV) only If Green

Flight Plan Name: D01_HARV_C1_P1_v1.pln

On Station: 9:40 Local/ 13:40 UTC

Flyority 2: Collection Area: Bartlett Experimental Forest (BART)

Flight Plan Name: D01_BART_R1_P1_v1.pln

On Station: 9:40 Local/ 13:40 UTC

Flyority 3: Collection Area: Hop Brook (HOPB) Flight Plan Name: D01_HOPB_C1_P2_v1.pln

On Station: 9:40 Local/ 13:40 UTC

Crew:

Lidar: Ivana Vu NIS: David Gambino

Ground / GPS: Cameron Chapman

Flight collection Plan for 20 August 2017:

Flyority 1: Collection Area: Harvard Forest (HARV) Only If green

Flight Plan Name: D01_HARV_C1_P1_v1.pln

On Station: 9:40 Local/ 13:40 UTC

Flyority 2: Collection Area: Bartlett Experimental Forest (BART) If green (1-36) else (1-16 & 34-36)

Flight Plan Name: D01_BART_R1_P1_v1.pln

On Station: 9:40 Local/ 13:40 UTC

Flyority 3: Collection Area: Hop Brook (HOPB) Flight Plan Name: D01_HOPB_C1_P2_v1.pln

On Station: 9:40 Local/ 13:40 UTC

Crew:

Lidar: David Gambino

NIS: Ivana Vu

Ground / GPS: Cameron Chapman