PAROONE OBSERVATO

2017_P2C1 Daily Report

Flight Campaign ID: 2017_P2C1

FBO ID & City: NEON Hangar (KBDU), Boulder, CO

Domain: 13

Sites Flown: NIWO
Days left in Domain: 16
Flight Hours: 03:24

Hours until maintenance: 72.12

GPS Instruments: AOP-11, UNAVCO P041

Date: 2017-09-06

Report Author: Michael Wussow **Pilots:** Ben Wooten, Kyler Dalton

Flight Crew: Michael Wussow, John Adler

Ground/GPS: Heather Rogers

Additional Personnel:

Summary: There were clear, but hazy skies in the Boulder area today. Twenty-nine lines were flown over the Niwot Ridge site with 1/3 under yellow conditions and 2/3 under green conditions. The plan is to fly the Moab site tomorrow.

Issues/Concerns: None

Comments: Data extraction continues although we are behind two days of processing and the D: drive is full again.

Pictures:




Hazy view of Niwot Ridge looking west

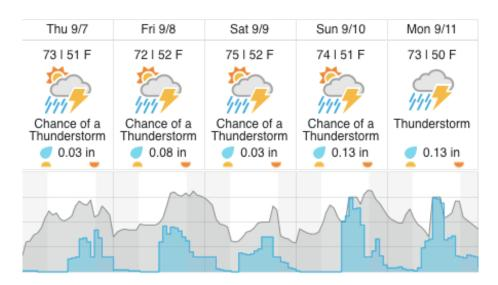




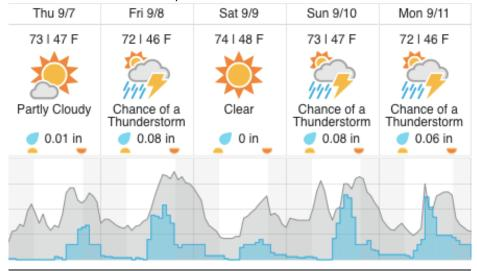
Screenshots:



Weather Forecast: Nederland, CO



Weather Forecast: Fraser, CO



Weather Forecast: Moab, UT

Thu 9/7	Fri 9/8	Sat 9/9	Sun 9/10	Mon 9/11
93 I 64 F	93 I 64 F	91 I 64 F	92 I 64 F	94 I 65 F
Partly Cloudy	Partly Cloudy	Clear	Partly Cloudy	Clear
0 in	0 in	0 in	0 in	0 in

Flight Collection Plan for 06 Sept 2017:

Flyority 1: Moab

D13_MOAB_R1_P1_v2.pln
On Station: 1020L / 1620 UTC

Flyority 2:

Collection Area: West St. Louis Creek (WLOU) Flight Plan Name: D13_WLOU_A1_P1_v1.pln

On Station: 1020L / 1620 UTC

Crew: Lidar: Heather Rogers, NIS: John Adler, Ground: Michael Wussow