

2017_P2C1 Daily Report

Date: 2017-09-06

Report Author: Heather Rogers
Pilots: Stephen Brawder, Kyler Dalton
Flight Crew: Heather Rogers, John Adler

Ground/GPS: Michael Wussow

Additional Personnel:

Flight Campaign ID: 2017_P2C1

FBO ID & City: NEON Hangar (KBDU), Boulder, CO

Domain: 13

Sites Flown: MOAB

Days left in Domain: 15

Flight Hours: 1:17, 3:52, 1:08 Hours until maintenance: 65.83

GPS Instruments: 00 - CORS MC01, 00 - CORS MC04, 00 - UNAVCO P012

Summary: Initial collection of the MOAB flight box was completed. Lines 21-29 were collected in green

conditions. Lines 2-20 were collected in yellow conditions.

Issues/Concerns: Hotel Kit 2 is running low on D drive space for storage of flight data while we wait for the data to be ingested, which in turn prevents the extraction of data from the flight disks. We have a limited number of flight disks, so we are currently working around this issue by backing up the D drive on an additional RAID, deleting flights from the D drive, and then running extractions.

Comments: N/A



Pictures:





Above: Initial collect conditions over Moab & **Below:** Clouds and rain moved into the area









Domain Coverage

D13 MOAB	Line	SpecG	SpecY	SpecR	NIS	Lidar	Camera	Cumulative
-	1							NLC
	2							NLC
	3							NLC
	4							NLC
	5							NLC
	6							NLC
	7							NLC
	8							NLC
	9							NLC
	10							NLC
	11							NLC
	12							NLC
	13							NLC
	14							NLC
	15							NLC
	16							NLC
	17							NLC
	18							NLC
	19							NLC
	20							NLC
	21							NLC
	22							NLC
	23							NLC
	24							NLC
	25							NLC
	26							NLC
	27							NLC
	28							NLC
	29							NLC
Completed:	(10/29)							25.64%

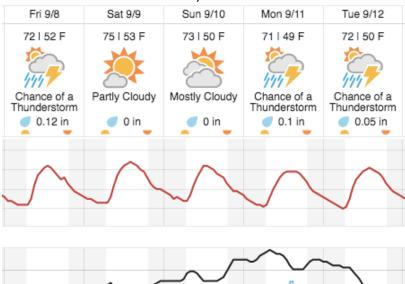


Screenshots (Lidar/NIS)



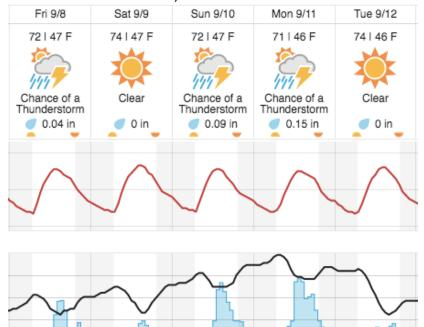


Weather Forecast: Nederland, CO

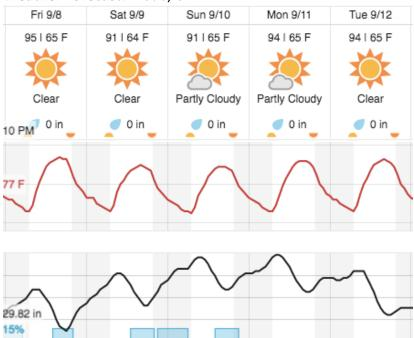




Weather Forecast: Fraser, CO



Weather Forecast: Moab, UT



Flight Collection Plan for 08 Sept 2017:

Flyority 1: Moab (only if green conditions exist)

D13_MOAB_R1_P1_v2.pln On Station: 1020L / 1620 UTC

Flyority 2:

Collection Area: West St. Louis Creek (WLOU) Flight Plan Name: D13_WLOU_A1_P1_v1.pln

On Station: 1020L / 1620 UTC

Crew: Lidar: Michael Wussow, NIS: Heather Rogers, Ground: John Adler