

2017_P2C1 Daily Report



Flight Campaign ID: 2017_P2C1 FBO ID & City: Boulder Municipal Airport (KBDU) -Boulder, CO Domain: 03 Sites Flown: Hg Lamp Test Days left in Domain: 2 Flight Hours: 00:00 Hours until maintenance: 55.63

Date: 2017-09-19 Report Author: Heather Rogers Pilots: Stephen Brawder, Kyler Dalton Flight Crew: Heather Rogers, Nick Marusich, John Adler Ground/GPS: Doug Cavender Additional Personnel:

GPS Instruments:

Summary:

No flight today due to weather. Hg lamp calibration completed.

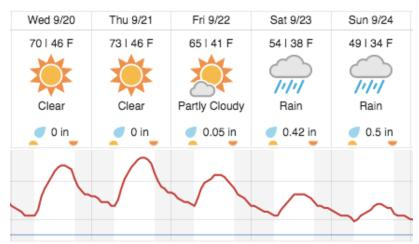
Issues/Concerns:

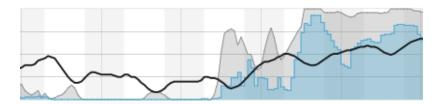
Comments:

Continuing to extract flight data to a single disk and copy it over manually from the D drive to a second disk.

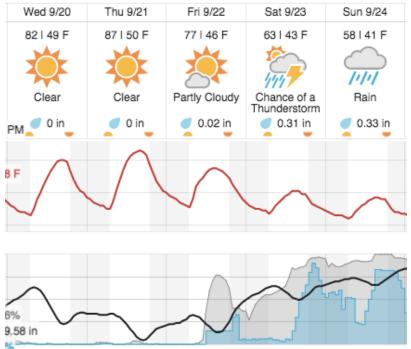
Weather Forecast

Nederland, CO





Longmont, CO



Flight collection Plan for 20 September 2017:

Flyority 1: Collection Area: Niwot Ridge Mountain Research Station (NIWO) – Only under green conditions Flight Plan Name: D13_NIWO_C1_P1_v4.pln On Station: 1040L / 1640 UTC Flyority 2: Radiometric Calibration: Table Mountain Flight Plan Name: D10_R10A_Radiometric_Calibration_Table_Mountain_v1.pln On Station: 11:30L / 17:30 UTC Crew: Lidar: Heather Rogers, NIS: Nick Maursich, GPS: Doug Cavender, Trainer: John Adler