


March 29, 2018 Payload 3 Daily Flight Report



Date: 03-29-18

Flight Campaign ID: 2018_P3C1

Airport, FBO ID, City: Boulder Municipal Airport (KBDU) - Boulder, CO

Domain: 10

Sites Flown: V10C (Training – Boulder City Nominal)

Days left in Domain: 0

Report Author: Matt DeVoe

Flight Crew: Matt Devoe, Heather Rogers, Ivana Vu

GPS Instruments: GPS01 – FBO_KBDU

Ground/GPS Crew: John Adler Flight Hours: 1:07

Pilots: Stephen Brawders, Mike Francis

Additional Personnel: None

Hours until aircraft maintenance: 109.65

Summary

Riegl Observation flight for Heather Rogers and Ivana Vu. D10_V10C_East_West_v7_Q780 was the flight plan flown. Lines 1-4 with an air test was accomplished. This flight was for training purposes only and data will not be extracted.

New Issues:

Pressure loss on the NIS, possibly due to a bad seal. Ian Crocker cut the strap holding the getter in hopes of reducing vibration from the PIM. Flight crew will monitor during transit. PL3 vacuum pump will be shipped to D17 if needed.

Ongoing Issues:

- RiAcquire 20180324 Received several 'INS-GPS 1' errors on RiAcquire that don't look familiar (see screenshot below). Will investigate to see what these errors mean and why they're being received.
- Hotel Kit 3 20180324 SBET plots are failing to generate in QAQC. Extractions otherwise occurring properly.
- Grafana Dashboard 20180324 No Environmental Pressure and Humidity Readings being received, even after reset
- Database 20180324 Flight lines from Lidar logs not being placed in PDF logs, only CSV.
- Lidar 20180327 "LASER_HEARTBEAT_TIMEOUT_EXPIRED" and corresponding visible gaps in swath error occurred when RDP lost connection twice. 20180324 Error occurred on one line. 20180323 Same error occurred. 20180322 Error occurred again, believed to be related to lost connection with scanner. 20180321 Error message on RiAcquire. "LASER_HEARTBEAT_TIMEOUT_EXPIRED" and corresponding visible gaps in swath
- Flight Disks 20170327 Set 2 disks were tried again today after receiving replacements, could not read MIDAS 1 Disk. 20180321 MIDAS disks from Disk Set 2 were not recognized by MIDAS computer during system startup. Disk set has been removed from rotation till issue is resolved.
- Lidar 20180327 Tried tactic of unchecking production of MONSDW files to reduce network load, but RDP connection was lost twice during this flight. 2018032414 Several lost connections occurred for the Remote Desktop to both RiAcquire and Tracker snapSHOT, which effected the pilot display. Issue will continue to be monitored. 20180322 New Ethernet cable attached but same issues occurred. 20180321 Remote Desktop





to RiAcquire lost connection several times in-flight. Issue is believed to be isolated to the Ethernet connection.

- Spectrometer – 20180319 Shutter on NIS not closed at request of the lab manager due to a known malfunction

Resolved Issues:

None

Other Concerns

Pressure loss on the NIS, possibly due to a bad seal. Ian Crocker cut the strap holding the getter in hopes of reducing vibration from the PIM. Flight crew will monitor during transit. PL3 vacuum pump wil be shipped to D17 if needed.

Comments

None

Flight Screenshots

None

Pictures

None

Daily Domain Coverage: N/A


Cumulative Domain Coverage

Calibration Flights Completed: Nominal Runway Survey, NEON HQ Lidar Validation, Greeley Boresight, Wiggle

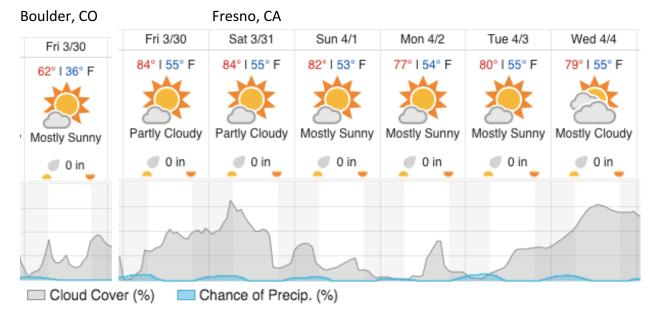
Timing Test

Not Complete: Table Mountain Radiometric, NIS Offset Flight





Weather Forecast



Flight Collection Plan for 30 March 2018

Transit from KBDU to D17 (Fresno, CA)

Crew: Mitch Haynes

Flight Collection Plan for 31 March 2018

Flyority 1

Collection Area: San Joaquin Experimental Range Flight Plan Name: D17_SJER_C1_P1_v3_Q780 On Station Time: 1020 Local / 1720 UTC (40°)

Crew: Cameron Chapman, Mitch Haynes, Robb Walker, Mike Wussow