

# June 3, 2018 Payload 3 Daily Flight Report



Date: 2018-06-03 Flight Campaign ID: 2018 P3C1 Airport, FBO ID, City: Asheville Regional Airport (KAVL) - Fletcher, NC

Domain: 07 Sites Flown: None Days left in Domain: 20

Report Author: Abe Morrison Flight Crew: Abe Morrison, Robb Walker Ground/GPS: Ivana Vu Pilots: Mike Francis, Hans Germann **Additional Personnel:** GPS Instruments: 09 - FBO\_KAVL, 07- AOP\_MLBS, 08-AOP\_GRSM, C-TN16, TDOT-TN1A

Flight Hours: 00:24 Hours until maintenance: 124.60

### Summary

With the reported weather looking favorable and the GRSM park service webcams offline this morning, the crew took to the air for the first time in weeks!!! Unfortunately low clouds at the survey site would not allow for any collections and thunderstorms started to develop by midday. The weather for tomorrow is looking good.


#### Concerns

Science flights will continue when the NIS issue is resolved. The FPIE PSU, FPIE box, and associated cables were reported functional with a spare FPA at JPL as they continue to troubleshoot the problem.

#### **Comments**

None

### **Pictures**



Approaching GRSM site. Photo by Robb Walker

# **Cumulative Domain Coverage**

GRSM\_P1

1	2	3	4	5	6	7	8	9	10	11	12	13	14	15	16	17	18	19	20
21	22	23	24	25	26	27	28	29	30	31	32	33	34	35	36	37	38	39	40
41	42	43	44	45	46	47	48	49	50	51	52	53	54	55	56	57	58	59	60
61	62	63	64	65	66	67	68	69	70	71	72	73	74	75	76	77	78	79	80
81	82	83	84	85	86	87	88	89	90	91	92	93	94	95	96	97	98	99	100
101	102	103	104	105	106														

Flown: 0% (0/106) Green: 0% (0/106) Yellow: 0% (0/106) Red: 0% (0/106)

#### GRSM\_P2

	-																		
1	2	3	4	5	6	7	8	9	10	11	12	13	14	15	16	17	18	19	20
21	22	23	24	25	26	27	28	29	30	31	32	33	34	35	36	37	38	39	40
41	42	43	44	45	46	47	48	49	50	51	52	53	54	55	56	57	58	59	60
61	62	63	64	65	66	67	68												

Flown: 0% (0/68) Green: 0% (0/68) Yellow: 0% (0/68) Red: 0% (0/68)

### MLBS

1	2	3	4	5	6	7	8	9	10	11	12	13	14	15	16	17	18	19	20
21	22	23	24	25	26	27	28	29	30	31	32	33	34						

Flown: 0% (0/34) Green: 0% (0/34) Yellow: 0% (0/34) Red: 0% (0/34)

#### ORNL

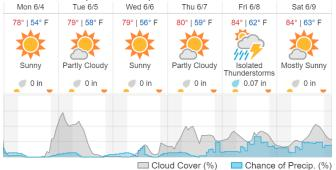
1	2	3	4	5	6	7	8	9	10	11	12	13	14	15	16	17	18	19	20
21	22	23	24	25	26	27	28	29	30	31	32	33	34	35	36	37	38	39	40
41	42	43	44	45	46	47	48	49	50	51	52	53	54	55	56	57	58	59	60

# 61

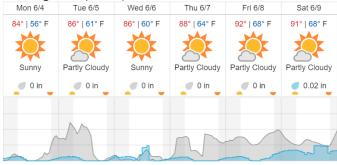
Flown: 100% (61/61) Green: 25% (15/61) Yellow: 61% (37/61) Red: 18% (11/61)

# Weather Forecast

Asheville, NC (FBO-KAVL)

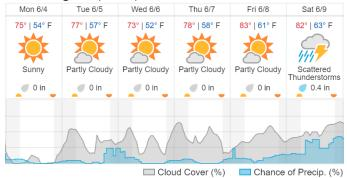


### Oakridge, TN (ORNL)



Cloud Cover (%) Chance of Precip. (%)

### Blacksburg, VA (MLBS)



## Gatlinburg, TN (GRSM)

	6,				
Mon 6/4	Tue 6/5	Wed 6/6	Thu 6/7	Fri 6/8	Sat 6/9
81°   57° F	81°   60° F	82°   57° F	84°   61° F	87°   65° F	87°   65° F
Sunny	Mostly Sunny	Mostly Sunny	Mostly Sunny	Partly Cloudy	Partly Cloudy
🥑 0 in	0 in	0 in	0 in	0 in	🖉 0 in
		🖂 Clou	ud Cover (%)	Chance	of Precip. (%)

### Flight Collection Plan for 4 June 2018:

# Flyority 1:

Collection Area: Camera Boresight at GRSM Flight Plan Name: D07\_B07A\_Cam\_Boresight\_v2\_Q780 On-station Time: 1400 UTC / 1000 L **Flyority 2**: Collection Area: Nominal Forest Survey at GRSM Flight Plan Name: D01\_J07B\_Nominal\_Forest\_Survey\_v2 On-station Time: 1400 UTC / 1000 L **Crew:** Robb Walker (Lidar), Ivana Vu (NIS), Abe Morrison (Ground)

# Flight Collection Plan for 5 June 2018: Flyority 1:

Collection Area: Camera Boresight at GRSM Flight Plan Name: D07\_B07A\_Cam\_Boresight\_v2\_Q780 On-station Time: 1400 UTC / 1000 L **Flyority 2**: Collection Area: Nominal Forest Survey at GRSM Flight Plan Name: D01\_J07B\_Nominal\_Forest\_Survey\_v2 On-station Time: 1400 UTC / 1000 L

Crew: Abe Morrison (Lidar), Robb Walker (NIS), Ivana Vu (Ground)