

## June 15, 2018 Payload 3 Daily Flight Report



Date: 2018-06-15

Flight Campaign ID: 2018\_P3C1

Airport, FBO ID, City: Greenbrier Valley Airport (KLWB) - Lewisburg, WV

Domain: 07

Sites Flown: MLBS (Mountain Lake Biological Station )

Days left in Domain: 10

Report Author: Abe Morrison

Flight Crew: Abe Morrison, Mitch Haynes Flight Hours: 04:06, 2:56

Ground/GPS: Ivana Vu

Pilots: Mike Francis, Gina Moore

**Additional Personnel:** 

GPS Instruments: 07 - MLBS, 09 - FBO\_KAVL

## **Summary**

The Crew finally got a full day of surveys in at MLBS. We were able to collect the entire 34 line box under red sky conditions. It took 2 flights to finish it with a fuel stop in Lewisburg WV.

Hours until maintenance: 102.52


#### **Concerns**


The UPS 3000 continues to not charge the top battery bank. The batteries were swapped today in flight to charge both packs.

## **Comments**

None

**Flight Screenshots** 





**Daily Coverage** 

D07 MLBS	Line	SpecG	SpecY	SpecR	NIS	Lidar	Camera	Cumulative
	1				$\checkmark$	$\checkmark$	✓	NLC
	2				<b>√</b>	<b>&gt;</b>	<b>\</b>	NLC
	3				✓	✓	✓	NLC
	4				✓	✓	✓	NLC
	5				✓	✓	✓	NLC
	6				√	<b>√</b>	<b>√</b>	NLC
	7				√	<b>√</b>	<b>√</b>	NLC
	8				✓	<b>√</b>	<b>√</b>	NLC
	9				✓	<b>√</b>	<b>√</b>	NLC
	10				✓	<b>√</b>	<b>√</b>	NLC
	11				✓	<b>√</b>	<b>√</b>	NLC
	12				<b>√</b>	<b>√</b>	<b>√</b>	NLC
	13				<b>√</b>	<b>√</b>	<b>√</b>	NLC
	14				<b>√</b>	<b>√</b>	<b>√</b>	NLC
	15				<b>√</b>	<b>√</b>	<b>√</b>	NLC
	16				<b>√</b>	<b>√</b>	<b>√</b>	NLC
	17				<b>√</b>	<b>√</b>	<b>√</b>	NLC
	18				<b>√</b>	<b>√</b>	<b>√</b>	NLC
	19				<b>√</b>	<b>√</b>	<b>√</b>	NLC
	20				<b>√</b>	<b>√</b>	<b>√</b>	NLC
	21				<b>√</b>	<b>√</b>	<b>√</b>	NLC
	22				<b>√</b>	<b>√</b>	<b>√</b>	NLC
	23				<b>√</b>	<b>√</b>	<b>√</b>	NLC
	24				<b>√</b>	<b>√</b>	<b>√</b>	NLC
	25				<b>√</b>	<b>√</b>	<b>√</b>	NLC
	26				<b>√</b>	<b>√</b>	<b>√</b>	NLC
	27				<b>√</b>	<b>√</b>	<b>√</b>	NLC
	28				<b>√</b>	<b>√</b>	<b>√</b>	NLC
	29				<b>√</b>	<b>√</b>	<b>√</b>	NLC
	30				✓	<b>√</b>	✓	NLC
	31				✓	<b>√</b>	✓	NLC
	32				✓	<b>√</b>	✓	NLC
	33				√	√	√	NLC
	34				· √	· √	· √	NLC
Flown:	34				·			

# **Cumulative Domain Coverage**

## GRSM P1

CIVOIAI	_' +																		
1	2	3	4	5	6	7	8	9	10	11	12	13	14	15	16	17	18	19	20
21	22	23	24	25	26	27	28	29	30	31	32	33	34	35	36	37	38	39	40
41	42	43	44	45	46	47	48	49	50	51	52	53	54	55	56	57	58	59	60
61	62	63	64	65	66	67	68	69	70	71	72	73	74	75	76	77	78	79	80
81	82	83	84	85	86	87	88	89	90	91	92	93	94	95	96	97	98	99	100
101	102	103	104	105	106		•		•	•	•	•	•	•	•	•		•	

Flown: 0% (0/106) Green: 0% (0/106) Yellow: 0% (0/106) Red: 0% (0/106)

## GRSM\_P2

	1	2	3	4	5	6	7	8	9	10	11	12	13	14	15	16	17	18	19	20
	21	22	23	24	25	26	27	28	29	30	31	32	33	34	35	36	37	38	39	40
4	41	42	43	44	45	46	47	48	49	50	51	52	53	54	55	56	57	58	59	60
(	61	62	63	64	65	66	67	68												

Flown: 0% (0/68) Green: 0% (0/68) Yellow: 0% (0/68) Red: 0% (0/68)

#### **MLBS**

1	2	3	4	5	6	7	8	9	10	11	12	13	14	15	16	17	18	19	20
21	22	23	24	25	26	27	28	29	30	31	32	33	34		•		•		

Flown: 100% (34/34) Green: 0% (0/34) Yellow: 0% (0/34) Red: 100% (34/34)

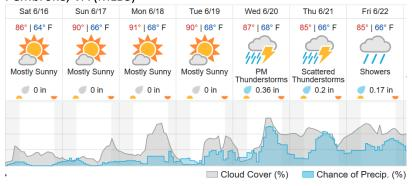
#### **ORNL**

T	2	3	4	5	6	7	8	9	10	11	12	13	14	15	16	17	18	19	20
21	22	23	24	25	26	27	28	29	30	31	32	33	34	35	36	37	38	39	40
41	42	43	44	45	46	47	48	49	50	51	52	53	54	55	56	57	58	59	60

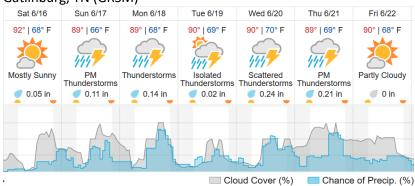
Flown: 100% (61/61) Green: 25% (15/61) Yellow: 61% (37/61) Red: 18% (11/61)

## **Weather Forecast**

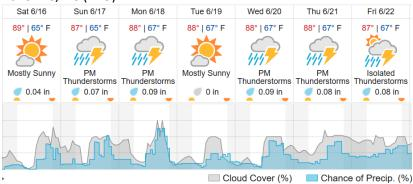
## Pembroke, VA (MLBS)



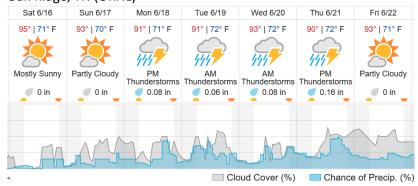
## Gatlinburg, TN (GRSM)



#### Asheville, NC (FBO)



#### Oak Ridge, TN (ORNL)



## Flight Collection Plan for 16 June 2018

#### Flyority 1:

Collection Area: Mountain Lake Biological Station (MLBS) \*\*If Green Conditions\*\*

Flight Plan Name: D07\_MLBS\_R1\_P1\_v6\_Q780

On-station Time: 1340 UTC / 0940 L

Flyority 2:

Collection Area: Great Smoky Mountains National Park – Priority 1 Flight Box (GRSM P1)

Flight Plan Name: D07\_GRSM\_R2\_P1\_v2\_Q780

On-station Time: 1350 UTC / 0950 L

Flyority 3:

Collection Area: Great Smoky Mountains National Park – Priority 2 Flight Box (GRSM\_P2) Flight Plan Name: D07\_GRSM\_R2\_P2\_v2\_east\_Q780 / D07\_GRSM\_R2\_P2\_v2\_west\_Q780

On-station Time: 1350 UTC / 0950 L

Flyority 4:

Collection Area: Oak Ridge National Laboratory (ORNL)

Flight Plan Name: D07 ORNL C1 P1 v10 east Q780 / D07 ORNL C1 P1 v10 west Q780

On-station Time: 1400 UTC / 1000 L

Crew: Ivana Vu (Lidar), Abe Morrison (NIS)