

#### June 26, 2018 Payload 2 Daily Flight Report



Date: 2018-06-26

Flight Campaign ID: 2018\_P2C1

Airport, FBO ID, City: Fairbanks International Airport (PAFA) - Fairbanks, AK

**Domain**: 00, 19

Sites Flown: HEAL (Healy ), N19A (D19 Nominal Runway ), TRAIN (Training)

Days left in Domain: 6

Report Author: Robb Walker

Flight Crew: Robb Walker, David Gambino, Ivana Vu Flight Hours: 01:58

Ground/GPS: Robb Walker

Pilots: Hans Germann, Gian Carey

**Additional Personnel:** 

**GPS Instruments**: C-FAI1, U-GRNX

#### **Summary**

Weather allowed crew to get initial collect over airshed at HEAL, Nominal Runway and complete training flight.


#### **Concerns**


None

#### **Comments**


- -Robb Walker has completed Optech Lidar certification flight.
- -Abe Morrison arrived, Robb Walker will depart June 27<sup>th</sup> and David Gambino departs June 28<sup>th</sup>.
- -Hotel Kit was setup at FBO.
- -Ivana Vu completed testing and application for airport badge, but will not receive for 1-2 days.

#### **Flight Screenshots**





Hours until maintenance: 103.05



# **Pictures**



Mt. Denali in the distance and the clouds.

## **Daily Coverage**

D19 HEAL	Line	SpecG	SpecY	SpecR	NIS	Lidar	Camera	Cumulative
	1				<b>√</b>	✓	✓	NLC
	15				<b>\</b>	✓	✓	NLC
	16				<b>\</b>	✓	✓	NLC
	17				<b>\</b>	✓	✓	NLC
	18				<b>\</b>	✓	✓	NLC
	19				<b>\</b>	✓	✓	NLC
	20				<b>\</b>	✓	✓	NLC
Flown:	7							
D19 N19A	Line	SpecG	SpecY	SpecR	NIS	Lidar	Camera	Cumulative
	1				<b>\</b>	✓	✓	NLC
Flown:	1							

# **Cumulative Domain Coverage**

#### **BONA**

1	2	3	4	5	6	7	8	9	10	11	12	13	14	15	16	17	18	19	20
21	22	23	24	25	26	27	28	29	30	31	32	33	34	35	36	37	38	39	40
41	42	43	44	45	46														

Flown: 26% (12/46) Green: 0% (0/46) Yellow: 0% (0/46) Red: 28% (13/46)

# **DEJU**

1	2	3	4	5	6	7	8	9	10	11	12	13	14	15	16	17	18	19	20
21	22	23	24	25	26	27	28	29	30	31	32								

Flown: 0% (0/32) Green: 0% (0/32) Yellow: 0% (0/32) Red: 0% (0/32)

# **HEAL**

1	2	3	4	5	6	7	8	9	10	11	12	13	14	15	16	17	18	19	20
21	22	23	24	25	26	27	28	29	30	31	32	33							

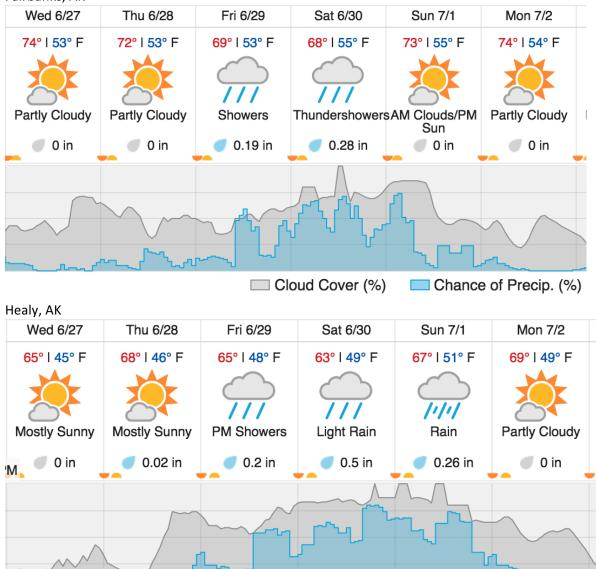
Flown: 21% (7/33) Green: 0% (0/33) Yellow: 0% (0/33) Red: 21% (7/33)

#### **N19A**

Flown: 100% (1/1) Green: 0% (0/1) Yellow: 0% (0/1) Red: 100% (1/1)

#### **Weather Forecast**

#### Fairbanks, AK



Cloud Cover (%)

Chance of Precip. (%)

# Flight Collection Plan for 27 June 2018

Flyority 1:

Collection Area: Caribou Creek - Poker Flats Watershed (BONA)

Flight Plan Name: D19\_BONA\_C1\_P1\_730max\_v2.pln

On-station Time: 1850 UTC / 1050 L

Flyority 2:

Collection Area: Healy (HEAL)

Flight Plan Name: D19 HEAL R3 P1 730max v1.pln

On-station Time: 1850 UTC / 1050 L

Crew: Ivana Vu (Lidar), Abe Morrison (NIS), Davis Gambino (Ground)

# Flight Collection Plan for 28 June 2018

Flyority 1: Same as previous day

Crew: Ivana Vu (Lidar), Abe Morrison (NIS)