

## July 22, 2018 Payload 2 Daily Flight Report



Date: 2018-07-22

Flight Campaign ID: 2018\_P2C1

Airport, FBO ID, City: Deadhorse Airport (PASC) - Deadhorse, AK

Domain: 18 Sites Flown: None Days left in Domain: 3

Report Author: Michael Wussow

Flight Crew: John Adler, Michael Wussow Flight Hours: 00:00

**Ground/GPS**: Ivana Vu

Hours until maintenance: 77.38

Pilots: Gian Carey, Hans Germann Additional Personnel: none GPS Instruments: AOP-2

## **Summary**

Low clouds and rain showers at Toolik and low clouds at Barrow prevented flights from occurring today.

#### **Concerns**

QA from yesterday's flight has been running since 8pm (AKT) yesterday and is stuck at the 28% mark.

#### **Comments**

Ivana Vu returned to Deadhorse last night.

## **Cumulative Domain Coverage**

#### BARR P1

1	2	3	4	5	6	7	8	9	10	11	12	13	14	15	16	17	18	19	20
21	22	23	24	25	26	27	28	29	30	31	32	33	34	35					

Flown: 66% (23/35) Green: 9% (3/35) Yellow: 54% (19/35) Red: 9% (3/35)

### BARR\_P2

1 2 3 4 5 6 7 8 9 10 11 12 13 14	15	14	13	12	11	10	9	8	7	6	5	4	3	2	1	
----------------------------------	----	----	----	----	----	----	---	---	---	---	---	---	---	---	---	--

Flown: 0% (0/15) Green: 0% (0/15) Yellow: 0% (0/15) Red: 0% (0/15)

#### **N18A**

Flown: 100% (1/1) Green: 0% (0/1) Yellow: 0% (0/1) Red: 100% (1/1)

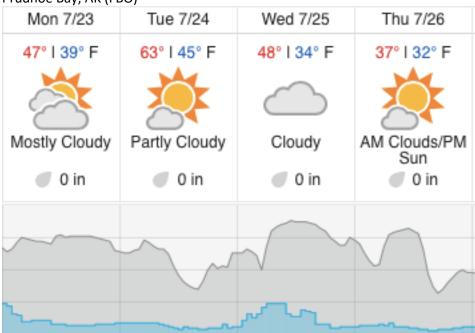
#### **TOOL**

	-																		
1	2	3	4	5	6	7	8	9	10	11	12	13	14	15	16	17	18	19	20
21	22	23	24	25	26	27	28	29	30	31	32	33	34	35	36	37	38	39	40
41	42	43	44	45	46	47	/12												

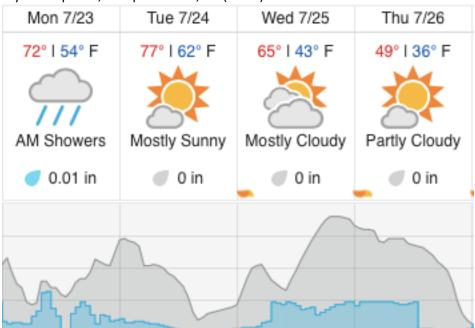
Flown: 54% (26/48) Green: 0% (0/48) Yellow: 0% (0/48) Red: 54% (26/48)

#### **Weather Forecast**

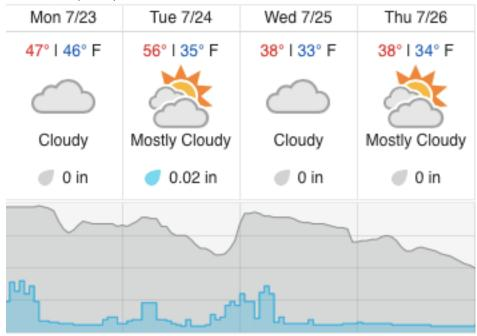
## Prudhoe Bay, AK (FBO)



## Alyeska Pipeline, Pump Station 2, AK (TOOL)



#### Barrow, AK (BARR)



# Cloud Cover (%) Chance of Precip. (%)

#### Flight Collection Plan for 23 July 2018

Flyority 1:

Collection Area: Toolik (TOOL)

Flight Plan Name: D18 TOOL C1 P1 v1.pln

On-station Time: 1920 UTC / 1120 L

Flyority 2:

Collection Area: Barrow Environmental Observatory – Priority 1 Flight Box (BARR\_P1)

Flight Plan Name: D18 BARR R1 P1 v3.pln

On-station Time: 2020UTC / 1220 L

Flyority 3:

Collection Area: Barrow Environmental Observatory – Priority 2 Flight Box (BARR P2)

Flight Plan Name: D18\_BARR\_R1\_P2\_v3.pln

On-station Time: 2020 UTC / 1220 L

Crew: Ivana Vu (Lidar), Michael Wussow (NIS), John Adler(Ground)

## Flight Collection Plan for 24 July 2018

Flyority 1:

Collection Area: Toolik (TOOL)

Flight Plan Name: D18\_TOOL\_C1\_P1\_v1.pln

On-station Time: 1930 UTC / 1130 L

Flyority 2:

Collection Area: Barrow Environmental Observatory – Priority 1 Flight Box (BARR P1)

Flight Plan Name: D18\_BARR\_R1\_P1\_v3.pln

On-station Time: 2030 UTC / 1230 L

Flyority 3:

Collection Area: Barrow Environmental Observatory – Priority 2 Flight Box (BARR P2)

Flight Plan Name: D18\_BARR\_R1\_P2\_v3.pln

On-station Time: 2030 UTC / 1230 L

Crew: John Adler (Lidar), Ivana Vu (NIS), Michael Wussow (Ground/GPS)