

August 2, 2018 Payload 2 Daily Flight Report



Date: 2018-08-02 Flight Campaign ID: 2018_P2C1 Airport, FBO ID, City: Fairbanks International Airport (PAFA) - Fairbanks, AK

Domain: 19 Sites Flown: N/A Days left in Domain: 20

Report Author: Heather Rogers Flight Crew: Heather Rogers, Mitch Haynes Ground/GPS: Ivana Vu Pilots: Mike Francis, Hans Germann Additional Personnel: GPS Instruments:

Flight Hours: 00:00 Hours until maintenance: 57.78

Summary

Cloudy skies and occasional rain prevented flights today.

Concerns

- Hotel Kit2 continues to experience memory issues while QAQC is running resulting in a black screen and users being locked out from accessing the Hotel Kit.
- A back log of missing QAQC results is being worked on by Fernando.

Comments

N/A

Cumulative Domain Coverage

BONA

	BONA																		
1	2	З	4	5	6	7	8	9	10	11	12	13	14	15	16	17	18	19	20
21	22	23	24	25	26	27	28	29	30	31	32	33	34	35	36	37	38	39	40
41	41 42 43 44 45 46																		
Flown:	Flown: 26% (12/46)																		
Green: 0% (0/46)																			
Yellow	0% (0	0/46)																	
Red: 2	8% (13	/46)																	
DEJU	DEJU																		
1	2	3	4	5	6	7	8	9	10	11	12	13	14	15	16	17	18	19	20
21	22	23	24	25	26	27	28	29	30	31	32								
21 Flown:			24	25	26	27	28	29	30	31	32								
	84% (27/32)	24	25	26	27	28	29	30	31	32								
Flown:	84% (2 44% (27/32) 14/32)	24	25	26	27	28	29	30	31	32								
Flown: Green:	84% (: 44% (0% (0	27/32) 14/32))/32)	24	25	26	27	28	29	30	31	32								
Flown: Green: Yellow:	84% (: 44% (0% (0	27/32) 14/32))/32)	24	25	26	27	28	29	30	31	32								

1	2	3	4	5	6	7	8	9	10	11	12	13	14	15	16	17	18	19	20
21	22	23	24	25	26	27	28	29	30	31	32	33							

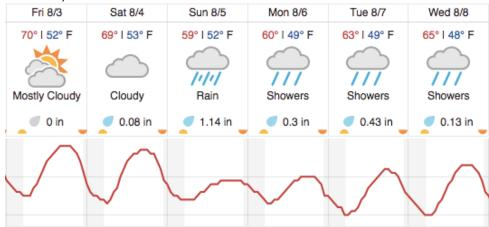
Flown: 100% (33/33) Green: 36% (12/33) Yellow: 67% (22/33) Red: 21% (7/33)

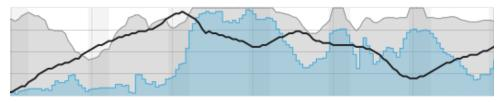
N19A

Flown: 100% (1/1) Green: 0% (0/1) Yellow: 0% (0/1) Red: 100% (1/1)

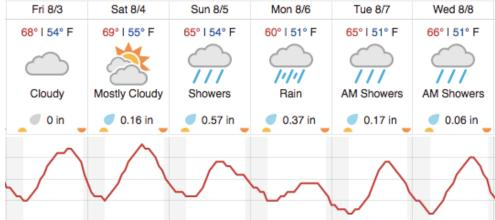
Weather Forecast

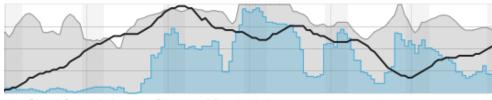
Fairbanks, AK





Delta Junction, AK





Cloud Cover (%) Chance of Precip. (%)

Flight Collection Plan for 03 August 2018

Flyority 1: Collection Area: Delta Junction (DEJU), *if sky conditions are green* Flight Plan Name: D19_DEJU_R1_P1_730max_v2.pln On-station Time: 1850 UTC / 1050 L Flyority 2: Collection Area: Caribou Creek – Poker Flats Watershed (BONA) Flight Plan Name: D19_BONA_C1_P1_730max_v2.pln On-station Time: 1910 UTC / 1110 L Flyority 3: Collection Area: Healy (HEAL), *if sky conditions are green* Flight Plan Name: D19_HEAL_R3_P1_730max_v1.pln On-station Time: 1910 UTC / 1110 L Crew: Ivana Vu (Lidar), Heather Rogers (NIS), Mitch Haynes (Ground/GPS)

Flight Collection Plan for 04 August 2018

Flyority: Same as previous day Crew: Mitch Haynes (Lidar), Ivana Vu (NIS), Heather Rogers (Ground/GPS)