


August 11, 2018 Payload 3 Daily Flight Report



Date: 2018-08-11 Flight Campaign ID: 2018_P3C1 Airport, FBO ID, City: Boulder Municipal Airport (KBDU) - Boulder, CO

Domain: 13 Sites Flown: NIWO (Niwot Ridge Mountain Research Station) Days left in Domain: 6

Report Author: Abe Morrison Flight Crew: Abe Morrison, Cameron Chapman Ground/GPS: None Pilots: Stephen Brawders, Grant Frost Additional Personnel: GPS Instruments: 03 - FBO_KBDU, 05 - NIWO

Flight Hours: 03:04 Hours until maintenance: 119.35

Summary

Mostly clear skies with some high thin cirrus greated the crew at niwot ridge. We collected 23 lines under yellow sky conditions.

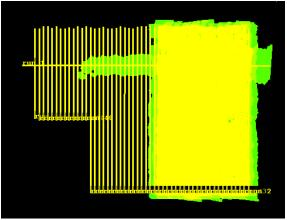
Concerns


None

Comments

--Collected lines 1-23 at Niwot Ridge Site(yellow conditions)

Flight Screenshots



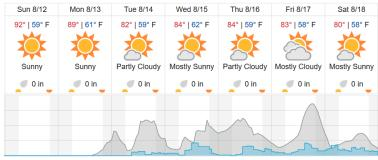


Daily Coverage

D13 NIWO	Line	SpecG	SpecY	SpecR	NIS	Lidar	Camera	Cumulative
	1				\checkmark	\checkmark	\checkmark	NLC
	2				\checkmark	\checkmark	\checkmark	NLC
	3				\checkmark	\checkmark	\checkmark	NLC
	4				\checkmark	\checkmark	\checkmark	NLC
	5				\checkmark	\checkmark	\checkmark	NLC
	6				\checkmark	\checkmark	\checkmark	NLC
	7				\checkmark	\checkmark	\checkmark	NLC
	8				\checkmark	\checkmark	\checkmark	NLC
	9				\checkmark	\checkmark	\checkmark	NLC
	10				\checkmark	\checkmark	\checkmark	NLC
	11				\checkmark	\checkmark	\checkmark	NLC
	12				\checkmark	\checkmark	\checkmark	NLC
	13				\checkmark	\checkmark	\checkmark	NLC
	14				\checkmark	\checkmark	\checkmark	NLC
	15				\checkmark	\checkmark	\checkmark	NLC
	16				\checkmark	\checkmark	\checkmark	NLC
	17				\checkmark	\checkmark	\checkmark	NLC
	18				\checkmark	\checkmark	\checkmark	NLC
	19				\checkmark	\checkmark	\checkmark	NLC
	20				\checkmark	\checkmark	\checkmark	NLC
	21				\checkmark	\checkmark	\checkmark	NLC
	22				\checkmark	\checkmark	\checkmark	NLC
	23				\checkmark	\checkmark	\checkmark	NLC
Flown:	23							

Weather Forecast

Boulder CO



Cloud Cover (%) Chance of Precip. (%)

Sterling CO

Sun 8/12	Mon 8/13	Tue 8/14	Wed 8/15	Thu 8/16	Fri 8/17	Sat 8/18
92° 57° F	91° 57° F	86° 59° F	89° 58° F	90° 58° F	89° 58° F	85° 56° F
Sunny	Sunny	Mostly Sunny	Mostly Sunny	Partly Cloudy	Mostly Sunny	Mostly Sunny
🖉 0 in	🥑 0 in	🖉 0 in	🖉 0 in	🖉 0 in	🥑 0.1 in	0 in
					La	
				d Cover (%)	Chance	of Procip (%)

Cloud Cover (%) Chance of Precip. (%)

Flight Collection Plan for 12 August 2018

Flyority 1 (Flight Priority 2): <u>Lines 2- 30 if Green Sky Conditions</u> Collection Area: Niwot Ridge Mountain Research Station (NIWO) Flight Plan Name: D13_NIWO_C1_P1_v5_Q780 On-Station Time: 15:33 UTC / 0933 L

Flyority 2 (Flight Priority 3): Collection Area: Rocky Mountain National Park (RMNP) Flight Plan Name: D10_RMNP_R2_P1_v2_Q780 On-Station Time: 15:33 UTC / 0933 L

Flyority 3 (Flight Priority 4): Collection Area: Sterling Agricultural Site (STER) Flight Plan Name: D10_STER_R1_P1_v3_Q780 On-Station Time: 15:25 UTC / 0925 L

Flyority 4 (Flight Priority 5): Collection Area: West St. Louis Creek (WLOU) Flight Plan Name: D13_WLOU_A1_P1_v1_Q780 On-Station Time: 15:35 UTC / 0935 L

Crew: Cameron Chapman (Lidar), Abe Morrison (NIS)