

March 11, 2019 Payload 2 Daily Flight Report



Date: 2019-03-11

Flight Campaign ID: 2019 P2C1

Airport, FBO ID, City: Boulder Municipal Airport (KBDU) - Boulder, CO

Domain: 00

Sites Flown: V10C (Boulder City South)

Days left in Domain: 12

Report Author: Nick Marusich

Flight Crew: John Adler, Cameron Chapman, Matt Devoe Flight Hours: 01:07, 01:00, 01:02 Hours until maintenance: 116.70

Ground/GPS: Ivana Vu

Pilots: Dylan Malfatti, Mike Francis

Additional Personnel: Nick Marusich, Abe Morrison, Robb Walker

GPS Instruments: 01 - FBO_KBDU

Summary

Boat loads of training today as Flight Operations conducted 3 training flights completing 9 training events. Cam, John, Abe and Robb are certified on PL2 systems.

Concerns

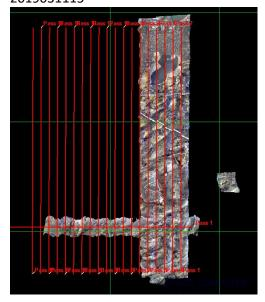
The digitizer had to be restarted prior to the first line for the second and thirds flights today.

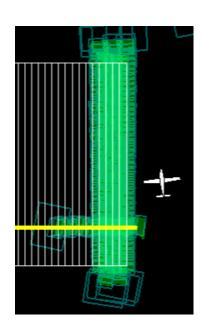
Comments

A winter weather advisory has been posted for this week. Training flights for tomorrow will focus on completing those individuals departing to conduct GPS installations. Weather is expected to ground operations Wed and Thurs. Table Mountain flight expected this weekend if forecasts hold.

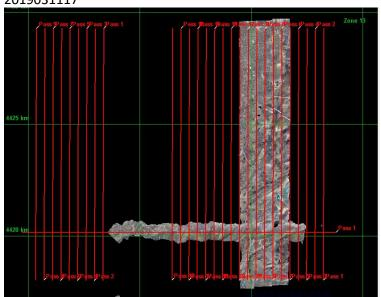
Flight Screenshots

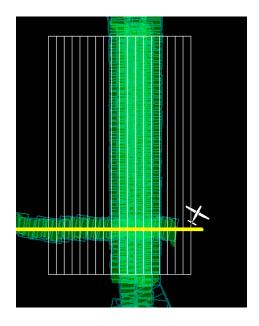
2019031115






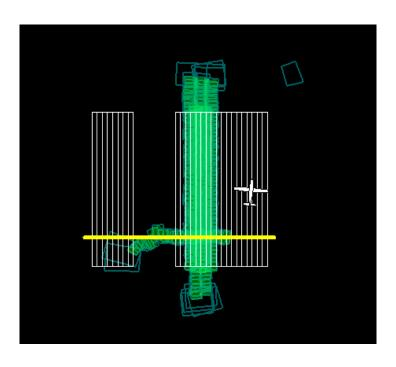
2019031117





2019031119





Pictures

None.

Daily Coverage

None at calibration sites.

Cumulative Domain Coverage

B10B

1	2	3	4	5	6	7	8	9	10	11	12	13	14	15	16	17	18	19	20

Flown: 100% (20/20) Green: 100% (20/20) Yellow: 0% (0/20) Red: 0% (0/20)

H10B

1 2 3 4

Flown: 100% (4/4)

Green: 0% (0/4)

Yellow: 0% (0/4)

Red: 100% (4/4)

010A

1	ີງ
1	Z
=	

Flown: 0% (0/2) Green: 0% (0/2) Yellow: 0% (0/2) Red: 0% (0/2)

R₁₀A

-				
	_	_		_
1)	1 3	Λ	5
±	_	,	7	9

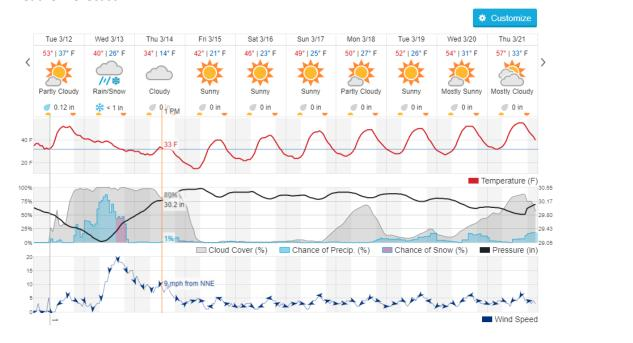
Flown: 0% (0/5) Green: 0% (0/5) Yellow: 0% (0/5) Red: 0% (0/5)

W10B

1 2

Flown: 100% (2/2) Green: 0% (0/2) Yellow: 0% (0/2) Red: 100% (2/2)

Weather Forecast



Flight Collection Plan for 12 March 2019

Flyority 1

Collection Area: Radiometric Calibration - Table Mountain

Flight Plan Name: D10_R10A_Radiometric_Calibration_Table_Mountain_v1.pln

On Station Time: 1220 Local / 1820 UTC (45 deg)

Flyority 2

Collection Area: NIS Offset

Flight Plan Name: D10_O10A_NIS_Offset_v1.pln

On Station Time: 1050 Local / 1650 UTC

Crew: Lidar: Ivana Vu- NIS Nick Marusich – Ground: Matt Devoe