

May 22, 2019 Payload 3 Daily Flight Report



Date: 2019-05-22 Flight Campaign ID: 2019_P3C1 Airport, FBO ID, City: Topeka Regional Airport (KFOE) - Topeka, KS

Domain: 06 Sites Flown: KONZ_KONA (Konza Prairie Biological Station and Relocatable Agricultural Site) Days left in Domain: 7

Report Author: Michael Wussow Flight Crew: Michael Wussow, John Adler Ground/GPS: Elissa Barris Pilots: Gina Moore, Stephen Brawders Additional Personnel: GPS Instruments: 01 - FBO_KFOE, U-KSU1

Flight Hours: (03:10)(01:32) = 04:42 **Hours until maintenance**: 44.85

Summary

Forecasted to be the best weather over the next week, today's break in the severe weather allowed for completion of coverage over the Priority 1 KONZ/KONA flight box. Twenty-three lines were collected under mostly red conditions. Unfortunately, high cirrus clouds were present all day.

Concerns

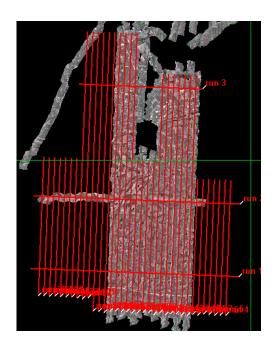
None

Comments

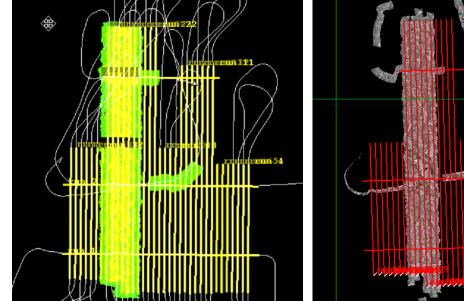
Two flights were conducted with a fuel stop at Manhattan Regional Airport – KMHK.

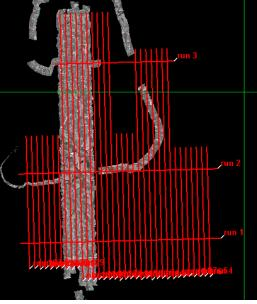
Flight Screenshots





Flight 1: 2018052213





Flight 2: 2019052218

Pictures



Green pasture land and full waterways over KONZ_KONA

Daily Coverage

D06 KONZ_KONA	Line	SpecG	SpecY	SpecR	NIS	Lidar	Camera	Cumulative
	2				\checkmark	\checkmark	×	NL
	11				\checkmark	\checkmark	×	NL
	12				\checkmark	\checkmark	×	NL
	13				\checkmark	\checkmark	×	NL
	14				\checkmark	\checkmark	X	NL
	15				\checkmark	\checkmark	×	NL
	16				\checkmark	\checkmark	×	NL
	17				\checkmark	\checkmark	X	NL
	18				\checkmark	\checkmark	×	NL
	19				\checkmark	\checkmark	×	NL
	20				\checkmark	\checkmark	X	NL
	21				\checkmark	\checkmark	×	NL
	22				\checkmark	\checkmark	×	NL
	23				\checkmark	\checkmark	X	NL
	24				\checkmark	\checkmark	×	NL
	25				\checkmark	\checkmark	×	NL
Flown:	16							

D06 KONZ_KONA	Line	SpecG	SpecY	SpecR	NIS	Lidar	Camera	Cumulative
	3				\checkmark	\checkmark	×	NL
	26				\checkmark	\checkmark	X	NL
	27				\checkmark	\checkmark	X	NL
	28				\checkmark	\checkmark	X	NL
	29				\checkmark	\checkmark	X	NL
	30				\checkmark	\checkmark	X	NL
	31				\checkmark	\checkmark	X	NL
Flown:	7							

Cumulative Domain Coverage

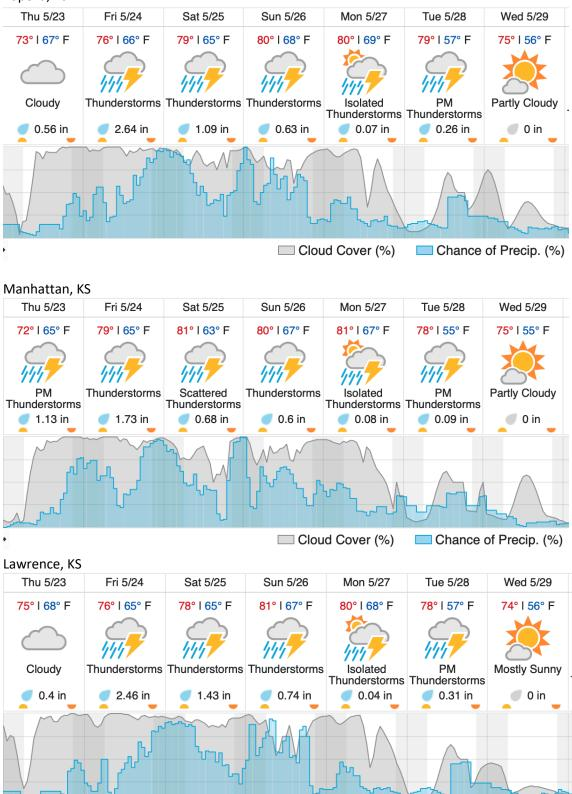
KONZ	KONA

1	2	3	4	5	6	7	8	9	10	11	12	13	14	15	16	17	18	19	20
21	22	23	24	25	26	27	28	29	30	31	32	33	34	35	36	37	38		
Flown: 100% (38/38)																			
Green:	0% (0	/38)																	
Yellow	: 50% (19/38)																	
Red: 53% (20/38)																			
	ι,	,																	
UKFS																			
1	2	3	4	5	6	7	8	9 2	10	11	12	13	14	15	16	17	18	19	20
21	22	23	24	25	26														
Flown: 0% (0/26)																			
~																			

Green: 0% (0/26) Yellow: 0% (0/26) Red: 0% (0/26)

Weather Forecast

Topeka, KS



Cloud Cover (%) Chance of Precip. (%)

Flight Collection Plan for 23 May 2019 Flyority 1

Collection Area: Konza Prairie Biological Station (KONZ) – Konza Agricultural Site (KONA) Flight Plan Name: D06_KONZ_KONA_C1_P1_v4_Q780 On-station Time: 1450 – 2150Z **If Green conditions exist

Flyority 2

Collection Area: University of Kansas Field Statoin (UKFS) Flight Plan Name: D06_UKFS_R1_P1_v3_Q780 On-station Time: 1450 – 2150Z

Crew: Elissa Barris (Lidar), Mike Wussow (NIS), John Adler (GPS/Ground)