

May 24, 2019 Payload 3 Daily Flight Report



Date: 2019-05-24

Flight Campaign ID: 2019_P3C1

Airport, FBO ID, City: Topeka Regional Airport (KFOE) - Topeka, KS

Domain: 06

Sites Flown: None Days left in Domain: 3

Report Author: John Adler

Flight Crew: John Adler , Elissa Barris Flight Hours: 00:00

Ground/GPS: Michael Wussow **Hours until maintenance**: 42.82

Pilots: Gina Moore, Stephen Brawders

Additional Personnel: none


GPS Instruments: 03 - FBO_KFOE, 00 - AOP_UKFS

Summary The rain squalls continue to fall upon Topeka and its surrounds. No flights were attempted.

Concerns None.

Comments The HotelKit was brought up to date with extraction of previous flights; shipping out RAID tomorrow. Twin Otter pilot Jeff Quintanilla to arrive tomorrow.

Pictures The bad weather takes direct aim at the Topeka area!



Cumulative Domain Coverage

KONZ_KONA

1	2	3	4	5	6	7	8	9	10	11	12	13	14	15	16	17	18	19	20
21	22	23	24	25	26	27	28	29	30	31	32	33	34	35	36	37	38		

Flown: 100% (38/38) Green: 0% (0/38) Yellow: 50% (19/38) Red: 53% (20/38)

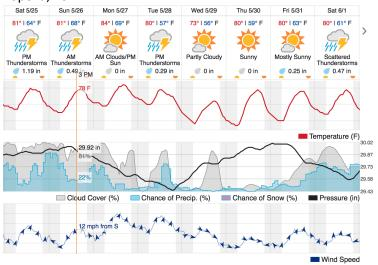
UKFS

	1	2	3	4	5	6	7	8	9	10	11	12	13	14	15	16	17	18	19	20
	21	22	23	24	25	26														

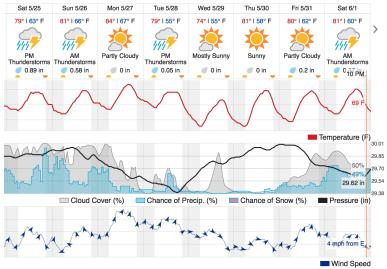
Flown: 50% (13/26) Green: 0% (0/26) Yellow: 0% (0/26) Red: 50% (13/26)

Weather Forecast

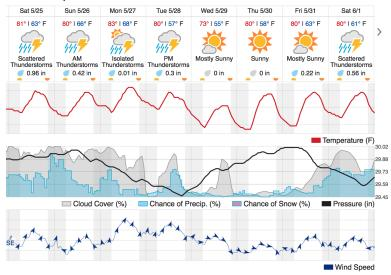
Topeka, KS



Manhattan, KS



Lawrence, KS



Flight Collection Plan for 25 May 2019

Flyority 1

Collection Area: Konza Prairie Biological Station (KONZ) – Konza Agricultural Site (KONA)

Flight Plan Name: D06_KONZ_KONA_C1_P1_v4_Q780

On-station Time: 1450 - 2200Z **If Green conditions exist

Flyority 2

Collection Area: University of Kansas Field Statoin (UKFS)

Flight Plan Name: D06_UKFS_R1_P1_v3_Q780

On-station Time: 1440 - 2150Z

Crew: Mike Wussow (Lidar), John Adler (NIS), Elissa Barris (GPS/Ground)