

July 13, 2019 Payload 1 Daily Flight Report



Date: 2019-07-13

Flight Campaign ID: 2019_P1C1

Airport, FBO ID, City: Forbes Field, KFOE, Topeka, Kansas

Domain: 06

Sites Flown: KONA, KONZ Days left in Domain: 4

Report Author: Abe Morrison

Flight Crew: Nick Marusich, Abe Morrison Flight Hours: 1:48

Ground/GPS: N/A Hours until maintenance: 104.77

Pilots: Chad Evans, David Little

Additional Personnel:

GPS Instruments: GPS-5 (GFBO), U-KSU1

Summary

The crew flew to the collection area under partly cloudy sky conditions this morning. Shortly after arrival and beginning collections, some pesky low cumulus clouds started to develop. After a few eye safety cutoffs because of clouds below our survey altitude, the crew decided to call it a day. They collected 5 lines and a cross strip under "red" sky conditions.

Concerns

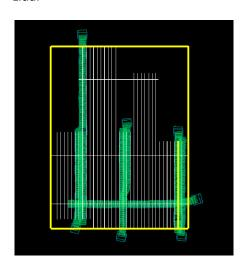
• Docgen.exe does not generate daily reports.

Comments

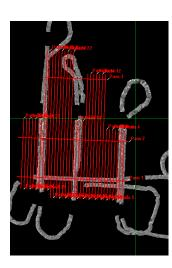
• Nick Marusich will depart tomorrow morning and John Adler will arrive later in the day to replace him.

Flight Screenshots

Lidar



NIS



Cumulative Domain Coverage

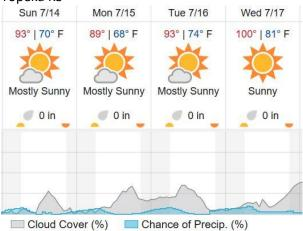
KONZ KONA

_																				
	1	2	3	4	5	6	7	8	9	10	11	12	13	14	15	16	17	18	19	20
	21	22	23	24	25	26	27	28	29	30	31	32	33	34	35	36	37	38		

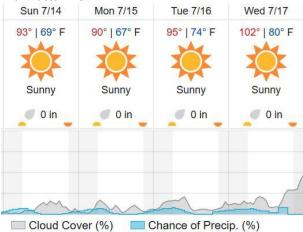
Flown: 52% (19/38) Green: 52% (19/38) Yellow: 0% (0/38) Red: 0% (0/38)

Weather

Topeka KS



Manhattan KS



Flight Collection Plan for 14 July 2019

No Flights Planned. Crew Rotation Day

Flight Collection Plan for 15 July 2019

Flyority 1

Collection Area: Konza Prairie Biological Station (KONZ) – Konza Agricultural Site (KONA)

Flight Plan Name: D06_KONZ_KONA_C1_P1_v3 On-station Time: 1450 – 2210Z / 9:50-5:10 L

Crew: Abe Morrison (lidar), John Adler (NIS)