

## July 16, 2019 Payload 1 Daily Flight Report



Date: 2019-07-16

Flight Campaign ID: 2019\_P1C1

Airport, FBO ID, City: Forbes Field, KFOE, Topeka, Kansas

Domain: 06

Sites Flown: KONZ, KONA Days left in Domain: 1

Report Author: John Adler

Flight Crew: John Adler, Mitch Haynes Flight Hours: 2:28

Ground/GPS: N/A Hours until maintenance: 100.7

**Pilots**: Chad Evans, David Little **Additional Personnel**: none

GPS Instruments: GPS-5 (GFBO), U-KSU1

### Summary

The nominal runway was flown, then the rest of the KONZ\_KONA lines were flown under Yellow and Red conditions.

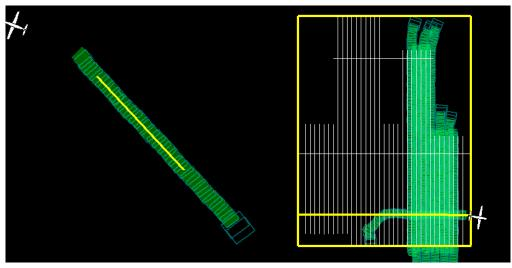
#### **Concerns**

None.

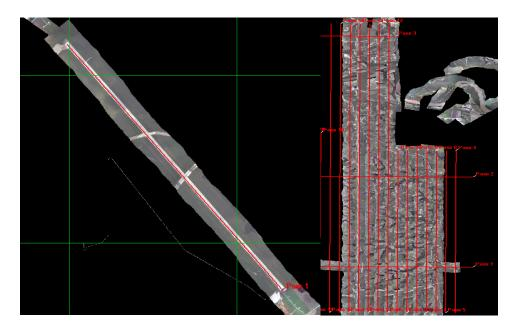
#### Comments

Mercury Lamp data was collected after the mission flight.

## **Flight Screenshots**



Lidar: Nominal Runway Lidar: KONZ\_KONA



NIS: Nominal Runway

NIS: KONZ\_KONA

## **Cumulative Domain Coverage**

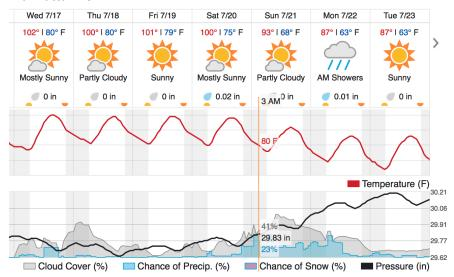
## KONZ\_KONA

																	18	20
21	22	23	24	25	26	27	28	29	30	31	32	33	34	35	36	37	38	

Flown: 95% (36/38) Green: 50% (19/38) Yellow: 16% (6/38) Red: 29% (11/38)

### Weather

#### Manhattan KS



# Flight Collection Plan for 17 July 2019 Flyority 1

To be flown only if Green conditions exist.

Collection Area: Konza Prairie Biological Station (KONZ) – Konza Agricultural Site (KONA)

Flight Plan Name: D06\_KONZ\_KONA\_C1\_P1\_v3 On-station Time: 1450 – 2210Z / 9:50-5:10 L

Crew: Mitch Haynes (lidar), John Adler (NIS)

# Flight Collection Plan for 18 July 2019

Transit to Bozeman, MT