

Payload 2 Daily Flight Report



Date: 2020-06-19 Flight Campaign ID: P2C1 Airport, FBO ID, City: Bismarck Municipal Airport (KBIS) - Bismarck, ND

Domain: 09 (Northern Plains) Sites Flown: None Days left in Domain: 13

Report Author: Michael Wussow Lidar Operators: Michael Wussow Spectrometer Operators: Robb Walker Pilots: Stephen Brawders, Will Matthews GPS Instruments: None

Flight Hours: 1:02 Hours until maintenance: 90.37

Summary

The P2 hit the ground this morning with clear skies and a favorable forecast. During takeoff, low cumulus clouds developed in a matter of minutes at NOGP just prior to 40° sun angle. Not to be sent back immediately, the WOOD and DCFS box was visited only to find low cumulus building there as well, thwarting any collection efforts. The clouds stuck around and no data was able to be collected today. The good news is that systems are working top notch and the pilots are happy they got to fly, even if only for one hour.

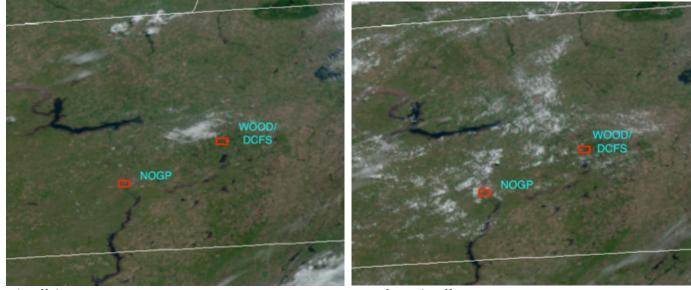
Concerns

None

Comments

None

Pictures:



Takeoff decision time

Just after takeoff

Cumulative Domain Coverage

Estimated Cloud Cover Key

Green:	Yellow:	Red:
0-10%	11-50%	>50%

D09 | N09A (D09 Nominal Runway)

1 Flown: 100% (1/1) Green: 0% (0/1) Yellow: 0% (0/1) Red: 100% (1/1)

D09 | NOGP (Northern Great Plains)

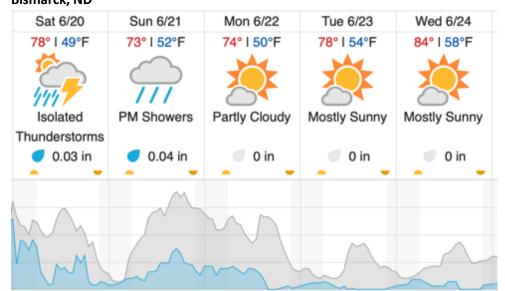
		· · ·																	
1	2	3	4	5	6	7	8	9	10	11	12	13	14	15	16	17	18	19	20
21	22	23	24	25	26														
Flown Green Yellow Red:	: 0% v: 0%	(0/26) (0/26																	

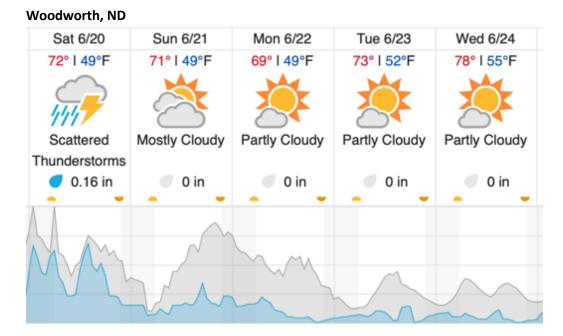
D09 WOOD_DCFS (Woodworth and Dakota Coteau Field School)

	1	2	3	4	5	6	7	8	9	10	11	12	13	14	15	16	17	18	19	20
ſ	21	22	23	24	25	26	27	28	29	30	31	32	33	34	35	36	37	38	39	40
ſ	41	42	43	44	45	46	47	48	49	50	51	52	53	54						

Flown: 24% (13/54) Green: 0% (0/54) Yellow: 0% (0/54) Red: 24% (13/54)

Weather Forecast Bismarck, ND





Flight Collection Plan for 20-21 June 2020 Flyority 1

Collection Area: Northern Great Plains (NOGP) Flight Plan Name: D09_NOGP_R2_P1_v1.pln On-station Time: 1010 – 1720 Local / 1510 – 2220 UTC Flyority 2

Collection Area: Woodworth (WOOD) – Dakota Coteau Field School (DCFS) Flight Plan Name: D09_WOOD_DCFS_C1_P1_v3.pln On-station Time: 1000 – 1720 Local / 1500 – 2220 UTC