

# Payload 3 Daily Flight Report



Date: 2020-06-27

Flight Campaign ID: P3C1

Airport, FBO ID, City: Boulder Municipal Airport (KBDU) - Boulder, CO

Domain: 10 (Central Plains)

Sites Flown: RMNP\_P1 (Rocky Mountain National Park Priority 1)

Days left in Domain: 9

Report Author: Elissa Barris

**Lidar Operators**: Elissa Barris **Flight Hours:** 1:17

Spectrometer Operators: Cameron Chapman Hours until maintenance: 90.83

**Pilots**: Justin Eddington, Lane Taylor **GPS Instruments**: 03 - RMNP, AOP\_KBDU

**Ground Crew**: Mitch Haynes

#### **Summary**

A brief period of cloud-free skies over Rocky Mountain National Park this morning allowed for the successful collection of four priority lines in green conditions.

#### **Concerns**

None

#### **Comments**

Mitch returned to CPER to retrieve the temporary GPS station that was setup as a backup. The equipment ended up being redundant since the permanent station was verified to be functional; however it had been disturbed by resident cattle and will need to be inspected for damage.

#### **Daily Coverage**

**Estimated Cloud Cover Key** 

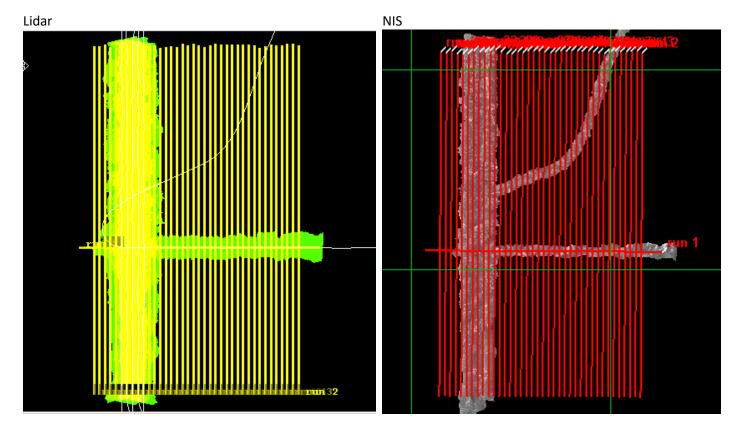
Green:	Yellow:	Red:
0-10%	11-50%	>50%

### D10|RMNP\_P1

Line #	30	31	32	33	34
Lidar	✓	✓	✓	✓	✓
Spectrometer	✓	✓	✓	✓	✓
Camera	<b>√</b>	✓	<b>√</b>	✓	<b>√</b>
Cloud Cover					

Total number of lines flown: 5

# Flight Screenshots



# **Pictures**



13er Mount Meeker and 14er Long's Peak, just west of the RMNP tower airshed.

#### **Cumulative Domain Coverage**

# D10 | ARIK (Arikaree River )

1															16	17	18	19	20
21	22	23	24	25	26	27	28	29	30	31	32	33	34	35					

Flown: 97% (34/35) Green: 31% (11/35) Yellow: 46% (16/35) Red: 20% (7/35)

D10 | CPER (Central Plains Ecological Range)

			_ \																	
	1	2	3	4	5	6	7	8	9	10	11	12	13	14	15	16	17	18	19	20
2	21	22	23	24	25	26	27	28												

Flown: 100% (28/28) Green: 100% (28/28) Yellow: 0% (0/28) Red: 0% (0/28)

### D10 RMNP P1 (Rocky Mountain National Park Priority 1)

			, -	- /				-			<u>, ,                                  </u>								
1	2	3	4	5	6	7	8	9	10	11	12	13	14	15	16	17	18	19	20
21	22	23	24	25	26	27	28	29	30	31	32	33	34	35	36	37	38	39	

Flown: 15% (6/39) Green: 15% (6/39) Yellow: 0% (0/39) Red: 0% (0/39)

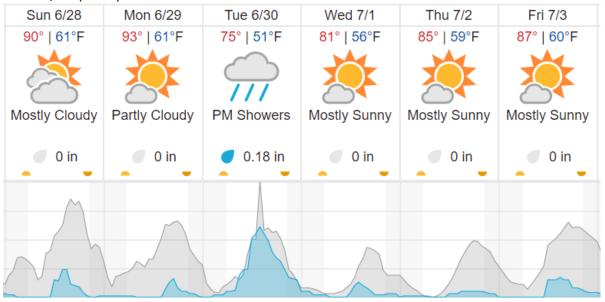
# D10 | RMNP\_P2 (Rocky Mountain National Park Priority 2)

			, -	- /				-			<u>, ,                                   </u>								
40	41	42	43	44	45	46	47	48	49	50	51	52	53	54	55	56	57	58	59
60	61	62	63	64															

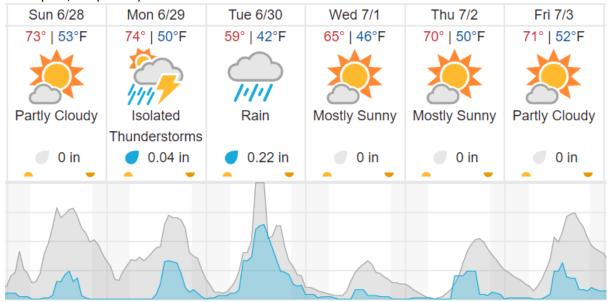
Flown: 0% (0/25) Green: 0% (0/25) Yellow: 0% (0/25) Red: 0% (0/25)

#### **Weather Forecast**

#### Boulder, CO (KBDU)



# Allenspark, CO (RMNP)



# Moab, UT (MOAB)

Sun 6/28	Mon 6/29	Tue 6/30	Wed 7/1	Thu 7/2	Fri 7/3
97°   75°F	88°   59°F	83°   58°F	90°   63°F	94°   66°F	94°   67°F
=	$\equiv$				
Partly	Partly	Mostly Sunny	Sunny	Sunny	Mostly Sunny
Cloudy/Wind	Cloudy/Wind				
0 in	0 in	0 in	0 in	0 in	0 in

# Flight Collection Plan for 28 June 2020

Cloud Cover (%)

Flyority 1

Collection Area: Rocky Mountain National Park (RMNP)

Chance of Precip. (%)

Flight Plan Name: D10\_RMNP\_R2\_P1\_v2\_Q780

On-Station Time: 15:20 UTC / 09:20L

Flyority 2

Collection Area: Moab (MOAB) – Moab, UT Flight Plan Name: D13\_MOAB\_R1\_P1\_v3\_Q780

On-Station Time: 15:30 UTC / 09:30L

Flight Crew: Cameron Chapman (Lidar), Mitch Haynes (NIS), Elissa Barris (Ground)

# Flight Collection Plan for 29 June 2020

Flyorities: Same as previous day

Flight Crew: Mitch Haynes (Lidar), Elissa Barris (NIS), Cameron Chapman (Ground)