

# Payload 2 Daily Flight Report



Date: 2020-07-06

Flight Campaign ID: P2C1

Airport, FBO ID, City: Bozeman Yellowstone International Airport (KBZN) - Belgrade, MT

**Domain**: 12 (Northern Rockies)

Sites Flown: YELL (Yellowstone Northern Range), N12A (D12 Nominal Runway)

Days left in Domain: 11

**Report Author**: Ivana Vu

**Lidar Operators**: Ivana Vu **Flight Hours**: 02:08

**Spectrometer Operators**: John Adler **Hours until maintenance**: 61.62

**Pilots**: Will Matthews, Chad Evans **GPS Instruments**: 04 - AOP\_KBZN, U-MAWY, U-P720

# **Summary**

Crew started collecting data over the airshed priority lines at YELL until clouds began to form, then moved to the western side of the box until getting clouded out there as well. Seven lines were collected in "green" conditions.

### **Concerns**

Hotel Kit is having connectivity issues and wifi card will be changed when the Payload returns to Boulder. MIFI Jetpack will be used as a backup if necessary.

#### **Comments**

- Nominal Runway completed for D12
- Flight 2020070214 extraction troubleshooting will continue tomorrow morning

# **Daily Coverage**

**Estimated Cloud Cover Key** 

Green:	Yellow:	Red:
0-10%	11-50%	>50%

### D12 | YELL

Line #	1	49	50	51	52	69	70	71
Lidar	<b>√</b>	<b>✓</b>						
Spectrometer	✓	✓	✓	✓	✓	✓	✓	✓
Camera	✓	✓	✓	✓	✓	✓	✓	<b>√</b>
Cloud Cover								


Total number of lines flown: 8

### D12 | N12A


J	
Line #	1
Lidar	✓
Spectrometer	✓
Camera	✓
Cloud Cover	


Total number of lines flown: 1

# Flight Screenshots YELL









**Pictures** NEON's Yellowstone Northern Range site





# **Cumulative Domain Coverage**

# D12 | N12A (D12 Nominal Runway)

1

Flown: 100% (1/1) Green: 100% (1/1) Yellow: 0% (0/1) Red: 0% (0/1)

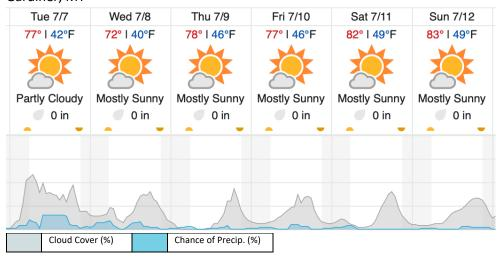
### D12 | YELL (Yellowstone Northern Range)

		1 = = ( 1 = 11 = 11 = 11 = 11 = 11 = 11																	
1	2	3	4	5	6	7	8	9	10	11	12	13	14	15	16	17	18	19	20
21	22	23	24	25	26	27	28	29	30	31	32	33	34	35	36	37	38	39	40
41	42	43	44	45	46	47	48	49	50	51	52	53	54	55	56	57	58	59	60
61	62	63	64	65	66	67	68	69	70	71	72	73	74	75	76	77	78	79	80
81	82	83	84	85															

Flown: 28% (24/85) Green: 14% (12/85) Yellow: 14% (12/85) Red: 0% (0/85)

### **Weather Forecast**

# Gardiner, MT



# Flight Collection Plan for 6-17 July 2020

Flyority 1

Collection Area: Yellowstone Northern Range (YELL)
Flight Plan Name: D12\_YELL\_C1\_P1\_v4\_650AGL\_Max.pln
On-station Time: 0950 – 1700 Local / 1550 – 2300 UTC

Crew: John Adler and Ivana Vu