

# Payload 3 Daily Flight Report



Date: 2020-07-08 Flight Campaign ID: P3C1 Airport, FBO ID, City: Topeka Regional Airport (KFOE) - Topeka, KS

Domain: 06 (Prairie Peninsula) Sites Flown: KONZ\_KONA (Konza Prairie Biological Station and Relocatable Agricultural Site) Days left in Domain: 9

Report Author: Elissa Barris Lidar Operators: Elissa Barris Spectrometer Operators: Mitch Haynes Pilots: Justin Eddington, Micah Hoogeveen GPS Instruments: 06 - FBO KFOE, U-KSU1

Flight Hours: 01:50 Hours until maintenance: 71.35

#### Summary

Clear early morning skies quickly gave way to haze, cirrus, and cumulus. Nevertheless conditions permitted the initial collection of non-priority lines at KONZ/KONA under yellow cloud cover.

### Concerns

The first QA attempt of yesterday's data failed (Mission ID 2020070714). In order to extract today's data, the QA re-run is being attempted simultaneously.

#### **Comments**

Due to inability to communicate with the KONA tower this morning, no sky condition snapshots were taken during today's flight.

### **Daily Coverage**

**Estimated Cloud Cover Key** 


Green:	Yellow:	Red:
0-10%	11-50%	>50%

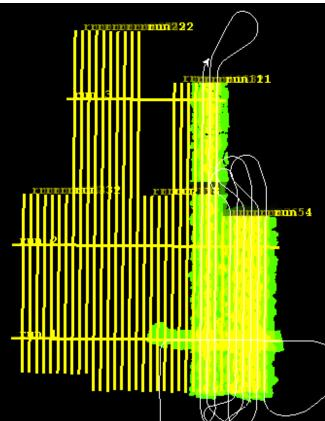
#### D06 KONZ\_KONA

Line #	4	5	6	7	8	9	11	12	13
Lidar	$\checkmark$								
Spectrometer	$\checkmark$								
Camera	$\checkmark$								
Cloud Cover									

Total number of lines flown: 9

# Flight Screenshots NIS





# Pictures



Morning haze over the Kansas River by the KONZ/KONA site.

#### **Cumulative Domain Coverage**

D06 KONZ KONA	(Konza Prairie Biological Station and Relocatable Agricultural Site)

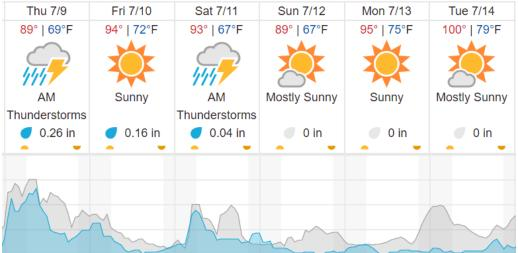
			_												-					
	1	2	3	4	5	6	7	8	9	10	11	12	13	14	15	16	17	18	19	20
2	21	22	23	24	25	26	27	28	29	30	31	32	33	34	35	36	37	38		
Flo	Flown: 34% (13/38)																			
Gr	een	: 5%	(2/38)																	
Ye	llow	ı: 29%	6 (11/3	38)																
Re	ed:	d: 0% (0/38)																		

# D06 | UKFS (University of Kansas Field Station )

1	2	3	4	5	6	7	8	9	10	11	12	13	14	15	16	17	18	19	20
21	22	23	24	25	26														
Flowr	n: 0%	(0/26)																	
Greer	n: 0%	(0/26)																	
Yellov	v: 0%	(0/26	)																
Red:	0% (0	/26)																	

### Weather Forecast

# Manhattan, KS (KONZ\_KONA)



#### Lawrence, KS (UKFS)

Lawrence, KJ (					
Thu 7/9	Fri 7/10	Sat 7/11	Sun 7/12	Mon 7/13	Tue 7/14
<mark>88°</mark>   69°F	94°   72°F	93°   68°F	90°   67°F	94°   75°F	98°   78°F
1111		1117			
Scattered	Sunny	AM	Sunny	Sunny	Mostly Sunny
Thunderstorms		Thunderstorms			
🥑 0.48 in	🖉 0 in	🥑 0.03 in	🖉 0 in	🔵 0 in	🖉 0 in
M	1				
Cloud Cove	er (%)	Chance of Precip. (%)			

## Flight Collection Plan for 9 July 2020

### Flyority 1

Collection Area: Konza Prairie Biological Station (KONZ) – Konza Agricultural Site (KONA) Flight Plan Name: D06\_KONZ\_KONA\_C1\_P1\_v4\_Q780 On-station Time: 0950 L / 1450 UTC

### Flyority 2

Collection Area: University of Kansas Field Station (UKFS) Flight Plan Name: D06\_UKFS\_R1\_P1\_v3\_Q780 On-station Time: 0950 L / 1450 UTC

Crew: Mitch Haynes (Lidar), Elissa Barris (NIS/GPS)