

## Payload 2 Daily Flight Report



Date: 2020-08-01

Flight Campaign ID: P2C1

Airport, FBO ID, City: Boulder Municipal Airport (KBDU) - Boulder, CO

**Domain**: 13 (Southern Rockies & Colorado Plateau)

Sites Flown: NIWO (Niwot Ridge Mountain Research Station)

Days left in Domain: 10

Report Author: John Adler

**Lidar Operators**: John Adler **Flight Hours**: 01:47

**Spectrometer Operators**: Michael Wussow Hours until maintenance: 32.45

Pilots: Chad Evans, Stephen Brawders GPS Instruments: 05 - NIWO, AOP\_KBDU

Ground Crew: Robb Walker

### Summary

Clear skies for the morning enabled us to collect data over 9 lines under Green conditions.

### **Concerns**

None.

### **Comments**

None.

## **Daily Coverage**

### **Estimated Cloud Cover Key**


Green:	Yellow:	Red:
0-10%	11-50%	>50%

## D13|NIWO


Line #	20	21	22	23	24	25	26	27	28
Lidar	<b>✓</b>	<b>✓</b>	<b>✓</b>	✓	<b>✓</b>	<b>✓</b>	<b>✓</b>	<b>✓</b>	<b>\</b>
Spectrometer	✓	✓	✓	✓	✓	✓	✓	✓	<b>√</b>
Camera	✓	<b>√</b>	<b>√</b>	<b>√</b>	<b>√</b>	✓	✓	<b>√</b>	<b>√</b>
Cloud Cover									

Total number of lines flown: 9

**Flight Screenshots** 



## **Pictures**



## **Cumulative Domain Coverage**

D13 | NIWO (Niwot Ridge Mountain Research Station)

		_ \																	
1	2	3	4	5	6	7	8	9	10	11	12	13	14	15	16	17	18	19	20
21	22	23	24	25	26	27	28	29	30	31	32	33	34	35	36	37	38	39	40
41	42	43	44	45	46	47	48	49	50	51	52								

Flown: 73% (38/52) Green: 73% (38/52) Yellow: 0% (0/52) Red: 0% (0/52)

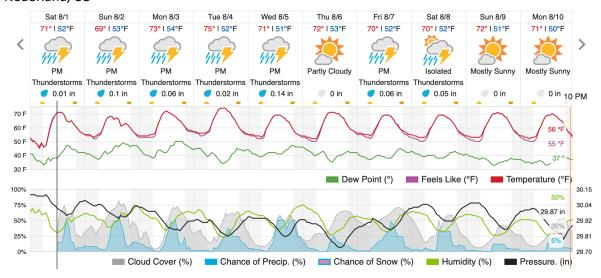
# D13|WLOU (West St. Louis Creek)

1 2 3 4 5 6 7 8 9 10 11 12 13 14
----------------------------------

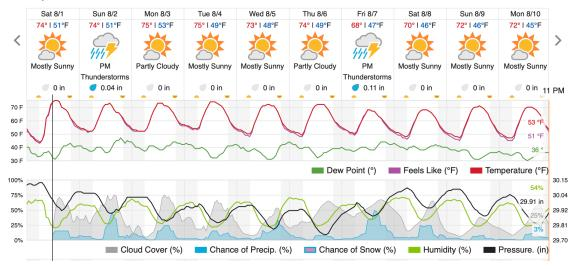
Flown: 100% (14/14) Green: 57% (8/14) Yellow: 43% (6/14) Red: 0% (0/14)

#### **Weather Forecast**

### Nederland, CO



### Fraser, CO



## Flight Collection Plan for 02 August 2020

### Flyority 1

Collection Area: Niwot Ridge Mountain Research Station (NIWO), Lines 5-28

Flight Plan Name: D13\_NIWO\_C1\_P1\_v4.pln

On-station Time: 0940 - 1640 Local / 1540 - 2240 UTC

Flyority 2

Collection Area: West St Louis Creek (WLOU), Lines 10-14 if conditions are "green"

Flight Plan Name: D13 WLOU A1 P1 v1.pln

On-station Time: 0950 – 1640 Local / 1550 – 2240 UTC Crew Members: Mike (Lidar), John (NIS), Robb (Ground)

## Flight Collection Plan for 03 August 2020

Flyority: Same as Previous Day

Crew Members: John (Lidar), Mike (NIS), Robb (Ground)