


# Payload 3 Daily Flight Report



Date: 2021-04-21

Flight Campaign ID: P3C1

Airport, FBO ID, City: Tuscaloosa Regional Airport (KTCL) - Tuscaloosa, AL

Aircraft: N615AR

Domain: 08 (Ozarks Complex)

Sites Flown: None

Days left in Domain: 18

**Report Author**: Abe Morrison **Lidar Operators**: Abe Morrison

Lidar Operators: Abe Morrison Flight Hours: 00:00

Spectrometer Operators: Cameron Chapman Hours until maintenance: 72.85

Pilots: Stephen Brawders, Vince Maarschalkerweerd

#### Summary

Overcast skies in the region today prevented any collection flights. There are some promising forecast days coming up.

#### **Concerns**

- GPS 9's cellular modem was fixed today and is now working properly. It will be redeployed to the FBO GPS site.
- A replacement solar panel was shipped today for the inoperable one and will be deployed to GPS 9 tomorrow.

#### **Comments**

RAID 02 was reshipped today

## **Daily Coverage**

**Estimated Cloud Cover Kev** 

Green:	Yellow:	Red:				
0-10%	11-50%	>50%				

## **Flight Screenshots**

None

# **Cumulative Domain Coverage**

# D08 | DELA (Dead Lake )

1	2	3	4	5	6	7	8	9	10	11	12	13	14	15	16	17	18	19	20
21	22	23	24	25	26														

Flown: 0% (0/26) Green: 0% (0/26) Yellow: 0% (0/26) Red: 0% (0/26)

## D08 | LENO (Lenoir Landing)

		, ,			·o /														
1	2	3	4	5	6	7	8	9	10	11	12	13	14	15	16	17	18	19	20
21	22	23	24	25	26														

Flown: 0% (0/26) Green: 0% (0/26) Yellow: 0% (0/26) Red: 0% (0/26)

# D08 | N08A (D08 Nominal Runway)

1

Flown: 0% (0/1) Green: 0% (0/1) Yellow: 0% (0/1) Red: 0% (0/1)

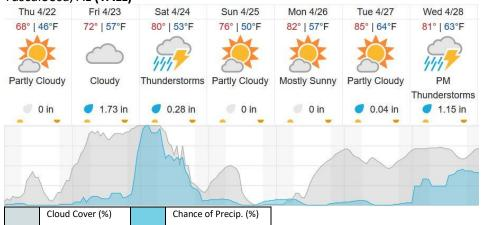
# D08 | TALL (Talladega National Forest )

		•																	
1	2	3	4	5	6	7	8	9	10	11	12	13	14	15	16	17	18	19	20
21	22	23	24	25	26														

Flown: 0% (0/26) Green: 0% (0/26) Yellow: 0% (0/26) Red: 0% (0/26)

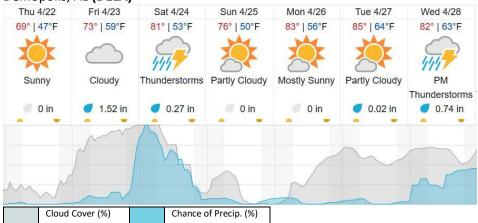
### **Weather Forecast**

Tuscaloosa, AL (TALL)



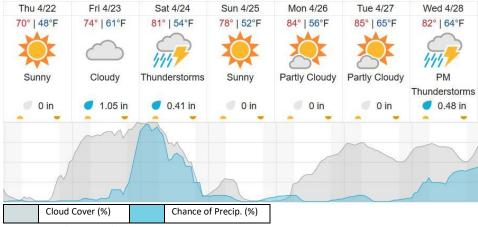
source: wunderground.com

Demopolis, AL (DELA)



source: wunderground.com

### Coffeeville, AL (LENO)



source: wunderground.com

# Flight Collection Plan for 22 April 2021

Flyority 1

Collection Area: Talladega National Forest (TALL) Flight Plan Name: D08\_TALL\_C1\_P1\_v2\_Q780

On-station Time: 1430 UTC / 0930 L

Flyority 2

Collection Area: Dead Lake (DELA) – Priority 1 Flight Box

Flight Plan Name: D08\_DELA\_R1\_P1\_v2\_Q780

On-station Time: 1430 UTC / 0930 L

Flyority 3

Collection Area: Dead Lake (DELA) – Priority 2 Flight Box

Flight Plan Name: D08\_DELA\_R1\_P2\_v2\_Q780

On-station Time: 1430 UTC / 0930 L

Flyority 4

Collection Area: Lenoir Landing (LENO)

Flight Plan Name: D08\_LENO\_R2\_P1\_v2\_Q780

On-station Time: 1430 UTC / 0930 L

Flight Crew: Abe, Cam