


## Payload 3 Daily Flight Report



Date: 2021-04-28

Flight Campaign ID: P3C1

Airport, FBO ID, City: Tuscaloosa Regional Airport (KTCL) - Tuscaloosa, AL

Aircraft: N615AR

Domain: 08 (Ozarks Complex)

Sites Flown: None Days left in Domain: 11

Report Author: Cameron Chapman Lidar Operators: Cameron Chapman

**Spectrometer Operators**: Abe Morrison **Hours until maintenance**: 65.08

Pilots: Stephen Brawders, Vince Maarschalkerweerd

#### **Summary**

Overcast skies and low cumulus clouds across the region prevented any flight attempt today. The crew shifted focus and conducted D08 GPS validation point collection. We trudged through the rugged backwoods of the Talladega National forest and collected the remaining validation points.

Flight Hours: 00:00

#### **Concerns**

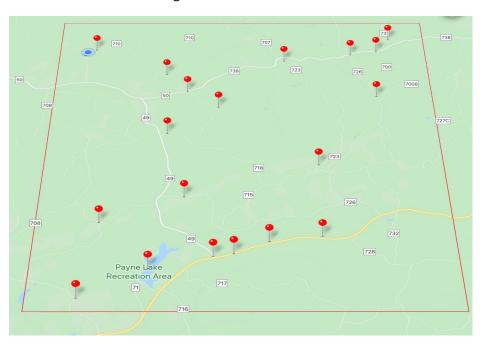
None

#### **Comments**


- -Completed GPS validation points at TALL.
- -GPS 09 was redeployed at the airport after a few repairs.
- The Twin Otter completed minor maintenance this morning.

#### **Pictures:**

Screenshot of TALL GPS validation Points



Driving through the rugged backwoods of TALL looking for open spaces for GPS Validation points



### **Cumulative Domain Coverage**

### D08 | DELA (Dead Lake )

		•		,															
1	2	3	4	5	6	7	8	9	10	11	12	13	14	15	16	17	18	19	20
21	22	23	24	25	26		•	•	•	•		•	•			•		•	

Flown: 0% (0/26) Green: 0% (0/26) Yellow: 0% (0/26) Red: 0% (0/26)

## D08 | LENO (Lenoir Landing)

Dee   Letter   Latter   Latter   6																			
1	2	3	4	5	6	7	8	9	10	11	12	13	14	15	16	17	18	19	20
21	22	23	24	25	26			•			•	•	•	•		•			

Flown: 62% (16/26) Green: 54% (14/26) Yellow: 8% (2/26) Red: 0% (0/26)

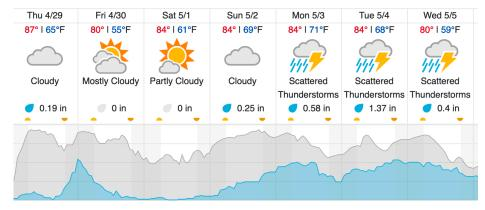
# D08 | TALL (Talladega National Forest )

1	2	3	4	5	6	7	8	9	10	11	12	13	14	15	16	17	18	19	20
21	22	23	24	25	26														

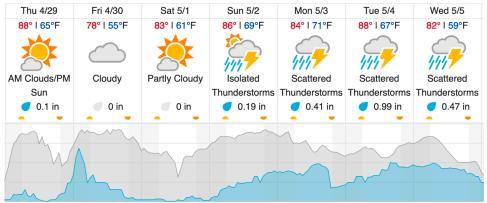
Flown: 100% (26/26) Green: 0% (0/26) Yellow: 0% (0/26) Red: 100% (26/26)

### **Weather Forecast**

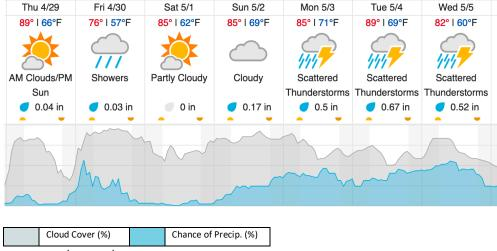
### Tuscaloosa, AL (TALL)



# Demopolis, AL (DELA)



## Coffeeville, AL (LENO)



source: wunderground.com

# Flight Collection Plan for 29 April 2021

Flyority 1

Collection Area: Talladega National Forest (TALL) Flight Plan Name: D08\_TALL\_C1\_P1\_v2\_Q780

On-station Time: 1430 UTC / 0930 L

Flyority 2

Collection Area: Dead Lake (DELA) – Priority 1 Flight Box

Flight Plan Name: D08\_DELA\_R1\_P1\_v2\_Q780

On-station Time: 1430 UTC / 0930 L

Flyority 3

Collection Area: Dead Lake (DELA) – Priority 2 Flight Box

Flight Plan Name: D08\_DELA\_R1\_P2\_v2\_Q780

On-station Time: 1430 UTC / 0930 L

Flyority 4

Collection Area: Lenoir Landing (LENO)

Flight Plan Name: D08\_LENO\_R2\_P1\_v2\_Q780

On-station Time: 1430 UTC / 0930 L

Flight Crew: Cam, Ab