


Payload 3 Daily Flight Report



Date: 2021-04-30 Flight Campaign ID: P3C1 Airport, FBO ID, City: Tuscaloosa Regional Airport (KTCL) - Tuscaloosa, AL Aircraft: N615AR

Domain: 08 (Ozarks Complex) Sites Flown: None Days left in Domain: 09

Report Author: Cameron Chapman Lidar Operators: Cameron Chapman Spectrometer Operators: Abe Morrison Pilots: Stephen Brawders, Vince Maarschalkerweerd

Flight Hours: 00:00 Hours until maintenance: 65.08

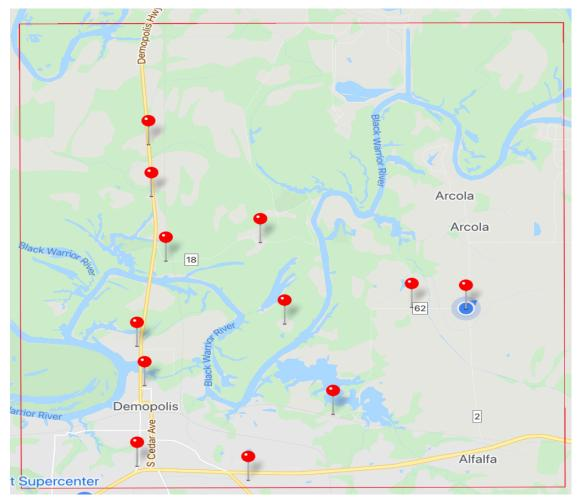
Summary

Overcast skies and low clouds throughout the day across the region. No flights were attempted. The crew conducted GPS ground control validation points at DELA today. We were able to collect 12 points prior to sunset.

Concerns None

Comments None

Screenshot: DELA GPS ground control point screenshot



Picture:



We found an amazing field to collect a GPS control point near the DELA tower! (Pic by Abe)

Cumulative Domain Coverage

D08 | DELA (Dead Lake)

				/															
1	2	3	4	5	6	7	8	9	10	11	12	13	14	15	16	17	18	19	20
21	22	23	24	25	26														
Flown Green Yellov Red:	i: 0% v: 0%	(0/26) (0/26																	

D08|LENO (Lenoir Landing)

1	2	3	4	5	6	7	8	9	10	11	12	13	14	15	16	17	18	19	20
21	22	23	24	25	26														
Flown	: 62%	6 (16/2	6)			-													
Green																			
Yellow)																
Red:	0% (0,	/26)																	

D08|TALL (Talladega National Forest)

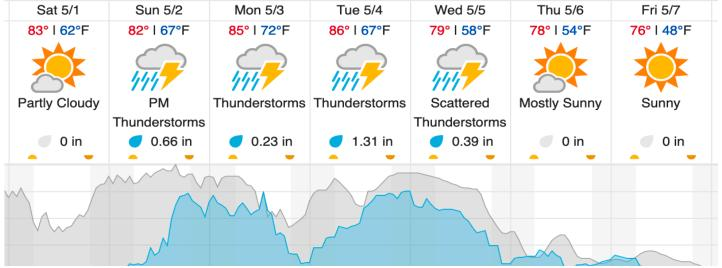
1	2	3	4	5	6	7	8	9	10	11	12	13	14	15	16	17	18	19	20
21	22	23	24	25	26														
Flown	: 100%	6 (26/2	26)																
Green	: 0%	(0/26))																
Yellov	Yellow: 0% (0/26)																		
Red: 1	.00% (26/26)																

Weather Forecast

Tuscaloosa, AL (TALL)

Sat 5/1	Sun 5/2	Mon 5/3	Tue 5/4	Wed 5/5	Thu 5/6	Fri 5/7
<mark>84° 63°</mark> F	<mark>81° 67°</mark> F	86° 72°F	<mark>84° 66°</mark> F	<mark>80° 57°</mark> F	77° 54°F	75° 47°F
		1111	1111	1111	*	*
Partly Cloudy	PM Rain	Thunderstorms	Thunderstorms	Thunderstorms	Partly Cloudy	Partly Cloudy
0 in	🥑 0.84 in	🥑 0.29 in	🥑 1.33 in	🥑 0.17 in	0 in	🛛 0 in
		M				

Demopolis, AL (DELA)



Coffeeville, AL (LENO)

Sat 5/1	Sun 5/2	Mon 5/3	Tue 5/4	Wed 5/5	Thu 5/6	Fri 5/7
85° 63°F	83° 68°F	85° 72°F	<mark>89° 69°</mark> F	79° 60°F	<mark>81° 56°</mark> F	77° 49°F
*						
Partly Cloudy	PM	Thunderstorms	Thunderstorms	Thunderstorms	Mostly Sunny	Sunny
	Thunderstorms					
🖉 0 in	🥑 0.59 in	🥑 0.24 in	🥑 0.91 in	🥑 0.69 in	0 in	🖉 0 in
		wh				
Cloud Cover (%) Chance of	Precip. (%) SOURCE	e: wunderground.cor	n		

Flight Collection Plan for 01 May 2021

Flyority 1 Collection Area: Talladega National Forest (TALL) Flight Plan Name: D08_TALL_C1_P1_v2_Q780 On-station Time: 1430 UTC / 0930 L

Flyority 2 Collection Area: Dead Lake (DELA) – Priority 1 Flight Box Flight Plan Name: D08_DELA_R1_P1_v2_Q780 On-station Time: 1430 UTC / 0930 L

Flyority 3 Collection Area: Dead Lake (DELA) – Priority 2 Flight Box Flight Plan Name: D08_DELA_R1_P2_v2_Q780 On-station Time: 1430 UTC / 0930 L

Flyority 4 Collection Area: Lenoir Landing (LENO) Flight Plan Name: D08_LENO_R2_P1_v2_Q780 On-station Time: 1430 UTC / 0930 L

Flight Crew: Cameron Chapman, Abraham Reese Morrison