
ARADO ANE OBSERVALIO

Payload 3 Daily Flight Report



Date: 2021-05-01

Flight Campaign ID: P3C1

Airport, FBO ID, City: Tuscaloosa Regional Airport (KTCL) - Tuscaloosa, AL

Aircraft: N615AR

Domain: 08 (Ozarks Complex)

Sites Flown: None Days left in Domain: 08

Report Author: Abe Morrison **Lidar Operators**: Abe Morrison

Spectrometer Operators: Cameron Chapman Hours until maintenance: 65.08

Pilots: Stephen Brawders, Vince Maarschalkerweerd

Summary

Today "Red" sky conditions and several forecast good weather days later this week kept the crew on the ground, no flights were attempted. The crew finished collecting GPS ground control validation points at DELA today. 20 total points were collected for this flight box.

Flight Hours: 00:00

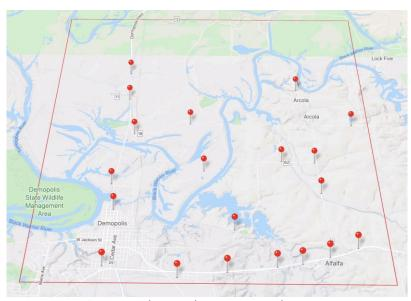
Concerns

None

Comments

None

Screenshot:



DELA GPS ground control point screenshot, 20 points.

Cumulative Domain Coverage

D08 | DELA (Dead Lake)

1	2	3	4	5	6	7	8	9	10	11	12	13	14	15	16	17	18	19	20
21	22	23	24	25	26														

Flown: 0% (0/26) Green: 0% (0/26) Yellow: 0% (0/26) Red: 0% (0/26)

D08 | LENO (Lenoir Landing)

200	200 22110 (2211011 201101116)																		
1	2	3	4	5	6	7	8	9	10	11	12	13	14	15	16	17	18	19	20
21	22	23	24	25	26														

Flown: 62% (16/26) Green: 54% (14/26) Yellow: 8% (2/26) Red: 0% (0/26)

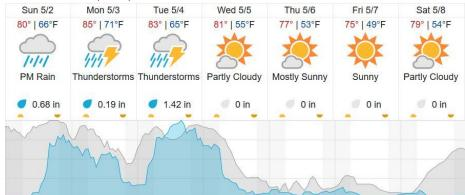
D08 | TALL (Talladega National Forest)

		•	U					,											
1	2	3	4	5	6	7	8	9	10	11	12	13	14	15	16	17	18	19	20
21	22	23	24	25	26														

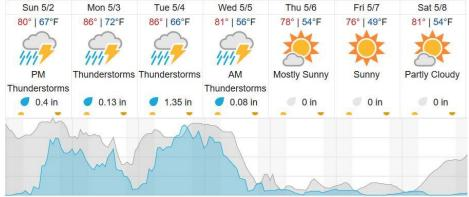
Flown: 100% (26/26) Green: 0% (0/26) Yellow: 0% (0/26) Red: 100% (26/26)

Weather Forecast

Tuscaloosa, AL (TALL)



Demopolis, AL (DELA)



Coffeeville, AL (LENO) Sun 5/2 Mon 5/3 Tue 5/4 Wed 5/5 Thu 5/6 Fri 5/7 Sat 5/8 79° | 68°F 85° | 72°F 86° | 66°F 79° | 58°F 80° | 55°F 78° | 50°F 82° | 55°F PM Scattered Thunderstorms Mostly Sunny Scattered Sunny Sunny Thunderstorms Thunderstorms Thunderstorms **0.66** in **0.11** in 0.38 in 0 in 0 in 0 in **1.19 in** source: wunderground.com Cloud Cover (%) Chance of Precip. (%)

Flight Collection Plan for 02 May 2021

Flyority 1

Collection Area: Talladega National Forest (TALL) Flight Plan Name: D08_TALL_C1_P1_v2_Q780

On-station Time: 1430 UTC / 0930 L

Flyority 2

Collection Area: Dead Lake (DELA) – Priority 1 Flight Box

Flight Plan Name: D08_DELA_R1_P1_v2_Q780

On-station Time: 1430 UTC / 0930 L

Flyority 3

Collection Area: Dead Lake (DELA) - Priority 2 Flight Box

Flight Plan Name: D08_DELA_R1_P2_v2_Q780

On-station Time: 1430 UTC / 0930 L

Flyority 4

Collection Area: Lenoir Landing (LENO)

Flight Plan Name: D08_LENO_R2_P1_v2_Q780

On-station Time: 1430 UTC / 0930 L

Flight Crew: Cameron Chapman, Abraham Morrison