


Payload 1 Daily Flight Report



Date: 2021-06-08

Flight Campaign ID: P1C2

Airport, FBO ID, City: Asheville Regional Airport (KAVL) - Fletcher, NC

Aircraft: N331AR

Domain: 07 (Appalachians & Cumberland Plateau)

Sites Flown: None Days left in Domain: 23

Report Author: John Adler **Lidar Operators**: John Adler

Spectrometer Operators: Michael Wussow Hours until maintenance: 73.60

Pilots: Paul Nunemann, Vince Maarschalkerweerd GPS Instruments: n/a

Summary: Continuing cloud cover precluded flights today.

Concerns: None.

Comments: Uploaded all the TDOT GPS station data to the Denver Data Center ECS. Note the TDOT website showing data availability is not always correct; it shows TN1A down, but we are able to get data files.

Flight Hours: 0.0

Photos

Views from the tower cameras today:



ORNL



GRSM

Cumulative Domain Coverage

D07 | GRSM_P1 (Great Smoky Mountains National Park Priority 1)

1	2	3	4	5	6	7	8	9	10	11	12	13	14	15	16	17	18	19	20
21	22	23	24	25	26	27	28	29	30	31	32	33	34	35	36	37	38	39	40
41	42	43	44	45	46	47	48	49	50	51	52	53	54	55	56	57	58	59	60
61	62	63	64	65	66	67	68	69											

Flown: 0% (0/69) Green: 0% (0/69) Yellow: 0% (0/69) Red: 0% (0/69)

D07 | GRSM_P2 (Great Smoky Mountains National Park Priority 2)

70	71	72	73	74	75	76	77	78	79	80	81	82	83	84	85	86	87	88	89

Flown: 0% (0/20) Green: 0% (0/20) Yellow: 0% (0/20) Red: 0% (0/20)

D07 | N07A (D07 Nominal Runway)

1

Flown: 0% (0/1) Green: 0% (0/1) Yellow: 0% (0/1)

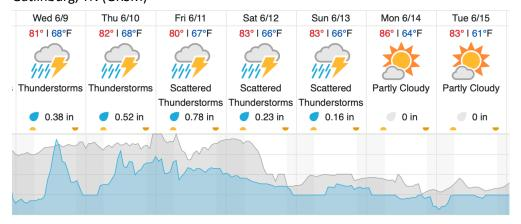
D07 ORNL (Oak Ridge National Laboratory)

	, , ,						,,												
1	2	3	4	5	6	7	8	9	10	11	12	13	14	15	16	17	18	19	20
21	22	23	24	25	26	27	28	29	30	31	32	33	34	35	36	37	38	39	40
41	42	43	44	45	46	47	48	49	50	51	52	53	54	55	56	57	58	59	60
61																			

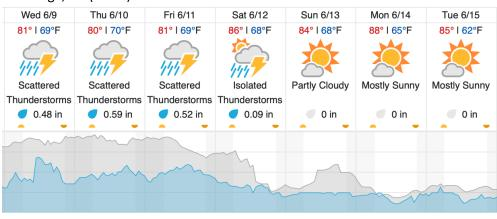
Flown: 43% (26/61) Green: 0% (0/61) Yellow: 43% (26/61) Red: 0% (0/61)

Weather Forecast

Gatlinburg, TN (GRSM)



Oak Ridge, TN (ORNL)



Cloud Cover (%)
source: wunderground.com

Flight Collection Plan for 07 June 2021

Flyority 1

Collection Area: Great Smoky Mountains National Park (GRSM) - Priority 1 Flight Box

Flight Plan Name: D07 GRSM R1 P1 P2 v5 PRM Var Alt.xml

Chance of Precip. (%)

On-Station Time: 1400 - 2100 UTC / 1000 - 1700 L

Flyority 2

Collection Area: Oak Ridge National Laboratory (ORNL) Flight Plan Name: D07_ORNL_C1_P1_v9_PRM.xml On-Station Time: 1400 – 2100 UTC / 1000 – 1700 L

Flyority 3

Collection Area: Great Smoky Mountains National Park (GRSM) – Priority 2 Flight Box

Flight Plan Name: D07_GRSM_R1_P1_P2_v5_PRM_Var_Alt.xml

On-Station Time: 1400 - 2100 UTC / 1000 - 1700 L

Crew: John & Mike