


Payload 3 Daily Flight Report



Date: 2021-06-23

Flight Campaign ID: P3C1

Airport, FBO ID, City: Wichita Falls Municipal Airport (KSPS) - Wichita Falls, TX

Aircraft: N615AR

Domain: 11 (Southern Plains)

Sites Flown: None Days left in Domain: 7

Report Author: Elissa Barris

Spectrometer Operators: Abe Morrison Hours until maintenance: 67.97

Pilots: Will Mathews, Stephen Brawders

Summary

Low clouds this morning persisted into the afternoon and both sites. No flights were conducted.

Concerns

None.

Comments

After a two day reprieve, very hot temperatures have returned. We installed the second air conditioning unit in the plane today, but since ambient temperature still exceeds the units' operating thresholds they are only intermittently working. Cabin temps are warm, but being monitored.

Cumulative Domain Coverage

Estimated Cloud Cover Key

Green:	Yellow:	Red:
0-10%	11-50%	>50%

D11|BLUE (Blue River aquatic site)

1	2	3	4	5	6	7	8	9	10	11	12	13	14	15
---	---	---	---	---	---	---	---	---	----	----	----	----	----	----

Flown: 0% (0/15) Green: 0% (0/15) Yellow: 0% (0/15) Red: 0% (0/15)

D11 | CLBJ (LBJ National Grassland)

		•				,													
1	2	3	4	5	6	7	8	9	10	11	12	13	14	15	16	17	18	19	20
21	22	23	24	25	26	27	28	29											

Flown: 69% (20/29) Green: 69% (20/29) Yellow: 0% (0/29) Red: 0% (0/29) D11 | OAES (Klemme Range Research Station)

1	2	3	4	5	6	7	8	9	10	11	12	13	14	15	16	17	18	19	20
21	22	23	24	25	26	27	28	29	30	31	32	33	34	35	36				

Flown: 78% (28/36) Green: 0% (0/36) Yellow: 0% (0/36) Red: 78% (28/36)

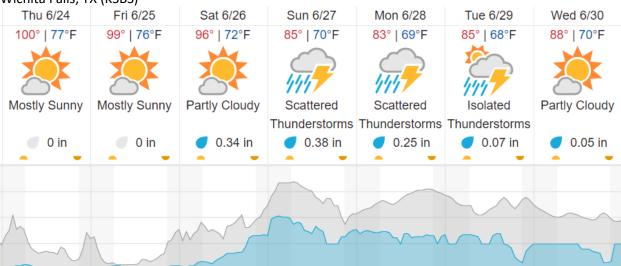
D11 | PRIN (Pringle Creek)

		•	0		,														
1	2	3	4	5	6	7	8	9	10	11	12	13	14	15	16	17	18	19	20
21	22	23	24	25	26														

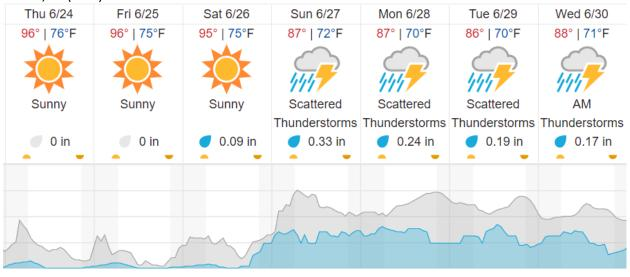
Flown: 0% (0/26) Green: 0% (0/26) Yellow: 0% (0/26) Red: 0% (0/26)

Weather Forecast

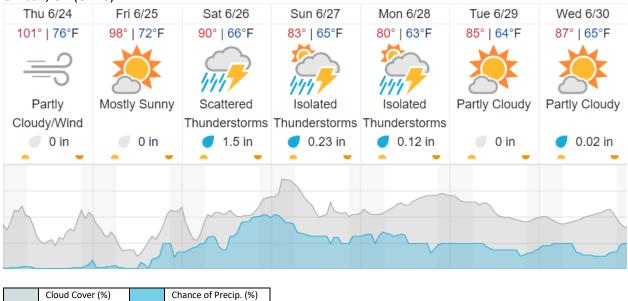
Wichita Falls, TX (KSBS)



Alvord, TX (CLBJ)



Clinton, OK (OAES)



source: wunderground.com

Flight Collection Plan for 24 June 2021

Flyority 1

Collection Area: LBJ Grasslands (CLBJ)

Flight Plan Name: D11_CLBJ_C1_P1_ v3_Q780

On-station Time: 14:50 UTC / 09:50 L

Flyority 2

Collection Area: Klemme Range Research Station (OAES)

Flight Plan Name: D11_OAES_R1_P1_v3_Q780

On-station Time: 14:30 UTC / 09:30 L

Flyority 3

Collection Area: Pringle Creek (PRIN)

Flight Plan Name: D11_PRIN_A1_P1_v4_Q780

On-station Time: 14:50 UTC / 09:50 L

Flyority 3

Collection Area: Blue River (BLUE)

Flight Plan Name: D11 BLUE A2 P1 v3 Q780

On-station Time: 14:50 UTC / 09:50 L

Crew: Abe, Elissa