

Payload 1 Daily Flight Report



Date: 2021-07-19

Flight Campaign ID: P1C2

Airport, FBO ID, City: Portland-Hillsborough Airport (KHIO) - Hillsboro, OR

Aircraft: N331AR

Domain: 16 (Pacific Northwest)

Sites Flown: ABBY (Abby Road), WREF_P1 (Wind River Experimental Forest Priority 1)

Days left in Domain: 8

Report Author: Mitch Haynes

Lidar Operators: Mitch Haynes **Flight Hours**: 04:25

Spectrometer Operators: Abe Morrison Hours until maintenance: 92.82

Pilots: Justin Eddington, Nick Koukoutsakis GPS Instruments: 05 - FBO_KHIO, AOP_ABBY, AOP_WREF

Summary

Another green, clear sky collect here in D16. 25 lines were flown over Wind River to finish up the Priority 1 flight box there before shifting attention to Abby Road, collecting an additional 12 lines in green conditions before returning to Hillsboro.

Concerns

None

Comments

- Database error from yesterday has been fixed. Thanks Christian!
- Replacement RAID Drives are on the way.
- RAID 2021_P1C2_07 was shipped to the Denver Data Center.

Daily Coverage

Estimated Cloud Cover Key

Green:	Yellow:	Red:
0-10%	11-50%	>50%

D16|WREF_P1

Line #	2	3	4	5	6	7	8	9	10	11	12	13	14	15	16	17	18	19	20	21
Lidar	✓	✓	✓	√	✓	✓	✓	✓	✓	✓	✓	✓	✓	✓	✓	✓	✓	✓	✓	✓
Spectrometer	✓	✓	✓	√	✓	√	✓	✓	✓	✓	✓	✓	✓	✓	✓	✓	✓	✓	√	✓
Camera	√	√	√	√	√	√	✓	√	√	√	√	√	✓	√						
Cloud Cover																				

Line #	22	54	55	56	57
Lidar	✓	✓	✓	✓	✓
Spectrometer	>	\	>	>	>
Camera	✓	✓	✓	✓	✓

Cloud Cover				
-------------	--	--	--	--

Total number of lines flown: 25

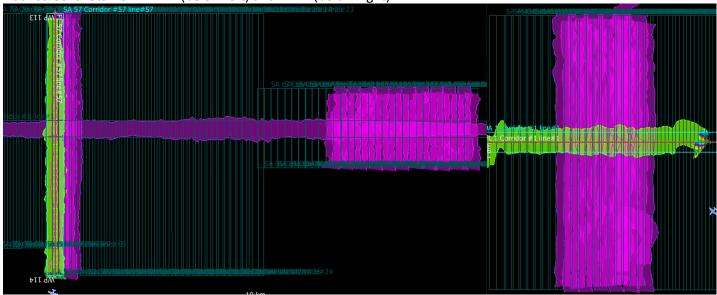
D16|ABBY

Line #	24	25	26	27	28	29	30	31	32	33	34	35
Lidar	✓	\	✓	✓	✓	✓						
Spectrometer	✓	√	✓	✓	✓	✓	✓	✓	✓	✓	✓	✓
Camera	✓	√	✓	✓	✓	✓	✓	✓	✓	✓	✓	✓
Cloud Cover												


Total number of lines flown: 12

Flight Screenshots

Lidar screenshots from WREF (below left) and ABBY (below right).




NIS screenshots from WREF (below left) and ABBY (below right).



Pictures Below: Looking west across Wind River with Mt Adams in the background



Below: Abby Road with Mt St Helens and a fairy faint Mt Rainier visible in the distance



Cumulative Domain Coverage

D16|ABBY (Abby Road)

	1, 100	. (, ,~	\sim γ	, a a ,															
1	2	3	4	5	6	7	8	9	10	11	12	13	14	15	16	17	18	19	20
21	22	23	24	25	26	27	28	29	30	31	32	33	34	35	36	37	38	39	40
41	42	43	44																

Flown: 30% (13/44) Green: 30% (13/44) Yellow: 0% (0/44) Red: 0% (0/44)

D16 | MCRA (McRae Creek)

	•		•		,								
1	2	3	4	5	6	7	8	9					

Flown: 0% (0/9) Green: 0% (0/9) Yellow: 0% (0/9) Red: 0% (0/9)

D16 | N16A (D16 Nominal Runway)

1

Flown: 0% (0/1) Green: 0% (0/1) Yellow: 0% (0/1) Red: 0% (0/1)

D16 | WREF_P1 (Wind River Experimental Forest Priority 1)

1	2	3	4	5	6	7	8	9	10	11	12	13	14	15	16	17	18	19	20
21	22	23	24	25	26	27	28	29	30	31	32	33	34	35	36	37	38	39	40
41	42	43	44	45	46	47	48	49	50	51	52	53	54	55	56	57			

Flown: 100% (57/57) Green: 100% (57/57) Yellow: 0% (0/57) Red: 0% (0/57)

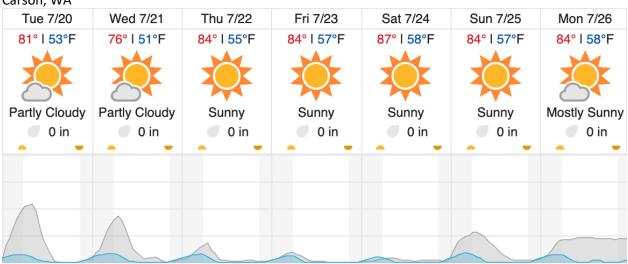
D16 | WREF P2 (Wind River Experimental Forest Priority 2)

			(·, -,								
58	59	60	61	62	63	64	65	66	67	68	69	70	71	72	73	74	75	76	77
78	79	80	81	82															

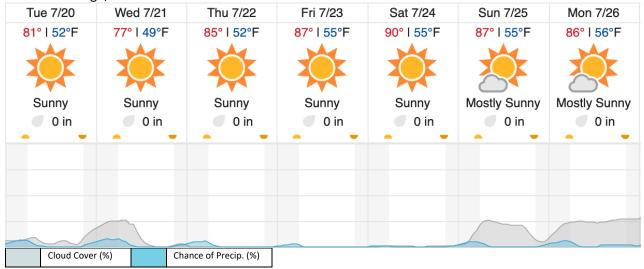
Flown: 0% (0/25) Green: 0% (0/25) Yellow: 0% (0/25) Red: 0% (0/25)

Weather Forecast

Carson, WA



McKenzie Bridge, OR



source: wunderground.com

Flight Collection Plan for July 20 2021

Flyority 1

Collection Area: Abby Road (ABBY)

Flight Plan Name: D16_ABBY_R1_P1_v2_PRM.xml

On-Station Time: 1650 UTC/ 0950 L

Flyority 2

Collection Area: Wind River Experimental Forest (WREF) - Priority 2 Flight Box

Flight Plan Name: D16_WREF_C1_P1_P2_v3_PRM.xml

On-Station Time: 1640 UTC/ 0940 L

Flyority 3

Collection Area: McRae Creek (MCRA)

Flight Plan Name: D16_MCRA_A2_P1_v2_PRM.xml

On-Station Time: 1640 UTC/ 0940 L

Crew: Abe, Mitch