

Payload 1 Daily Flight Report



Date: 2021-07-24

Flight Campaign ID: P1C2

Airport, FBO ID, City: Portland-Hillsborough Airport (KHIO) - Hillsboro, OR

Aircraft: N331AR

Domain: 16 (Pacific Northwest)

Sites Flown: ABBY (Abby Road), WREF_P2 (Wind River Experimental Forest Priority 2)

Days left in Domain: 3

Report Author: Abe Morrison

Lidar Operators: Abe Morrison Flight Hours: 04:13

Spectrometer Operators: Mitch Haynes Hours until maintenance: 84.22

Pilots: Justin Eddington, Nick Koukoutsakis GPS Instruments: 05 - FBO_KHIO, AOP_ABBY, AOP_WREF

Summary

Today there was a very thick low haze layer that persisted all day. The crew seeing cloudy forecasts for the next few days decided to collect the remaining lines in the ABBY and WREF_P2 flight boxes. 31 lines were collected at ABBY and 5 collected at WREF_P2, all in "red" sky conditions.

Concerns

- -We continue to see the "Failure Digitizer 1: CarvedWF Buffer Overflow!" error in FMSnav. This persisted throughout todays flight.
- -We also received a new warning today on the cross strip line at ABBY "Camera 1 GSD Violation. Desired GSD 6.36cm actual GSD 8.52cm"

Comments

-Raid 8 was shipped today.

Daily Coverage

Estimated Cloud Cover Key

Green:	Yellow:	Red:
0-10%	11-50%	>50%

D16 | WREF_P2

Line #	1	74	75	76	77	78
Lidar	✓		✓	✓	✓	✓
Spectrometer		✓	✓	✓	✓	✓
Camera	√		√	√	√	√
Cloud Cover						

Total number of lines flown: 6

D16|ABBY

Line #	2	3	4	5	6	7	8	9	10	11	12	13	14	15	16	17	18	19	20	21
Lidar	\	/	/	/	/	√	√	\	✓	✓	\	✓	✓	✓	✓	✓	✓	✓	✓	✓
Spectrometer	✓	√	√	√	√	✓	✓	✓	✓	✓	✓	✓	✓	✓	✓	✓	✓	✓	✓	✓
Camera	✓	√	√	√	√	✓	✓	√	✓	✓	✓	✓	✓	✓	✓	✓	✓	✓	✓	✓
Cloud Cover																				

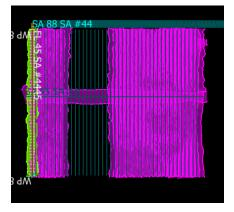
Line #	22	23	36	37	38	39	40	41	42	43	44
Lidar	✓	✓	✓	✓	✓	✓	✓	✓	✓	✓	✓
Spectrometer	✓	✓	✓	✓	✓	✓	✓	✓	✓	✓	✓
Camera	✓	✓	✓	✓	✓	✓	✓	✓	✓	✓	✓
Cloud Cover											

Total number of lines flown: 31


Flight Screenshots

Lidar

ABBY








WREF_P2





Cumulative Domain Coverage

D16 | ABBY (Abby Road)

-		, ,,,,,,,,,,,,,,,,,,,,,,,,,,,,,,,,,,,,,	· (, .~	~,	, ,															
	1	2	3	4	5	6	7	8	9	10	11	12	13	14	15	16	17	18	19	20
	21	22	23	24	25	26	27	28	29	30	31	32	33	34	35	36	37	38	39	40
ı	41	42	43	11																

Flown: 100% (44/44) Green: 30% (13/44) Yellow: 0% (0/44) Red: 70% (31/44)

D16 | MCRA (McRae Creek)

1 2 3 4 5 6 7 8 9

Flown: 100% (9/9) Green: 100% (9/9) Yellow: 0% (0/9) Red: 0% (0/9)

D16 | N16A (D16 Nominal Runway)

1

Flown: 100% (1/1) Green: 100% (1/1) Yellow: 0% (0/1) Red: 0% (0/1)

D16 | WREF_P1 (Wind River Experimental Forest Priority 1)

			٠								, ,									
1	2	3	4	5	6	7	8	9	10	11	12	13	14	15	16	17	18	19	20	
21	22	23	24	25	26	27	28	29	30	31	32	33	34	35	36	37	38	39	40	
41	42	43	44	45	46	47	48	49	50	51	52	53	54	55	56	57				

Flown: 100% (57/57) Green: 100% (57/57) Yellow: 0% (0/57) Red: 0% (0/57)

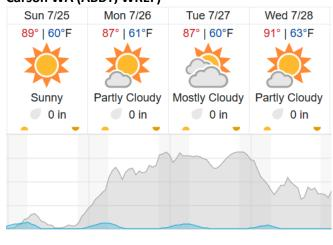
D16 | WREF P2 (Wind River Experimental Forest Priority 2)

			•								<u>, , , </u>								
58	59	60	61	62	63	64	65	66	67	68	69	70	71	72	73	74	75	76	77
70																			

Flown: 100% (21/21) Green: 0% (0/21) Yellow: 76% (16/21) Red: 24% (5/21)

Weather Forecast

Carson WA (ABBY, WREF)



Chance of Precip. (%)

Cloud Cover (%)
source: wunderground.com

Flight Collection Plan for July 25 2021

Flyority 1

Collection Area: Abby Road (ABBY)

Flight Plan Name: D16_ABBY_R1_P1_v2_PRM.xml

On-Station Time: 1650 UTC/ 0950 L

Flyority 2

Collection Area: Wind River Experimental Forest (WREF) - Priority 2 Flight Box

Flight Plan Name: D16_WREF_C1_P1_P2_v3_PRM.xml

On-Station Time: 1640 UTC/ 0940 L

Crew: Abe, Mitch