


Payload 1 Daily Flight Report



Date: 2021-10-01

Flight Campaign ID: P1C2

Airport, FBO ID, City: Ocala International Airport (KOCF) - Ocala, FL

Aircraft: N331AR

Domain: 03 (Southeast) **Sites Flown**: None **Days left in Domain**: 4

Report Author: Cameron Chapman

Lidar Operators: Cameron Chapman Flight Hours: 00:00

Spectrometer Operators: Elissa Barris Hours until maintenance: 18.72

Pilots: Nick Koukoutsakis, Justin Eddington GPS Instruments: FDOT-FLCC, FDOT-HULK

Summary

Partially clear morning skies eventually gave way to building cumulus clouds as the day progressed. No flights were attempted.

Concerns

None

Comments

None

Daily Coverage

Estimated Cloud Cover Key

		,
Green:	Yellow:	Red:
0-10%	11-50%	>50%

Flight Screenshots: None

Pictures: None

Cumulative Domain Coverage

D03 | DSNY (Disney Wilderness Preserve)

1	2	3	4	5	6	7	8	9	10	11	12	13	14	15	16	17	18	19	20
21	22	23	24	25	26	27	28	29	30	31	32	33	34	35	36				

Flown: 100% (36/36) Green: 0% (0/36) Yellow: 25% (9/36) Red: 75% (27/36)

D03 | JERC P1 (Jones Ecological Research Center Priority 1)

1	2	3	4	5	6	7	8	9	10	11	12	13	14	15	16	17	18	19	20
21	22	23	24	25	26														

Flown: 100% (26/26) Green: 100% (26/26) Yellow: 0% (0/26) Red: 0% (0/26)

D03|JERC P2 (Jones Ecological Research Center Priority 2)

27	28	29	30	31	32	33	34	35	36	37	38	39	40	41	42	43	44	45	46
47	48	49	50	51															

Flown: 96% (24/25) Green: 0% (0/25) Yellow: 0% (0/25) Red: 96% (24/25)

D03 | N03B (D03 Nominal Runway South)

1 2

Flown: 100% (2/2) Green: 0% (0/2) Yellow: 0% (0/2) Red: 100% (2/2)

D03 | OSBS_P1 (Ordway-Swisher Biological Station Priority 1)

			,	- /	-	-		,		-		<i>,</i> ,							
1	2	3	4	5	6	7	8	9	10	11	12	13	14	15	16	17	18	19	20
21	22	23	24	25	26	27		•	•	•	•			•			•	•	•

Flown: 100% (27/27) Green: 7% (2/27) Yellow: 4% (1/27) Red: 89% (24/27)

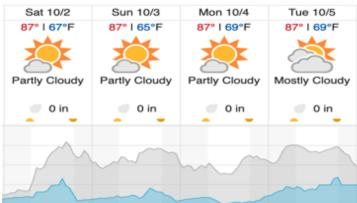
D03 | OSBS_P2 (Ordway-Swisher Biological Station Priority 2)

28	29	30	31	32	33	34	35	36	37	38	39	40	41	42	43

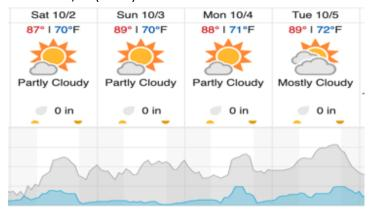
Flown: 100% (16/16) Green: 0% (0/16) Yellow: 0% (0/16) Red: 100% (16/16)

Weather Forecast

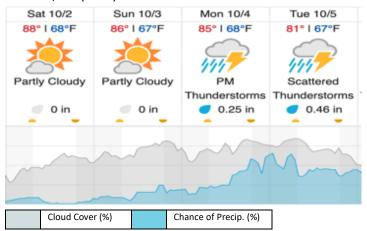
Gainesville, FL (OSBS)



Kissimmee, FL (DSNY)



Newton, GA (JERC)



source: wunderground.com

Flight Collection Plan for 2 October 2021

Flyority 1 – Only if Green

Collection Area: Ordway-Swisher Biological Station (OSBS) P1

Flight Plan Name: D03_OSBS_C1_P1_P2_v3_PRM.xml

On-Station Time: 1440 UTC / 1040 L

Flyority 2 - Only if Green

Collection Area: Disney Wilderness Preserve (DSNY) Flight Plan Name: D03_DSNY_R1_P1_v3_PRM.xml

On-Station Time: 1430 UTC/ 1030 L

Flyority 3 – Only if Green

Collection Area: Ordway-Swisher Biological Station (OSBS) P2

Flight Plan Name: D03 OSBS C1 P1 P2 v3 PRM.xml

On-Station Time: 1440 UTC/ 1040 L

Flyority 4 – Only if Green

Collection Area: Jones Ecological Research Center (JERC) P2

Flight Plan Name: D03_JERC_R2_P1_P2_v4_PRM.xml

On-Station Time: 1440 UTC/ 1040 L

Crew: Elissa, Cam