

# Payload 1 Daily Flight Report



Date: 2022-07-07

Flight Campaign ID: P1C1

Airport, FBO ID, City: Portland-Hillsborough Airport (KHIO) - Hillsboro, OR

Aircraft: N331AR

**Domain**: 16 (Pacific Northwest)

Sites Flown: None

Days left in Domain: 8

Report Author: Mike

Lidar Operators: Mike Flight Hours: 00:00

Spectrometer Operators: Cameron Hours until maintenance: 121.25

Pilots: Justin, Robbie

## Summary

Rain in the morning gave way to low wide scattered cumulus clouds. No flights conducted today.

#### **Concerns**

- None

### **Comments**

- -The WREF tower camera became operational today. Thanks again D16 crew!
- -Abe arrived in D16 today.
- -Justin is departing and Nick K arrives today. Thanks for the hard work Justin!

## **Daily Coverage**

# **Estimated Cloud Cover Key**

Green:	Yellow:	Red:
0-10%	11-50%	>50%

Flight Screenshots: None

**Pictures: None** 

### **Cumulative Domain Coverage**

### D16|ABBY (Abby Road)

		. (	-,	· · · · · /															
1	2	3	4	5	6	7	8	9	10	11	12	13	14	15	16	17	18	19	20
21	22	23	24	25	26	27	28	29	30	31	32	33	34	35	36	37	38	39	40
/11	12	/12	11																

Flown: 0% (0/44) Green: 0% (0/44) Yellow: 0% (0/44) Red: 0% (0/44)

## D16 | MCRA (McRae Creek)

1	2	3	4	5	6	7	8	9

Flown: 0% (0/9) Green: 0% (0/9) Yellow: 0% (0/9) Red: 0% (0/9)

## D16 | N16A (D16 Nominal Runway)

1

Flown: 0% (0/1) Green: 0% (0/1) Yellow: 0% (0/1) Red: 0% (0/1)

## D16 | WREF P1 (Wind River Experimental Forest Priority 1)

		<u> </u>									·, -,								
1	2	3	4	5	6	7	8	9	10	11	12	13	14	15	16	17	18	19	20
21	22	23	24	25	26	27	28	29	30	31	32	33	34	35	36	37	38	39	40
41	42	43	44	45	46	47	48	49	50	51	52	53	54	55	56	57			

Flown: 0% (0/57) Green: 0% (0/57) Yellow: 0% (0/57) Red: 0% (0/57)

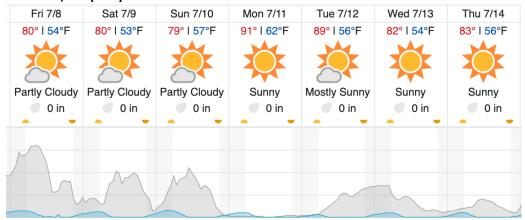
# D16 | WREF\_P2 (Wind River Experimental Forest Priority 2)

58	59	60	61	62	63	64	65	66	67	68	69	70	71	72	73	74	75	76	77
78																			

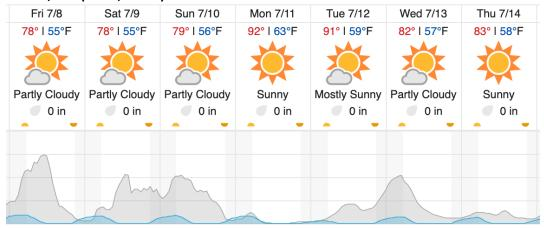
Flown: 0% (0/21) Green: 0% (0/21) Yellow: 0% (0/21) Red: 0% (0/21)

#### **Weather Forecast**

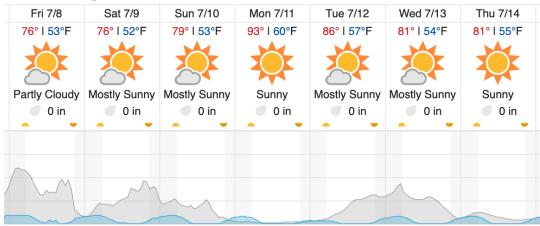
# Hillsboro, OR (FBO)



## Carson, WA (ABBY, WREF)



# McKenzie Bridge, OR (MCRA)





source: wunderground.com

# Flight Collection Plan for July 7, 2022

## Flyority 1

Collection Area: Abby Road (ABBY)

Flight Plan Name: D16\_ABBY\_R2\_P1\_v2\_PRM.xml

On-station Time: 1640 UTC / 0940 L

### Flyority 2

Collection Area: Wind River Experimental Forest (WREF) - Priority 1 Flight Box

Flight Plan Name: D16 WREF C1 P1 P2 v3 PRM.xml

On-station Time: 1640 UTC / 0940 L

## Flyority 3

Collection Area: McRae Creek (MCRA)

Flight Plan Name: D16\_MCRA\_A2\_P1\_v2\_PRM.xml

On-station Time: 1640 UTC / 0940 L

# Flyority 4

Collection Area: Wind River Experimental Forest (WREF) – Priority 2 Flight Box

Flight Plan Name: D16\_WREF\_C1\_P1\_P2\_v3\_PRM.xml

On-station Time: 1640 UTC / 0940 L

# Flyority 5

Collection Area: Nominal Runway - D16

Flight Plan Name: D16\_N16A\_Nominal\_Runway\_Test\_v2\_PRM.xml

On-station Time: N/A

Crew: Cam (Lidar), Mike (NIS)