

### Payload 1 Daily Flight Report



Date: 2022-09-07

Flight Campaign ID: P1C1

Airport, FBO ID, City: Tucson International Airport - Tucson, AZ

Aircraft: N331AR

**Domain**: 14 (Desert Southwest)

Sites Flown: SRER P3 (Santa Rita Experimental Range Priority 3)

Days left in Domain: 4

Report Author: Abe

Lidar Operators: Abe Flight Hours: 03:00

**Spectrometer Operators**: Elissa Hours until maintenance: 18.33

**Pilots**: Magnus , Steven **GPS Instruments**: 04 - FBO\_KTUS, AOP-SRER

### Summary

The P3 box over SRER was the focus of the crew today. Unfortunately, the circumstances around this site did not make for a good flight. On arrival at the site there was a 30kt crosswind form east to west over the Santa Rita Mountains. This crosswind combined with the east-west oriented flight lines of the P3 box, and the extremely close restricted airspace made for a very rough day. With 2 lines left in the box, conditions got too extreme and the crew ended the survey for safety of flight reasons. 18 lines were collected in "red" sky conditions.

### **Concerns**

-The first JORN flight continues to be attempted to be extracted. The Hq staff changed how the extraction and QA/QC will run on the hotel kit with the hopes that it will make the extraction much faster. We currently have 3 large flights waiting for extraction after the current one finishes.

-More raids discs will be purchased in both 4tb and 8tb sizes for subsequent extractions.

#### **Comments**

-TOIL will conduct maintenance on the otter Thursday and Friday. No flights planned for those days.

### **Pictures**



Geococcyx Californianus (Roadrunner) poses for the AOP tower camera this morning. Pic by Abe.

Bird identification by D14 staff.

# **Daily Coverage**

**Estimated Cloud Cover Key** 

Green:	Yellow:	Red:
0-10%	11-50%	>50%

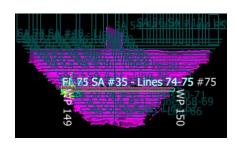
## D14|SRER\_P3


Line #	66	67	68	69	70	71	72	73	74	77	78	79	80	81	82	83	84	85
Lidar	✓	✓	✓	✓	✓	✓	✓	✓	✓	✓	✓	✓	✓	✓	✓	<b>\</b>	<b>\</b>	<b>√</b>
Spectrometer	<b>√</b>	<b>√</b>	✓	<b>√</b>														
Camera	<b>√</b>	<b>✓</b>	<b>✓</b>	<b>√</b>														
Cloud Cover																		

Total number of lines flown: 18

## **Flight Screenshots**

Lidar





## **Cumulative Domain Coverage**

D14|JORN\_P1 (Jornada Priority 1)

	2													15	16	17	18	19	20
21	22	23	24	25	26	27	28	29	30	31	32	33	34						

Flown: 100% (34/34) Green: 100% (34/34) Yellow: 0% (0/34) Red: 0% (0/34)

### D14|JORN P2 (Jornada Priority 2)

	• • • • • • • • • • • • • • • • • • • •	<u>''-</u>	(50	U. U. U.		<del>-, -,</del>													
35	36	37	38	39	40	41	42	43	44	45	46	47	48	49	50	51	52	53	54
55																			

Flown: 100% (21/21) Green: 43% (9/21) Yellow: 57% (12/21) Red: 0% (0/21)

D14 | N14A (D14 Nominal Runway)

1

Flown: 0% (0/1) Green: 0% (0/1) Yellow: 0% (0/1) Red: 0% (0/1)

## D14 | SRER\_P1 (Santa Rita Experimental Range Priority 1)

1	2	3	4	5	6	7	8	9	10	11	12	13	14	15	16	17	18	19	20
21	22	23	24	25	26	27	28	29	30	31	32	33	34	35	36	37	38	39	40

Flown: 100% (40/40) Green: 98% (39/40) Yellow: 2% (1/40) Red: 0% (0/40)

### D14|SRER P2 (Santa Rita Experimental Range Priority 2)

			`																
41	42	43	44	45	46	47	48	49	50	51	52	53	54	55	56	57	58	59	60
61	62	63	64																

Flown: 100% (24/24) Green: 100% (24/24) Yellow: 0% (0/24) Red: 0% (0/24)

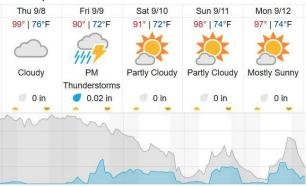
### D14|SRER P3 (Santa Rita Experimental Range Priority 3)

			`																
65	66	67	68	69	70	71	72	73	74	75	76	77	78	79	80	81	82	83	84
85	86	87	88	89	90														

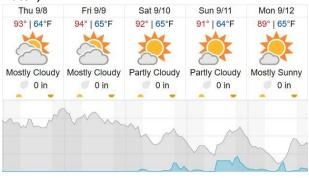
Flown: 85% (22/26) Green: 15% (4/26) Yellow: 0% (0/26) Red: 69% (18/26)

#### **Weather Forecast**

### Tucson, AZ



### Hatch, NM



Cloud Cover (%) Chance of Precip. (%)

source: wunderground.com

## Flight Collection Plan for 8 & 9 September 2022

Aircraft Maintenance, no flights planned.

# Flight Collection Plan for 10 September 2022

Flyority 1

Collection Area: Santa Rita Experimental Range (SRER) – Priority 3 Box

Flight Plan Name: D14\_SRER\_C1\_P1\_v6\_PRM.xml 40° On-station Time: 16:20 UTC / 09:20 MST

Flyority 2 (if green)

Collection Area: Jornada (JORN) – Priority 2 Flight Box Flight Plan Name: D14\_JORN\_R1\_P1\_v5\_PRM.xml 35° On-station Time: 15:40 UTC / 09:40 MDT / 8:40 MST

Crew: Elissa, Abe