

Payload 1 Daily Flight Report



Date: 2023-04-30

Flight Campaign ID: P1C1

Airport, FBO ID, City: Ocala International Airport (KOCF) - Ocala, FL

Aircraft: N331AR

Domain: 03 (Southeast) Sites Flown: None Days left in Domain: 11

Report Author: Cameron

Spectrometer Operators: Elissa Hours until maintenance: 78.28

Pilots: Justin, Jeff

Summary

Early morning severe thunderstorms, including active tornado warnings, eventually pushes east and out of the state. Unfortunately, a mix of high stratus and cumulus clouds lingered around all sites. No flights were conducted. The Forecast looks much improved in the coming days for data collection.

Concerns

- None

Comments

- None

Daily Coverage

Estimated Cloud Cover Key

Green:	Yellow:	Red:
0-10%	11-50%	>50%

Cumulative Domain Coverage

D03 | DSNY (Disney Wilderness Preserve)

		•	•					,											
1	2	3	4	5	6	7	8	9	10	11	12	13	14	15	16	17	18	19	20
21	22	23	24	25	26	27	28	29	30	31	32	33	34	35	36				

Flown: 75% (27/36) Green: 72% (26/36) Yellow: 3% (1/36) Red: 0% (0/36)

D03 | JERC_P1 (Jones Ecological Research Center Priority 1)

1	2	3	4	5	6	7	8	9	10	11	12	13	14	15	16	17	18	19	20
21	22	23	24	25	26														

Flown: 0% (0/26) Green: 0% (0/26) Yellow: 0% (0/26) Red: 0% (0/26)

D03 | JERC P2 (Jones Ecological Research Center Priority 2)

		_ `			_														
27	28	29	30	31	32	33	34	35	36	37	38	39	40	41	42	43	44	45	46
47	48	49	50	51															

Flown: 0% (0/25) Green: 0% (0/25) Yellow: 0% (0/25) Red: 0% (0/25)

D03 | N03B ()

1 2

Flown: 100% (2/2) Green: 0% (0/2) Yellow: 100% (2/2) Red: 0% (0/2)

D03 OSBS_P1 (Ordway-Swisher Biological Station Priority 1)

	000	<u>′–: – </u>	(0.0.	,	,	<u> </u>	0.00	,		•		<u>, -, </u>							
1	2	3	4	5	6	7	8	9	10	11	12	13	14	15	16	17	18	19	20
21	22	23	24	25	26	27													

Flown: 7% (2/27) Green: 0% (0/27) Yellow: 7% (2/27) Red: 0% (0/27)

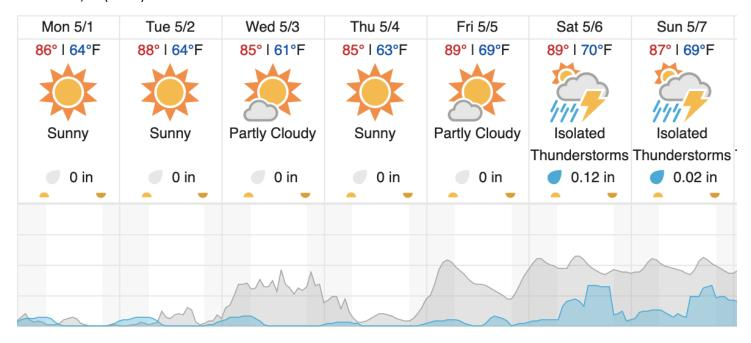
D03 | OSBS_P2 (Ordway-Swisher Biological Station Priority 2)

28	29	30	31	32	33	34	35	36	37	38	39	40	41	42	43
----	----	----	----	----	----	----	----	----	----	----	----	----	----	----	----

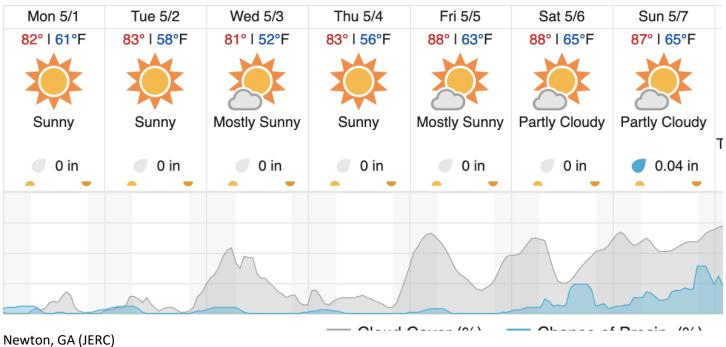
Flown: 100% (16/16) Green: 0% (0/16) Yellow: 100% (16/16) Red: 0% (0/16)

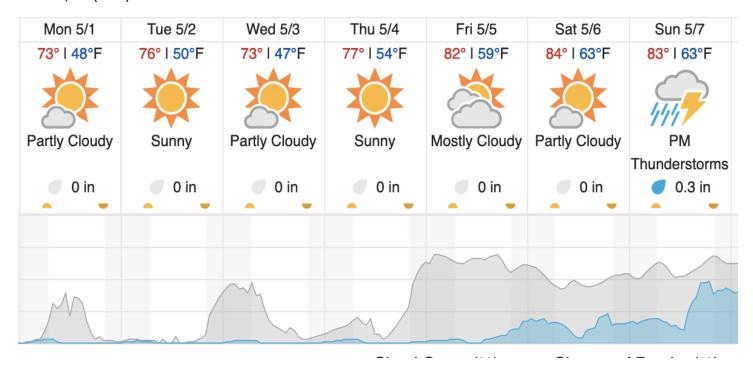
Weather Forecast

Kissimmee, FL (DSNY)



Gainesville, FL (OSBS)





source: wunderground.com

Cloud Cover (%)

Flight Collection Plan for May 01, 2023

Flyority 1 (*Lines 2 – 10*)

Collection Area: Disney Wilderness Preserve (DSNY) Flight Plan Name: D03 DSNY R1 P1 v3 PRM.xml

Chance of Precip. (%)

On-Station Time: 1400 UTC/ 1000 L

Flyority 2

Collection Area: Ordway-Swisher Biological Station (OSBS) P1

Flight Plan Name: D03 OSBS C1 P1 P2 v3 PRM.xml

On-Station Time: 1410 UTC / 1010 L

Flyority 3

Collection Area: Jones Ecological Research Center (JERC) P1 Flight Plan Name: D03_JERC_R2_P1_P2_v4_PRM.xml

On-Station Time: 1420 UTC/ 1020 L

Flyority 4 (Only if green)

Collection Area: Ordway-Swisher Biological Station (OSBS) P2

Flight Plan Name: D03_OSBS_C1_P1_P2_v3_PRM.xml

On-Station Time: 1410 UTC/ 1010 L

Flyority 5

Collection Area: Jones Ecological Research Center (JERC) P2 Flight Plan Name: D03_JERC_R2_P1_P2_v4_PRM.xml

On-Station Time: 1420 UTC/ 1020 L

Crew: Elissa (Lidar), Cam (NIS)