

### Payload 3 Daily Flight Report



Date: 2023-05-18

Flight Campaign ID: P3C1

Airport, FBO ID, City: Wichita Falls Municipal Airport (KSPS) - Wichita Falls, TX

Aircraft: N934MU

**Domain**: 11 (Southern Plains) **Sites Flown**: PRIN (Pringle Creek)

Days left in Domain: 2

**Report Author**: Nick

**Lidar Operators**: Nick Flight Hours: 03:08

Spectrometer Operators: John Hours until maintenance: 68.70

Pilots: Paul, Shane GPS Instruments: 02 - KSPS, TXDOT-TXDC

### **Summary**

The crew took advantage of a storm system holding this morning to collect PRIN in red conditions. Small cumulus clouds slightly below collection altitude challenged collection but did not impact data collections.

#### **Concerns**

The lidar data recorder gave a fault during line 17 and was reflown.

#### **Comments**

A payload tour was conducted for D11 staff. Many thanks to all those who made the trek to Wichita Falls.

# **Daily Coverage**

**Estimated Cloud Cover Key** 

Green:	Yellow:	Red:
0-10%	11-50%	>50%

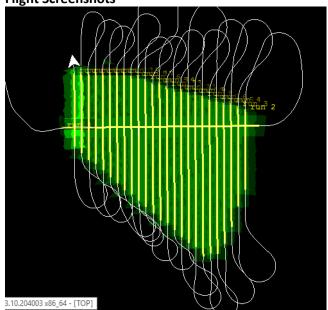
## D11|PRIN


Line #	1	2	3	4	5	6	7	8	9	10	11	12	13	14	15	16	17	18	19	20
Lidar	<b>√</b>	<b>√</b>	<b>√</b>	<b>√</b>	<b>√</b>	<b>\</b>	<b>&lt;</b>	<b>\</b>	<b>\</b>	<b>\</b>	<b>✓</b>	<b>✓</b>	<b>✓</b>	<b>\</b>	<b>^</b>	<b>\</b>	<b>^</b>	<b>\</b>	<b>✓</b>	<b>✓</b>
Spectrometer	✓	✓	✓	✓	✓	✓	<b>✓</b>	✓	✓	<b>√</b>	✓	✓	✓	<b>√</b>	<b>✓</b>	<b>√</b>	<b>✓</b>	<b>√</b>	✓	<b>✓</b>
Camera	✓	✓	✓	✓	✓	<b>√</b>	<b>✓</b>	✓	✓	✓	✓	✓	✓	<b>√</b>	<b>\</b>	✓	<b>\</b>	✓	✓	<b>✓</b>
Cloud Cover																				

Line #	21	22	23	24	25	26
Lidar	✓	✓	✓	✓	✓	✓
Spectrometer	✓	✓	✓	✓	✓	✓
Camera	✓	✓	✓	✓	✓	✓
Cloud Cover						

Total number of lines flown: 26

# **Flight Screenshots**





Lidar screenshot 2023051813

# **Pictures**



Payload tour with D11 staff.

# **Cumulative Domain Coverage**

D11 | BLUE (Blue River aquatic site)

			•											
1	2	თ	4	5	6	7	8	9	10	11	12	13	14	15

Flown: 0% (0/15) Green: 0% (0/15) Yellow: 0% (0/15) Red: 0% (0/15)

### D11 | CLBJ (LBJ National Grassland)

1	2	3	4	5	6	7	8	9	10	11	12	13	14	15	16	17	18	19	20
21	22	23	24	25	26	27	28	29											

Flown: 100% (29/29) Green: 41% (12/29) Yellow: 59% (17/29) Red: 0% (0/29)

## D11 | OAES (Klemme Range Research Station )

1	2	3	4	5	6	7	8	9	10	11	12	13	14	15	16	17	18	19	20
21	22	23	24	25	26	27	28	29	30	31	32	33	34	35	36				

Flown: 100% (36/36) Green: 100% (36/36) Yellow: 0% (0/36) Red: 0% (0/36)

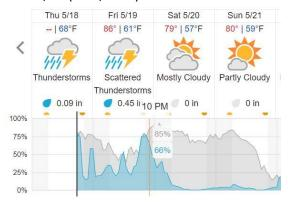
### D11 | PRIN (Pringle Creek )

		١																	
1	2	3	4	5	6	7	8	9	10	11	12	13	14	15	16	17	18	19	20
21	22	23	24	25	26														

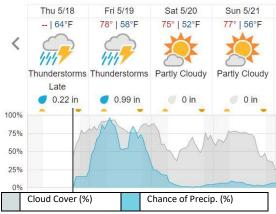
Flown: 100% (26/26) Green: 0% (0/26) Yellow: 0% (0/26) Red: 100% (26/26)

#### **Weather Forecast**

### Alvord, TX (CLBJ, PRIN)



## Stonewall, OK (BLUE)



source: wunderground.com

# Flight Collection Plan for May 2023

Flyority 1

Collection Area: LBJ Grasslands (CLBJ)

Flight Plan Name: D11\_CLBJ\_C1\_P1\_v3\_Q780

On-Station Time: 15:00 UTC/ 10:00 L

Flyority 2

Collection Area: Pringle Creek (PRIN)

Flight Plan Name: D11\_PRIN\_A1\_P1\_v4\_Q780

On-Station Time: 15:00 UTC/ 10:00 L

Flyority 3

Collection Area: Blue River (BLUE)

Flight Plan Name: D11\_BLUE\_A2\_P1\_v3\_Q780

On-Station Time: 15:00 UTC/ 10:00 L

Crew: John (lidar), Nick (NIS)