

Payload 1 Daily Flight Report



Date: 2023-06-14

Flight Campaign ID: P1C1

Airport, FBO ID, City: Wincester Regional Airport (KOKV) - Winchester, VA

Aircraft: N331AR

Domain: 07 (Appalachians & Cumberland Plateau), 02 (Mid-Atlantic)

Sites Flown: None Days left in Domain: 7

Report Author: Mitch

Lidar Operators: Mitch Flight Hours: 00:00

Spectrometer Operators: Abe Hours until maintenance: 26.00

Pilots: Justin, Cullen

Summary

Low overcast clouds this morning with the threat of rain and scattered thunderstorms persisted throughout the day. No flights were conducted.

Concerns

None

Comments

- RAID 2023_P1C1_07 was shipped to the Denver Data Center.
- Crew Rotation: Elissa arrives in D02 today, Abe departs tomorrow.
- Conducted a tour of the AOP with the D02 domain staff.

Pictures: Members of the D02 domain staff toured the AOP and Twin Otter this afternoon.



Cumulative Domain Coverage

D02 | BLAN (Blandy Experimental Farm)

		_ \																	
2	3	4	5	6	7	8	9	10	11	12	13	14	15	16	17	18	19	20	21
22	23	24	25	26	27	28	29	30	31	32	33								

Flown: 0% (0/32) Green: 0% (0/32) Yellow: 0% (0/32) Red: 0% (0/32)

D02 | N02B (D02 Nominal Runway)

1 lown:

Flown: 100% (1/1) Green: 0% (0/1) Yellow: 0% (0/1) Red: 100% (1/1)

D02 | SCBI (Smithsonian Conservation Biology Institute)

	2	3	4	5	6	7	8	9	10	11	12	13	14	15	16	17	18	19	20	21
Ī	22	23	24	25	26	27	28	29	30	31	32									

Flown: 0% (0/31) Green: 0% (0/31) Yellow: 0% (0/31) Red: 0% (0/31)

D02 | SERC (Smithsonian Ecological Research Center)

_																					
	2	3	4	5	6	7	8	9	10	11	12	13	14	15	16	17	18	19	20	21	
	22	23	24	25	26						·	·			·		·	·		·	

Flown: 0% (0/25) Green: 0% (0/25) Yellow: 0% (0/25) Red: 0% (0/25)

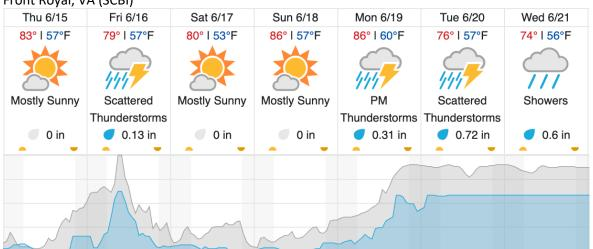
D07 | MLBS (Mountain Lake Biological Station)

DOT WIEDS (WOUTHAM Eake Bloioglear Station)																			
2	3	4	5	6	7	8	9	10	11	12	13	14	15	16	17	18	19	20	21
22	23	24	25	26	27	28	29	30	31	32	33	34							

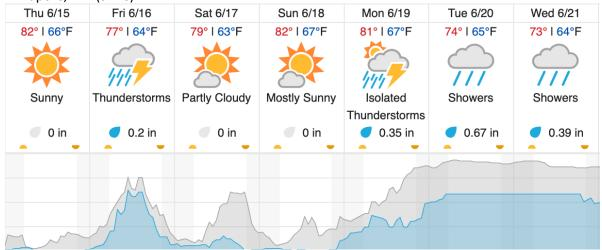
Flown: 100% (33/33) Green: 97% (32/33) Yellow: 3% (1/33) Red: 0% (0/33)

Weather Forecast

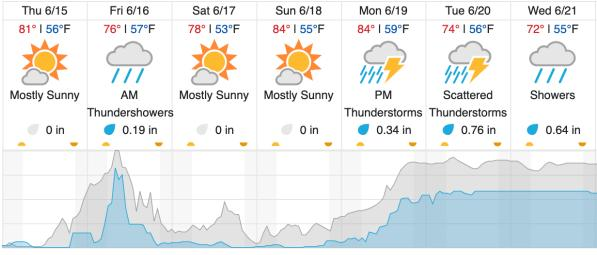
Front Royal, VA (SCBI)



Annapolis, MD (SERC)



Winchester, VA (BLAN)



source: wunderground.com

Cloud Cover (%)

Flight Collection Plan for June 15, 2023

Flyority 1

Collection Area: Smithsonian Conservation Biology Institute (SCBI)

Chance of Precip. (%)

Flight Plan Name: D02_SCBI_C1_P1_v2_PRM.xml

On-Station Time: 1330 UTC/ 0930 L

Flyority 2

Collection Area: Smithsonian Environmental Research Center (SERC)

Flight Plan Name: D02_SERC_R1_P1_v1_PRM.xml

On-Station Time: 1330 UTC/ 0930 L

Flyority 3

Collection Area: Blandy Experimental Farm (BLAN) Flight Plan Name: D02_BLAN_R2_P1_v3_PRM.xml

On-Station Time: 1330 UTC/0930 L

Crew: Mitch (Lidar), Elissa (NIS)