

# Payload 3 Daily Flight Report



Date: 2023-07-28

Flight Campaign ID: P3C1

Airport, FBO ID, City: Boulder Municipal Airport (KBDU) - Boulder, CO

Aircraft: N934MU

**Domain**: 10 (Central Plains)

Sites Flown: RMNP (Rocky Mountain National Park)

Days left in Domain: 0

Report Author: Nick

**Lidar Operators**: Nick Flight Hours: 01:18

**Spectrometer Operators**: Matt Hours until maintenance: 92.32

Pilots: Justin, Will GPS Instruments: AOP\_KBDU, AOP\_NIWO

Ground Crew: John

#### **Summary**

The Payload 3 team took advantage of a break in the weather cycle to collect 5 lines at RMNP in green sky conditions before cumulous clouds started developing rapidly.

### Concerns

None

#### **Comments**

None

### **Daily Coverage**

### **Estimated Cloud Cover Key**


Green:	Yellow:	Red:
0-10%	11-50%	>50%

### D10|RMNP

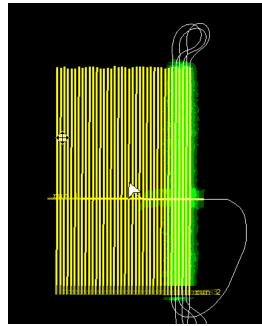
Line #	1	2	3	4	5	6	7
Lidar	<b>\</b>						
Spectrometer		✓	✓	✓	✓	<b>√</b>	✓
Camera	✓	✓	✓	✓	✓	✓	✓
Cloud Cover							

Total number of lines flown: 7


Flight Screenshots




2023072814 NIS screenshot



2023072814 Lidar screenshot



The view west from the flight box (courtesy of Matt).



Longs Peak (courtesy of Matt)

# **Cumulative Domain Coverage**

# D10 | ARIK (Arikaree River)

1	2	3	4	5	6	7	8	9	10	11	12	13	14	15	16	17	18	19	20
21	22	23	24	25	26	27	28	29	30	31	32	33	34	35					

Flown: 0% (0/35) Green: 0% (0/35) Yellow: 0% (0/35) Red: 0% (0/35)

# D10 | RMNP (Rocky Mountain National Park)

	2																		20
21	22	23	24	25	26	27	28	29	30	31	32	33	34	35	36	37	38	39	

Flown: 18% (7/39) Green: 13% (5/39) Yellow: 5% (2/39) Red: 0% (0/39)

# D13 | NIWO (Niwot Ridge Mountain Research Station)

	215   MWO (MWOC Mage Mountain Research Station)																			
	1	2	3	4	5	6	7	8	9	10	11	12	13	14	15	16	17	18	19	20
Ī	21	22	23	24	25	26	27	28	29	30	31	32	33	34	35	36	37	38	39	40
Ī	41	42	43	44	45	46	47	48	49	50	51	52								

Flown: 4% (2/52) Green: 0% (0/52) Yellow: 4% (2/52) Red: 0% (0/52)


#### D13 | WLOU (West St. Louis Creek)

Γ	1	2	3	4	5	6	7	8	9	10	11	12	13	14		

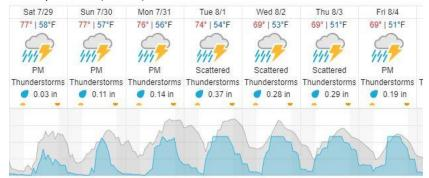
Flown: 0% (0/14) Green: 0% (0/14) Yellow: 0% (0/14) Red: 0% (0/14)

#### **Weather Forecast**

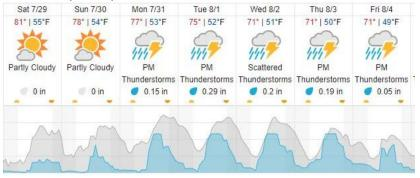
#### Nederland, CO (NIWO)



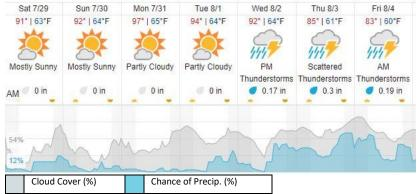
### Allenspark, CO (RMNP)



### Fraser, CO (WLOU)



## Vernon, CO (ARIK)



source: wunderground.com

# Flight Collection Plan for July 29th 2023

## Flyority 1

Collection Area: Niwot Ridge Mountain Research Station (NIWO)

Flight Plan Name: D13\_NIWO\_C1\_P1\_v5\_Q780

On-Station Time: 15:40 UTC / 09:40 L

### Flyority 2

Collection Area: Rocky Mountain National Park (RMNP)

Flight Plan Name: D10\_RMNP\_R2\_P1\_v2\_Q780

On-Station Time: 15:40 UTC / 09:40 L

### Flyority 3

Collection Area: West St. Louis Creek (WLOU) Flight Plan Name: D13\_WLOU\_A1\_P1\_ Q780

On-Station Time: 15:40 UTC / 09:40 L

### Flyority 4

Collection Area: Arikaree River (ARIK)

Flight Plan Name: D10\_ARIK\_A1\_P2\_v3\_ Q780

On-Station Time: 15:30 UTC / 09:30 L

Crew: John (Lidar), Nick (NIS), Matt (Ground)