

## Payload 1 Daily Flight Report



**Date**: 2023-08-08

Flight Campaign ID: P1C1

Airport, FBO ID, City: Fairbanks International Airport (PAFA) - Fairbanks, AK

Aircraft: N331AR

Domain: 19 (Taiga) Sites Flown: None Days left in Domain: 13

Report Author: Elissa

**Lidar Operators**: Elissa **Flight Hours**: 00:00

Spectrometer Operators: John Hours until maintenance: 62.98

Pilots: Vince, Jeff

### **Summary**

Smoke and low clouds, along with a smattering of rain, prevented flights today.

#### Concerns

None.

### **Comments**

The crew spent the morning at the airport taking the plane out for a routine engine start.

## **Cumulative Domain Coverage**

### **Estimated Cloud Cover Kev**

Green:	Yellow:	Red:								
0-10%	11-50%	>50%								

## D19 BONA (Caribou Creek and Poker Flats Watershed)

-																				
	1	2	3	4	5	6	7	8	9	10	11	12	13	14	15	16	17	18	19	20
	21	22	23	24	25	26	27	28	29	30	31	32	33	34	35	36	37	38	39	40
Ī	41	42	43	44	45	46														

Flown: 0% (0/46) Green: 0% (0/46) Yellow: 0% (0/46) Red: 0% (0/46)

## D19 | DEJU\_P1 (Delta Junction)

Flown: 100% (9/9) Green: 100% (9/9) Yellow: 0% (0/9) Red: 0% (0/9)

## D19 | DEJU\_P2 (Delta Junction)

1	4.4	4.0	4.0	4.4	4.5	4.0	47	4.0	40	20
	11	12	13	14	15	16	1/	18	19	20

Flown: 100% (10/10) Green: 100% (10/10) Yellow: 0% (0/10) Red: 0% (0/10)

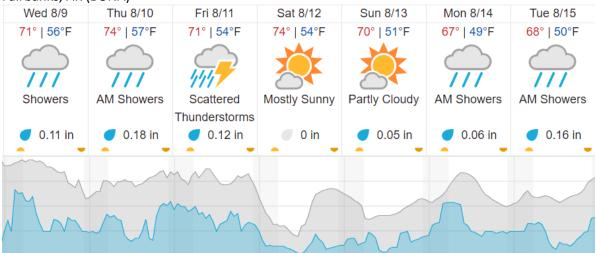
### D19 | HEAL (Healy)

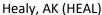
		, -	- //																
1	2	3	4	5	6	7	8	9	10	11	12	13	14	15	16	17	18	19	20
21	22	23	24	25	26	27	28	29	30	31	32	33							

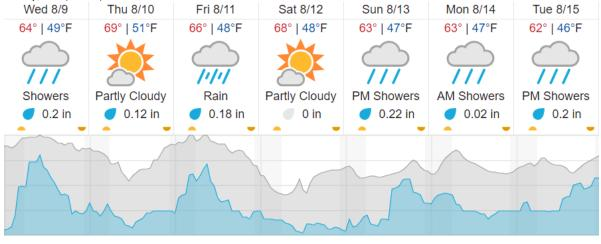
Flown: 0% (0/33) Green: 0% (0/33) Yellow: 0% (0/33) Red: 0% (0/33)

### **Weather Forecast**

## Fairbanks, AK (BONA)







Cloud Cover (%) Chance of Precip. (%)

source: wunderground.com

# Flight Collection Plan for 9 August 2023

Flyority 1

Collection Area: Caribou Creek - Poker Flats Watershed (BONA)

Flight Plan Name: D19\_BONA\_ C1\_P1\_v1\_PRM.xml

On-Station Time: 11:30 L / 19:30 UTC

Flyority 2

Collection Area: Healy (HEAL)

Flight Plan Name: D19\_HEAL\_R3\_P1\_v1\_PRM.xml

On-Station Time: 11:30 L / 19:30 UTC

Crew: John (Lidar), Elissa (NIS)