

Payload 1 Daily Flight Report



Date: 2024-05-16

Flight Campaign ID: P1C1

Airport, FBO ID, City: Wichita Falls Municipal Airport (KSPS) - Wichita Falls, TX

Aircraft: N615AR

Domain: 11 (Southern Plains)

Sites Flown: None Days left in Domain: 14

Report Author: John

Lidar Operators: John **Flight Hours**: 00:00

Spectrometer Operators: Abe Hours until maintenance: 103.05

Pilots: Jeff, Vince

Summary

Rain and cloudy conditions throughout today kept us from flying.

Concerns

The NIS signal strength is still poor; we have new settings to test out on our next mission flight.

Comments

Collected the NIS mercury lamp data, and five other NIS data collections while the plane was in the hangar. The AOP science team analyzed the information resulting in updated collection procedures. Updated our collection efforts to date to indicate no successful NIS data.

Cumulative Domain Coverage

D11 | BLUE (Blue River aquatic site)

	1	2	3	4	5	6	7	8	9	10	11	12	13	14	15
--	---	---	---	---	---	---	---	---	---	----	----	----	----	----	----

Flown: 0% (0/15) Green: 0% (0/15) Yellow: 0% (0/15) Red: 0% (0/15)

D11 | CLBJ (LBJ National Grassland)

1	2	3	4	5	6	7	8	9	10	11	12	13	14	15	16	17	18	19	20
21	22	23	24	25	26	27	28	29											

Flown: 17% (5/29) Green: 14% (4/29) Yellow: 3% (1/29) Red: 0% (0/29)

D11 | OAES (Klemme Range Research Station)

		_ \																	
1	2	3	4	5	6	7	8	9	10	11	12	13	14	15	16	17	18	19	20
21	22	23	24	25	26	27	28	29	30	31	32	33	34	35	36				

Flown: 0% (0/36) Green: 0% (0/36) Yellow: 0% (0/36) Red: 0% (0/36)

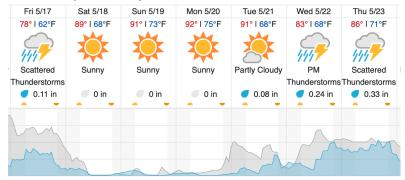
D11 | PRIN (Pringle Creek)

		_ \																	
1	2	3	4	5	6	7	8	9	10	11	12	13	14	15	16	17	18	19	20
21	22	23	24	25	26														

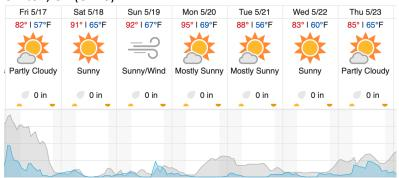
Flown: 0% (0/26) Green: 0% (0/26) Yellow: 0% (0/26) Red: 0% (0/26)

Weather Forecast

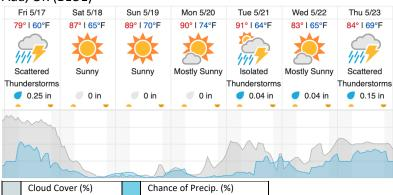
Alvord, TX (CLBJ, PRIN)



Clinton, OK (OAES)



Ada, OK (BLUE)



source: wunderground.com

Flight Collection Plan for 17 May 2024

Flyority 1

Collection Area: LBJ Grasslands (CLBJ)

Flight Plan Name: D11_CLBJ_C1_P1_v4_PRM.xml On-Station Time: (40 degrees): 1500-2200Z

Flyority 2

Collection Area: Klemme Range Research Station (OAES) Flight Plan Name: D11_OAES_R1_P1_v4_PRM.xml On-Station Time: (35 degrees): 1440-2230Z

Flyority 3

Collection Area: Blue River (BLUE)

Flight Plan Name: D11_BLUE_A2_P1_V4_PRM.xml On-Station Time: (40 degrees): 1500-2200Z

Flyority 4

Collection Area: Pringle Creek (PRIN)

Flight Plan Name: D11_PRIN_A1_P1_v5_PRM.xml

On-Station Time: (40 degrees): 1450-21500Z

Flight Crew: Abe (Lidar), John (NIS)