

## Payload 3 Daily Flight Report



Date: 2024-07-09

Flight Campaign ID: P3C1

Airport, FBO ID, City: Wausau Downtown Airport (KAUW) - Wausau, WI

Aircraft: N821AR

Domain: 05 (Great Lakes)

Sites Flown: CHEQ (Chequamegon-Nicolet National Forest), STEI\_TREE\_P1 (Steigerwaldt Land Services and Treehaven

Priority 1), UNDE (University of Notre Dame Environmental Research Center)

Days left in Domain: 6

**Report Author**: Cameron

**Lidar Operators**: Cameron **Flight Hours**: 02:43

Spectrometer Operators: Elissa Hours until maintenance: 23.82

Pilots: Justin, Jacob GPS Instruments: 06 - FBO\_KAUW, WISCORS-MAWA

#### Summary

We took off this morning with aspirations of collecting UNDE in green conditions. Unfortunately, shortly after solar angle, cumulus clouds developed below flight altitude. We also flew toward STEI\_TREE however similar conditions were observed over the site. Ultimately, we were able to collect the entire CHEQ flight box in mixed cloud conditions.

#### Concerns

- The lidar displayed an error during several air test. A power cycle of the scanner seemed to resolve the issue.

#### **Comments**

None

# Daily Coverage

**Estimated Cloud Cover Key** 

Green:	Yellow:	Red:
0-10%	11-50%	>50%

#### Solar Angle Less Than 40 degrees

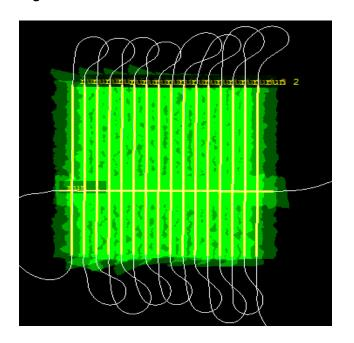
Line #


## D05|CHEQ

Line #	2	3	4	5	6	7	8	9	10	11	12	13	14	15	16	17
Lidar	✓	✓	✓	✓	✓	✓	✓	✓	✓	✓	✓	✓	✓	✓	✓	✓
Spectrometer	✓	✓	✓	✓	✓	✓	✓	✓	✓	✓	✓	✓	✓	✓	✓	✓
Camera	<b>√</b>	✓	✓	<b>√</b>	<b>√</b>	✓	✓	<b>√</b>	<b>√</b>	✓	<b>√</b>	<b>√</b>	<b>√</b>	<b>√</b>	<b>√</b>	<b>√</b>
Cloud Cover																


Total number of lines flown: 16

**Flight Screenshots** 





**Pictures** Flying back into Wassau after data collection today.



## **Cumulative Domain Coverage**

## D05 | CHEQ (Chequamegon-Nicolet National Forest)

2	3	4	5	6	7	8	9	10	11	12	13	14	15	16	17

Flown: 100% (16/16) Green: 0% (0/16) Yellow: 31% (5/16) Red: 69% (11/16)

## D05 | LIRO (Little Rock Lake)

# 2 3 4 5 6 7 8

Flown: 100% (7/7) Green: 0% (0/7) Yellow: 71% (5/7) Red: 29% (2/7)

## D05|STEI TREE P1 (Steigerwaldt Land Services and Treehaven Priority 1)

	<u> </u>	_ : : : = :		1000	<u> </u>							0	•	,					
2	3	4	5	6	7	8	9	10	11	12	13	14	15	16	17	18	19	20	21
22	23	24	25	26					•					•	•		•	•	

Flown: 44% (11/25) Green: 44% (11/25) Yellow: 0% (0/25) Red: 0% (0/25)

## D05|STEI TREE P2 (Steigerwaldt Land Services and Treehaven Priority 2)

27	28	29	30	31	32	33	34	35	36	37	38	39	40	41	42	43	44	
----	----	----	----	----	----	----	----	----	----	----	----	----	----	----	----	----	----	--

Flown: 100% (18/18) Green: 0% (0/18) Yellow: 61% (11/18) Red: 39% (7/18)

#### D05 UNDE (University of Notre Dame Environmental Research Center)

2	3	4	5	6	7	8	9	10	11	12	13	14	15	16	17	18	19	20	21
22	23	24	25	26	27	28	29												

Flown: 82% (23/28) Green: 25% (7/28) Yellow: 4% (1/28) Red: 54% (15/28)

## D05|WABI (NEON Research Support Services - Wabikon Forest Dynamics Plot)

2 3 4 5 6	7
-----------	---

Flown: 0% (0/6) Green: 0% (0/6) Yellow: 0% (0/6) Red: 0% (0/6)

## **Weather Forecast**

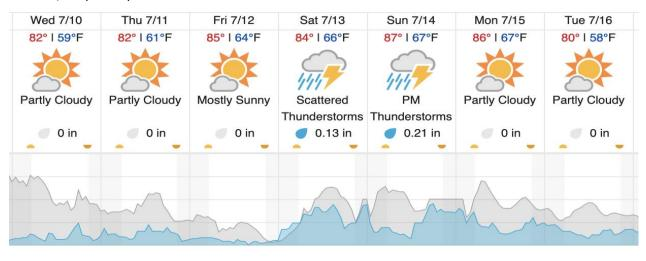
## Boulder Junction, WI (UNDE, LIRO)

Wed 7/10 79° I 52°F Partly Cloudy	Thu 7/11 80° I 55°F Partly Cloudy	Fri 7/12 84° I 61°F Mostly Sunny	Sat 7/13 82° I 63°F  Scattered  Thunderstorms	Sun 7/14 83° I 62°F  Scattered  Thunderstorms	Mon 7/15 83° I 59°F Partly Cloudy	Tue 7/16 74° I 52°F Partly Cloudy
/ 0 in	0 in	0 in	0.12 in	<b>0.14 in</b>	<b>0.12 in</b>	0 in
2% %						

## Tomahawk, WI (STEI-TREE)

Wed 7/10	Thu 7/11	Fri 7/12	Sat 7/13	Sun 7/14	Mon 7/15	Tue 7/16
81° I 53°F	82° I 56°F	84° I 61°F	83° I 63°F	85° I 64°F	85° I 62°F	79° I 54°F
			11/1/1	11/1/1		
Partly Cloudy	Partly Cloudy	Mostly Sunny	Scattered	PM	Partly Cloudy	Partly Cloudy
				Thunderstorms		
0 in	0 in	0 in	0.11 in	0.16 in	0.05 in	0 in
V L/V			X			
		_				V

## Wausau, WI (KAUW)



Cloud Cover (%) Chance of Precip. (%)

source: wunderground.com

## Flight Collection Plan for 10 July 2024

## Flyority 1

Collection Area: UNDERC (UNDE), if Red/Yellow lines 1-9; if green lines 2-17, 23-29

Flight Plan Name: D05\_UNDE\_C1\_P1\_v2\_ Q780

On-station Time: 1420 UTC / 0920 L

Flyority 2

Collection Area: Steigerwaldt Land Services - Treehaven (STEI-TREE), Priority 1 Flight Box, lines 1-15

Flight Plan Name: D05\_STEI\_TREE\_R1\_P1\_P2\_v3\_Q780

On-station Time: 1420 UTC / 0920 L

Flyority 3

Collection Area: Chequamegon-Nicolet National Forest (CHEQ)- If Green

Flight Plan Name: D05\_CHEQ\_R2\_P1\_v3\_Q780

On-station Time: 1420 UTC / 0920 L

Flyority 4

Collection Area: Steigerwaldt Land Services - Treehaven (STEI-TREE), Priority 2 Flight Box, if Green

Flight Plan Name: D05\_STEI\_TREE\_R1\_P1\_P2\_v3\_Q780

On-station Time: 1420 UTC / 0920 L

Flyority 5

Collection Area: Little Rock Lake (LIRO), *if Green* Flight Plan Name: D05\_LIRO\_A1\_P2\_v2\_ Q780

On-station Time: 1420 UTC / 0920 L

Flyority 6

Collection Area: NRSS Wabikon Forest Dynamics Plot (WABI)

Flight Plan Name: D05\_WABI\_S1\_P1\_v2\_Q780

On-station Time: 1420 UTC / 0920 L

Flight Crew: Elissa (Lidar), Cam (NIS)