

# Payload 1 Daily Flight Report



Date: 2024-07-23 Flight Campaign ID: P1C1 Airport, FBO ID, City: Fairbanks International Airport (PAFA) - Fairbanks, AK Aircraft: N615AR

Domain: 19 (Taiga) Sites Flown: None Days left in Domain: 7

Report Author: AbeFlight Hours: 00:00Lidar Operators: AbeFlight Hours: 00:00Spectrometer Operators: MitchHours until maintenance: 87.60Pilots: Jeff, WillFlight Hours: 00:00

# Summary

With initial coverage completed on all sites, the crew is looking for opportunities to "green" up the coverage. Clouds throughout the region didn't all for any green up flights today.

Concerns

None

Comments

None

# **Cumulative Domain Coverage**

D19 BONA (Caribou Creek and Poker Flats Watershed )

| 1                   | 2  | 3  | 4  | 5  | 6  | 7  | 8  | 9  | 10 | 11 | 12 | 13 | 14 | 15 | 16 | 17 | 18 | 19 | 20 |
|---------------------|----|----|----|----|----|----|----|----|----|----|----|----|----|----|----|----|----|----|----|
| 21                  | 22 | 23 | 24 | 25 | 26 | 27 | 28 | 29 | 30 | 31 | 32 | 33 | 34 | 35 | 36 | 37 | 38 | 39 | 40 |
| 41                  | 42 | 43 | 44 | 45 | 46 |    |    |    |    |    |    |    |    |    |    |    |    |    |    |
| Flown: 100% (46/46) |    |    |    |    |    |    |    |    |    |    |    |    |    |    |    |    |    |    |    |
| Green: 0% (0/46)    |    |    |    |    |    |    |    |    |    |    |    |    |    |    |    |    |    |    |    |
| Yellow: 76% (35/46) |    |    |    |    |    |    |    |    |    |    |    |    |    |    |    |    |    |    |    |
| Red: 24% (11/46)    |    |    |    |    |    |    |    |    |    |    |    |    |    |    |    |    |    |    |    |
|                     |    |    |    |    |    |    |    |    |    |    |    |    |    |    |    |    |    |    |    |

D19 | DEJU (Delta Junction)

 1
 2
 3
 4
 5
 6
 7
 8
 9
 10
 11
 12
 13
 14
 15
 16
 17
 18
 19
 20

 21
 Flown: 100% (21/21)

 Green: 33% (7/21)

 Yellow:
 67% (14/21)

 Red:
 0% (0/21)

## D19 | HEAL (Healy )

15 16 17 18 19 20 1 4 5 6 8 9 10 11 12 13 14 28 29 24 25 26 27 30 31 32 33 21 22 23

Flown: 100% (33/33) Green: 0% (0/33) Yellow: 15% (5/33) Red: 85% (28/33)

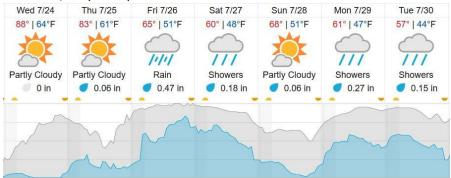
## D19 | N19A (D19 Nominal Runway)

## 1 2

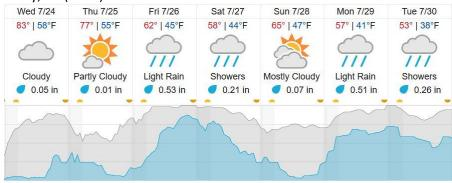
Flown: 100% (2/2) Green: 0% (0/2) Yellow: 100% (2/2) Red: 0% (0/2)

## Weather Forecast

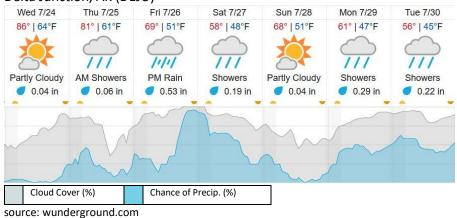
## Fairbanks, AK (BONA)



## Healy, AK (HEAL)



#### Delta Junction, AK (DEJU)



# Flight Collection Plan for 24 July 2024

Flyority 1 Collection Area: Caribou Creek – Poker Flats Watershed (BONA) \*if green conditions present Flight Plan Name: D19\_BONA\_C1\_P1\_v2\_PRM.xml On-Station Time: 10:50 L / 18:50 UTC

Flyority 2 Collection Area: Healy (HEAL) \*if green conditions present Flight Plan Name: D19\_HEAL\_R3\_P1\_v2\_PRM.xml On-Station Time: 10:50 L / 18:50 UTC

Flyority 3 Collection Area: Delta Junction (DEJU) – Priority Flight Box 1 \*lines 9-10 if green conditions present Flight Plan Name: D19\_DEJU\_R1\_P1\_P2\_v6\_PRM.xml On-Station Time: 10:40 L / 18:40 UTC

Flyority 4 Collection Area: Delta Junction (DEJU) – Priority Flight Box 2 \* if green conditions present Flight Plan Name: D19\_DEJU\_R1\_P1\_P2\_v6\_PRM.xml On-Station Time: 10:40 L / 18:40 UTC

Crew: Mitch (Lidar), Abe (NIS)