

# Payload 3 Daily Flight Report



Date: 2024-07-25

Flight Campaign ID: P3C1

Airport, FBO ID, City: Boulder Municipal Airport (KBDU) - Boulder, CO

Aircraft: N821AR

Domain: 10 (Central Plains), 13 (Southern Rockies & Colorado Plateau), 15 (Great Basin)

Sites Flown: ARIK (Arikaree River)

Days left in Domain: 33

Report Author: Nick

**Lidar Operators**: Nick **Flight Hours**: 01:53

Spectrometer Operators: Cameron Hours until maintenance: 118.80

**Pilots**: Justin, Manning **Ground Crew**: Matt

### **Summary**

The crew was tempted to collect ARIK with clear skies forecasts. Once on site, smoke was too significant to make a successful collect and the flight was terminated with no collections.

### **Concerns**

None

### **Comments**

None

# **Daily Coverage**

None

### **Flight Screenshots**

None

### **Pictures**

None

### **Cumulative Domain Coverage**

### D10 | ARIK (Arikaree River)

- 4			•																	
	3	4	5	6	7	8	9	10	11	12	13	14	15	16	17	18	19	20	21	22
	23	24	25	26	27	28	29	30	31	32	33	34	35							

Flown: 0% (0/33) Green: 0% (0/33) Yellow: 0% (0/33) Red: 0% (0/33)

# D10 RMNP (Rocky Mountain National Park)

2	3	4	5	6	7	8	9	10	11	12	13	14	15	16	17	18	19	20	21
22	23	24	25	26	27	28	29	30	31	32	33	34	35	36	37	38	39	40	

Flown: 0% (0/39) Green: 0% (0/39) Yellow: 0% (0/39) Red: 0% (0/39)

#### D10|STER (Sterling Agricultural Site)

		٠ .																
					7	8	9	10	11	12	13	14	15	16	17	18	19	20
21	22	23	24	25														

Flown: 100% (25/25) Green: 100% (25/25) Yellow: 0% (0/25) Red: 0% (0/25)

# D13 | NIWO (Niwot Ridge Mountain Research Station)

	2	3	4	5	6	7	8	9	10	11	12	13	14	15	16	17	18	19	20	21
	22	23	24	25	26	27	28	29	30	31	32	33	34	35	36	37	38	39	40	41
ſ	42	43	44	45	46	47	48	49	50	51	52									

Flown: 4% (2/51) Green: 0% (0/51) Yellow: 0% (0/51) Red: 4% (2/51)

# D13 | WLOU (West St. Louis Creek)

2	3	4	5	6	7	8	9	10	11	12	13	14
_	_	-	_	_	-	_	_					

Flown: 0% (0/13) Green: 0% (0/13) Yellow: 0% (0/13) Red: 0% (0/13)

# D15 CTWD P1 (RSS)

		_	٠,	,																
1	2	3	4		5	6	7	8	9	10	11	12	13	14	15	16	17	18	19	20
21	22																			

Flown: 0% (0/22) Green: 0% (0/22) Yellow: 0% (0/22) Red: 0% (0/22)

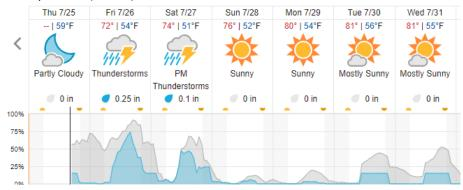
# D15 | CTWD\_P2 (RSS)

23 24 25	26 27	28 29
----------	-------	-------

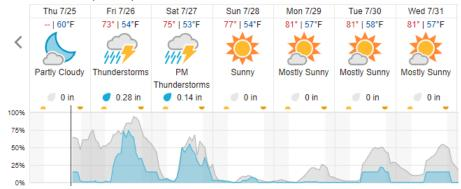
Flown: 0% (0/7) Green: 0% (0/7) Yellow: 0% (0/7) Red: 0% (0/7)

# **Weather Forecast**

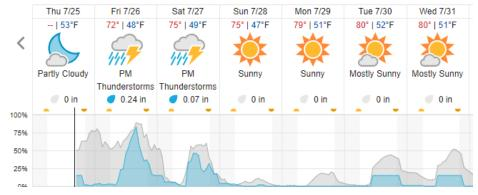
# Allenspark CO (RMNP)



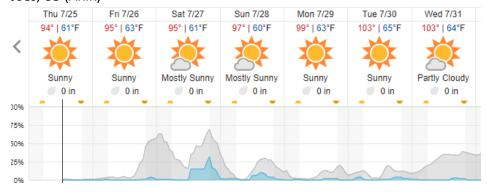
# Nederland, CO (NIWO)



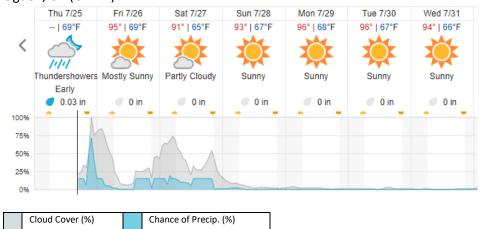
# Fraser, CO (WLOU)



# Joes, CO (ARIK)



# Ogden, UT (CTWD)



source: wunderground.com

# Flight Collection Plan for July 26, 2024

Flyority 1

Collection Area: Niwot Ridge Mountain Research Station

Flight Plan Name: D13 NIWO C1 P1 v5 Q780

On-station Time: 1530 UTC / 0930 L

Flyority 2

Collection Area: Rocky Mountain National Park (RMNP)

Flight Plan Name: D10\_RMNP\_R2\_P1\_v4\_Q780

On-station Time: 1530 UTC / 0930 L

Flyority 3

Collection Area: West St. Louis Creek (WLOU)
Flight Plan Name: D13\_WLOU\_A1\_P1\_v2\_Q780

On-station Time: 1540 UTC / 0940 L

Flyority 4

Collection Area: Arikaree River (ARIK) – Priority 1 & 2 Flight Box

Flight Plan Name: D10\_ARIK\_A1\_P2\_v3\_Q780

On-station Time: 1520 UTC / 0920 L

Flyority 5

Collection Area: Northern Utah Priority 1 Flight Plan

Flight Plan Name: D15\_CTWD\_S1\_P1\_v1 On-station Time: 1520 UTC / 0920 L

Flyority 6

Collection Area: Northern Utah Priority 2 Flight Plan

Flight Plan Name: D15\_CTWD\_S1\_P2\_v1 On-station Time: 1520 UTC / 0920 L

Crew: Cam (Lidar), Matt (NIS), Nick (Ground)