

## **North Atlantic Odyssey**

#### Vlissingen – Aberdeen – Jan Mayen – Spitsbergen

on board

#### m/v Ortelius

May 20 - May 31, 2017



M/V Ortelius was named after the Dutch cartographer Abraham Ortelius (1527-1598) who published the first modern world atlas, the Theatrum Orbis Terrarum (Theatre of the World) in 1570. MV Ortelius was built in 1989 in Gdynia, Poland, as a research vessel for the Russian Academy of Science and was named Marina Svetaeva. In 2011 she was purchased by Oceanwide Expeditions. The vessel was re-flagged and renamed Ortelius. Now the ship is sailing as a 125-passenger vessel. Ortelius is 91 m long, 17,6 m wide and has a maximum draft of 5,80 m, with an Ice Strength rating of UL1/1A, top speed of 13 knots and one diesel engine generating 3200 kW.

## **Captain Mika Appel**

and his international crew of 49

#### including

First Officer: **Sam Cook** [Great Britain]

Second Officer: Laimonas Choroscia [Lithuania]

Third Officer: **John Williams** [Great Britain]

Chief Engineer: **Guntis Dizbite** [Latvia]

Hotel Manager: **Dejan Nikolic** [Serbia]

Assist. Hotel Manager: **Lilian van Meurs** [Poland]

Head Chef: **Heinz Hacker** [Austria]

Sous Chef: **Khabir Moraes** [India]

Ship's Physician: **Hans Frima** [The Netherlands]

and

Expedition Leader: **Jan Belgers** [The Netherlands]

Assist. Expedition Leader: **Arjen Drost** [The Netherlands]

Expedition Guide: **Bob Brown** [Great Britain]

Expedition Guide: Alex Chavanne [France/USA]

Expedition Guide: **Sandra Petrowitz** [Germany]

Expedition Guide: **Iain Rudkin** [Great Britain]

Expedition Guide: **Bill Smith** [Scotland]


Expedition Guide: Aad Wever [The Netherlands]

We welcome you on board!

# Day 1: Saturday, 20th May 2017 Vlissingen

GPS position at 1600: 51°27.7' N / 003°42.0' W

Wind: light air Weather: partly cloudy Temperature: 17 °C





Our ship m/v *Ortelius* was at anchor in the harbour of Ritthem, near Flushing (Vlissingen). At about four o'clock the buses arrived and we boarded the ship the start a very exciting expedition cruise.

Once on board, with the help of the hotel crew, we settled into our cabins and got acquainted with the layout of the ship, our home for the next 10 days. We were soon gathered in the lecture room for several different welcome briefings. One was by our expedition leader Jan Belgers and the rest of the expedition staff, and another by our hotel manager Dejan (DJ). We were also briefed by Third Officer John on ship safety and how to prepare for the worst.

A drill of the general alarm (seven long blast followed by one long blast) was made, and we all donned the SOLAS orange life jackets and mustered in the bar guided by crew and staff. After a roll call to assure everyone was present we went out to the lifeboats and some of us actually went inside.

We returned to our cabins briefly before regrouping with Captain Mika Appel in the lounge for a welcoming toast of champagne or juice before heading down to the dining room for our first scrumptious dinner prepared by Chef Heinz and his staff. An exciting first day, the start of many more adventures to come in the following week.

#### Day 2: Sunday, 21<sup>st</sup> May 2017 At sea towards Aberdeen

GPS position at 0800: 53°19.5' N, 002°51.2' W

Wind: WSW 4 Sea: moderate Weather: partly cloudy Temperature: 16°C



After a calm night, we awoke to a stunningly beautiful morning. The sun was shining, there was very little wind, and the North Sea was but a blue blanket with the odd ship or offshore rig sticking out. *Ortelius* steadily made her way north while we enjoyed a first coffee or tea on deck. Of course, the keen birdwatchers had been the first ones up and about.

Right after breakfast, it was time to collect our expedition equipment. We were called by decks to the lecture room to receive and try on the rubber boots which would keep our feet dry in the zodiacs and during landings. In addition, each of us got an inflatable lifevest. Soon afterwards, Bill invited us to his talk introducing us to, of course: Scotland! Some of us preferred to bask in the sun on the top deck instead or look for wildlife from the bridge or the decks.



In the afternoon Expedition Leader Jan introduced us to the do's and dont's with regards to safe zodiac operations and explained how to behave around nature and wildlife. Speaking of which, quite a number of species had been observed during the day including (a very brief encounter with a) Minke whale, Gannet, Common guillemot, Black-legged kittiwake, Greater as well as Lesser black-backed gull, Herring gull, Razorbill and even a Manx shearwater much to the delight of the birders.

Before dinner, we gathered in the bar where Jan and Bill outlined the plans for tomorrow when we would have a full day around Aberdeen. Excited by the prospect, we proceeded to dinner while *Ortelius* continued to make her way across the calm North Sea towards the Scottish coast.

#### Day 3: Monday, 22<sup>nd</sup> May 2017 Scotland: Aberdeen

GPS position at 0800: 57°08,7' N, 002°05,3' W

Wind: S 3 Sea: calm Weather: cloudy Temperature: 14°C



Passengers were up at the 'crack of dawn' 5.30 am in the hope of spotting Bottlenose Dolphins off the mouth of Aberdeen harbour. Aberdeen was a major Scottish whaling port sending many vessels to the Arctic. The pilot boarded *Ortelius* and helmed the vessel into the River Dee past Girdleness lighthouse on the headland. This was the location of the tragic wreck of the whaling ship 'Oscar' in a storm in 1833. 42 sailors drowned in the mountainous waves, only two survived as the disaster unfolded in front of horrified families who had gathered to say goodbye as the 'Oscar' sailed to the Arctic.

After breakfast and immigration checks, everyone boarded two coaches for the tour north. Bill acted as guide as they drove through the more interesting parts of Aberdeen, and provided a commentary on the architecture and politics of the area. A few miles north the coaches made a detour as they drove down to have a quick view of the controversial Trump golf course at Menie Estate. First stop was the beautiful 'Sands of Forvie' nature reserve at the mouth of the river Ythan at the village of







After lunch the coaches drove north past Cruden Bay and the romantic ruin of Slains Castle – the inspiration for the story of Dracula – to the dramatic cliff scenery of the 'Bullers of Buchan'. Only a very short walk from the car park, the cliffs provided the ideal vantage point to observe thousands of seabirds including everyone's favourite, the comical-looking puffin.





At 3.00 pm the group drove back towards Aberdeen and along the beach promenade between the rivers Don and Dee to the old fishing village of Fittie (or 'Foot Dee') at the mouth of the harbour and on the edge of the beach. Passengers were able to wander through the narrow streets filled with low granite-built houses and highly individual eccentrically decorated sheds. Cameras clicked frantically. At 4.30 everyone returned to *Ortelius* and at 6 pm the vessel cast off and sailed clear of the harbour for the voyage north to Fair Isle. One Bottlenose Dolphin was sighted just before the pilot left the ship. This was another stimulating Oceanwide Expeditions day providing a great variety of interest!

#### Day 4: Tuesday, 23<sup>rd</sup> May 2017 Scotland: Fair Isle

GPS position at 0800: 59°28.2' N, 001°34.9' W

Wind: WNW 5 Sea: moderate Weather: cloudy Temperature: 12°C



We were approaching Fair Isle well before breakfast time, in a fairly settled sea, with slightly overcast conditions. However, what little cloud there was, soon evaporated, treating us to a wonderfully clear

and sunny day with a fresh breeze from the west.

Breakfast over, packed lunches assembled, four zodiacs were launched, and we commenced our landings at Bu Ness, arriving at the sand and stone beach of North Haven. This was the first time in zodiacs for many of us, and it was satisfying to know that all the briefings had worked and there were no hitches.





From there, we all took many different routes; a large party walked eastwards from the landing site to view the puffins nesting in defunct rabbit burrows high on the slopes over the sea. Others made their way along the winding little road that runs most of the island's length, past the famous Bird Observatory with its modern, purpose-built establishment, constructed in 2010. The walk passed through wide open rolling country, dominated by the view of dramatic headlands further ahead, and covered with heavily grazed heathland and pastures. places we saw the Helgoland traps used by the Observatory to humanely record and release birds, contributing to their unique database of migrations in this part of the world.

Many of us visited the intriguing local museum with its rich flavour of the community's history and the little shop (in the latter, some emerging with examples of the famous local knitwear). For others, the main purpose was to see a small selection of the enormous range of bird species

recorded here; treats included northern wheatears, excellent views of nesting kittiwakes, gannets and fulmars, as well as many great skuas (bonxies), whimbrel, purple sandpipers, and even red-backed shrike and others (see species list).

Finally, during the mid-afternoon, it was time to return to Ortelius, via a series of zodiac shuttles from the beach. With a little time in hand, it was possible to divert from the straight route to view the magnificent cliff coastline of the island, through waters dotted with common guillemots and puffins.



Then a turn out towards the ship through clear blue waters rising and falling in a gentle swell.

Back on board, after refreshments, Jan and the team gave us a recap on some of the features we'd seen during the day, and an outline of the plans for the next couple of sea-days, including an optimistic weather forecast for the sea conditions. Prospects for happy whale spotting!

### Day 5: Wednesday, 24th May 2017 At sea towards Jan Mayen

GPS position at 0800: 62°21.7' N, 002°53.7' W

Wind: W 4 Sea: moderate Weather: cloudy Temperature: 11°C



Days at sea can leave lots of time for thinking. Staring out over a calm ocean watching for whales allows for introspection on the days past and where we are heading. In a world where it is now more common to run than to walk, having time to think and reflect away from the internet is valuable.

The day at Fair Isle yesterday had been stunning, a rare blue sky day in the Scottish Islands where more than one got sunburned. Standing on the edge of the cliffs, fulmars swinging overhead, gannets, puffins and others darting to and from their nests, one could feel again small compared to the life in the world. Looking down to the nesting sites of the gannets, though, was a reminder of how dramatically we are influencing the world. As the birds flew in with nesting material to build this year's nest, it was surprising to see a large proportion of plastic netting taking the place of natural material. No

doubt this leads to a more durable nest, but the fact is that these birds aren't the only seagoing animal to suffer from plastic pollution. The Fulmars of the North Sea were recently estimated to be carrying plastic in their stomachs at an astonishing incidence rate of 85 to 95 per cent.

Whether it is plastic packaging coming from developing countries, pre-production



plastic coming from developed countries, or fishing gear from the fishing industry, the amount of plastic waste in the ocean is growing rapidly and will have unforeseen consequences on the wildlife of the ocean. With a lecture on oceanic plastic pollution coming soon, the need for awareness and action is strong, the problem can be slowed relatively easily, it just needs to be done.

As a Fin whale came to the surface to breathe, the mind was focused back to the immediate surroundings. Nevertheless, the lingering thoughts of our effect on the ocean isn't lost as one thinks about how this giant animal feeds, scooping up tons of krill and who knows what else.

Keep yourself informed, do some research, and do something individually for the good of the whole.





### Day 6: Thursday, 25<sup>th</sup> May 2017 At sea towards Jan Mayen

GPS position at 0800: 66°20.4' N, 004°58.9' W

Wind: E 3 Sea: slight Weather: fog Temperature: 7°C



When we woke up, we hadn't crossed the Arctic Circle yet. All the whale stops from yesterday had slowed us down a little. The advantage of this was that we now were fully awake to have a proper

ceremony. After breakfast we were called to the helideck where Dejan and Lilian were waiting for us with hot chocolate (with something extra). When we crossed the Arctic Circle at 66°33′27″ N, Bill and Iain made us pass under the symbolical line and we could take pictures with an Arctic Circle sign — a great way to start the day and for several of us the first time we were officially in the Arctic. In the morning the group on the bow saw several Northern Bottlenose Whales, though they were all quite far away.



After this Sandra gave a lecture on photography, providing us with many tips to make better pictures – very useful as we all had cameras but not always got the results we hoped for. After another splendid lunch we had some time to enjoy the seas, although that became a bit more difficult. The wind had picked up a little, creating more waves and swell and for the first time the doctor was needed to hand out seasickness medicine, even though it wasn't that bad really.

Later in the afternoon we were called to the lecture room again by Aad for a lecture about Jan Mayen. He told us all about this little island that we were about to visit. Nice stories and pictures fueled our enthusiasm for our visit tomorrow even more.

The recap was filled with our plans for our visit to Jan Mayen the next day. Jan gave us an overview of the weather forecast (beautiful sunshine and very little wind) and the possibilities for hikes and landings and Bill illustrated this with even more pictures.



After dinner a documentary was shown about Orcas, but many people stayed outside, in the bar or went to bed early, full of anticipation for tomorrow's activities.



### Day 7: Friday, 26<sup>th</sup> May 2017 Jan Mayen

GPS position at 0800: 70°38.2' N, 008°25.4' W

Wind: NE 5 Sea: moderate Weather: cloudy Temperature: 4°C




Our Expedition Leader's earlier optimistic predictions for the weather at magical, mysterious Jan Mayen were confirmed early in the morning: the landing at Jan Mayen was on! For many of us a visit to this rarely visited island was at the top of this cruise's wish list.



The hikers departed first as they needed time to cover the 10-km walk across the island. A landing was made at Båtvika, a small bay near the 200-metre high mast of the no longer operational LORAN navigation station. On approaching the coast both the black lava and the abundant green moss were noteworthy. We were greeted by the "stasjonssjef", the commanding officer of the 18-strong Norwegian station crew. He gave a short

introduction to the island and mentioned do's and don'ts. We were free to wander around the station, do bird spotting or visit the shop for postcards and souvenirs. While the first hikers set off, a queue was formed as the small station shop could only accommodate 5 people at one time!





The hikers having left *Ortelius*, those who would not do the walk across the island to Kvalrossbukta, also left for Båtvika. They, however, were to return to the ship at noon to join in a circumnavigation of Sør Jan, as the southern half of the island is called.

Beerenberg, the 2277-metre high volcano on Nord Jan refused to reveal its beauty and the snow-and glacier-covered top remained shrouded in clouds for the rest of the day. Jan Mayen is of volcanic



origing, seated on top of a so-called hot spot near the Mid-Atlantic Ridge. Recent eruptions of Beerenberg were in 1970 and in 1985; earthquakes every now and then rock the station's buildings. While Beerenberg dominates the northern half of the island, lower, extinct volcanoes dot Sør Jan, the highest peak here being 769 metres. Erosion and frost wear have done a thorough job in grinding down the volcano tops.

Those who had returned to *Ortelius* enjoyed the sight of the steep cliffs as we sailed around the southern half of the island. After rounding Sørkapp we passed some of the beaches where the Dutch whaling stations were active between 1616 and 1648; by then, merciless hunting had just about eliminated the whale population around Jan Mayen and the installations (blubber ovens, tents and wooden houses) were dismantled and taken home, or simply abandoned.



In the meantime the hikers were on their way from the station to Kvalrossbukta at the other side of the island. Although the island at this point is only 3,5 kms across, the 10-km road has to cross the low hills on what is called Mid Jan. The hikers were fascinated by the bleak volcanic landscape, and many sat down to absorb this

magical place. Everyone took his or her time to cross the island, while the bird watchers managed to spot quite a few species in this barren landscape. Lunch was eaten with perhaps the strangest view ever.

At about 4 o'clock *Ortelius* started disembarking the passengers who had sailed around the southern part of the island, while the first hikers had already arrived at Kvalrossbukta, a site of former Dutch whaling activity. Countless logs, originating from the Siberian coast, were littered along the coast. At one place, planks, probably from former Dutch whaling houses, were sticking out of the sand, while fragments of the frost-shattered yellow so-called *IJssel-stones*, which the Dutch ships brought with them as ballast to later use them for foundations of their houses and blubber ovens, were spread all



over the black beach at the far side of Kvalrossbukta, toward Brielsche Toren. It looks as if the waves and erosion are quickly destroying the last evidence of the Dutch presence here some 400 years ago.

By 6 o'clock the last zodiac departed for *Ortelius*, with the station commander and two of his crew waving us goodbye from the beach.

Now *Ortelius* set off for the pack ice. A few hardy photographers defied the cold wind for a few last pictures of the glaciers coming down Beerenberg. A most remarkable day had ended!

#### Day 8: Saturday, 27<sup>th</sup> May 2017 At sea and in the ice

GPS position at 1200: 74°13.7' N, 006°17.6' W

Wind: ENE 3 Sea: slight Weather: cloudy Temperature: 0°C



Another day at sea! Just like any other?

Pre-breakfast Orcas were enough to rouse even the most committed of duvet worshippers and see them pile on their arctic layers to hit the outer decks. A pod containing at least two males was cruising around, coming very close to the ship for those lucky enough to be in the right place at the right time. An hour was spent enjoying these magnificent sea mammals, giving plenty of opportunities for the photographically-minded to fill their memory cards! But enough about whales ...

Shortly after our morning repast, rumours spread through passengers and staff alike regarding stow-aways onboard the vessel. A group of snow buntings had been caught cadging a lift northward to take the strain off their wings during their annual migration. A thought must be spared for these



seemingly delicate wee creatures. With a wingspan of around 18 cm and weighing only a handful of grams, these daring aviators were probably undertaking a long mission across the wide expanse of the North Atlantic to spend the breeding season in Greenland. They added a certain calm to the days' voyage with their little chirrups – a much gentler sound than that of *Ortelius*! Needless to say, they had probably become the most photographed species enroute.... that is, until the early evening.

Arjen pulled out an absolute winner with his sighting of three polar bears shortly after the *Ortelius* hit the ice: a mother and two well-fed cubs. A real joy to see this young family looking so healthy! Around half an hour was spent with the group of polar bears. Or should I say *aurora*? The collective noun for this particular member of the ursine family is indeed 'an aurora of polar bears'! Though whether three is large enough to be classed as a group is a matter for a separate discussion. Semantics aside, what a wonderful way to end the day – so yep, just another sea day on the good ship *Ortelius* ...





#### Day 9: Sunday, 28<sup>th</sup> May 2017 At sea and in the ice

GPS position at 1200: 75°57.5' N, 003°55.1' W

Wind: N 4 Sea: ice Weather: cloudy Temperature: -4°C



Bang, scrape, crunch ... passengers awoke to the sounds of *Ortelius* gently slipping through the ice-covered sea. This was exciting ... after the superb sighting of three bears the previous evening, passengers were eager to line the rails of the deck and bridge to be the first to spot the next Arctic wildlife. Outside the temperature was -3 degrees centigrade and the sea -1, and a slight breeze ensured a chill in the air.

On the bridge, hour after hour, a reassuring monologue from the captain and confirming replies from the helmsman ... Starboard 15... Starboard 15... Hard to Starboard... Hard to Starboard... Ease to 10... Ease to 10... Midships... Midships... Midships... Rudder hard to Port... Hard to Port... Hard to Port now... Okay... Midships... Hard to Starboard... Ease to 5... Ease to 5... Midships... Rudder Midships... very good. Starboard 15... Starboard... Hard to Starboard... Ah! The phone is ringing!

On the horizon, what appeared to be a jumble of heaped-up ice proved to be a mirage effect. Lots of open water and every now and again a sighting of hooded seals on ice flows.





Two superb, highly educational lectures during the day: in the morning, by lain, 'Sea Ice' and in the afternoon, by Bob, 'Selkies – the life of northern seals', had passengers entranced.

A relaxing morning and afternoon ... no real excitement but then a cry from the bow ... 'Ross's Gull' ... and louder chorus of voices: 'Ross's Gull', had everyone scurrying for their cameras and hastening onto

the foredeck. The hero of the hour was Ingmar, one of our eagle-eyed bird-spotters. This was the highlight sighting of the voyage, a rare and beautiful bird, normally found much further east. Bill quickly drew a cartoon certificate which was then presented to the proud spotter.

The scheduled Arctic BBQ on the helicopter deck was cancelled as the hotel staff thought it rather cold. A pity, as eventually the sun came out and it was a rather pleasant evening with *Ortelius* amidst the ice.



(Photo of the Ross's Gull by passenger Yvonne Bischofs)

### Day 10: Monday, 29th May 2017 At sea towards Spitsbergen/Svalbard

GPS position at 0800: 76°30.4' N, 001°44.4' E

Wind: N 6 Sea: moderate Weather: cloudy Temperature: -2°C



The delightful evening of the previous night wasn't with us the next day unfortunately, as we started, some way south of the ice, in a fresh northwesterly wind, grey clouds, and to put it gently, a rather lumpy sea. Throughout the day the weather conditions deteriorated with wind piping up to about force 7 and sea conditions becoming worse to the extent that the foredeck had to be closed, even for the most intrepid birders.

However, undeterred, we had a full programme on board. An early sighting of fin whales was enjoyed by many; we slowed and maneuvered gently to obtain closer views, and this was amply rewarded with the spectacle of these very large animals (second only to blue whales) cruising through the water, their sharp backward-pointing fins slicing through the choppy seas.

Alex commenced the lecture programme with a provocative and enlightening talk on the worrying amount of discarded plastic in our seas; where it comes from and what needs to be done. This caused much discussion and questions from his audience.



The afternoon kept everyone busy with talks. Jan gave a mandatory briefing on safety with polar bears, what to do and, very importantly, what not to do. He continued with a lecture on the history of Spitsbergen, the early explorers and the development of human settlements on the island. This was followed by a very thoughtful talk by Bill on marine art and the politics and emotion behind the different genres. The turbulent seas illustrated by the artists settled in to an appropriate context as *Ortelius* rolled and pitched with occasional thumps as we hit waves, as Bill described the feelings of marine artists becoming aware of their own mortality.

A lighter vein developed up in the bar, where we had a recap (both intellectual and liquid) about the forthcoming day's events. This also included an appropriate addition to Alex's talk, with a briefing by two researchers surveying plastic debris and pollution in Spitsbergen and Jan Mayen. And finally, there was an evening talk by Aad, about life in today's Svalbard, the current general name for the complex of islands which includes Spitsbergen, the largest, although the Dutch keep insisting on calling Svalbard Spitsbergen! Local bear activities were highlighted as were the challenges facing Svalbard by a changing climate and the consequent avalanches, mudslides and cracking houses.

## Day 11: Tuesday, 30<sup>th</sup> May 2017 Poolepynten & Ymerbukta

GPS position at 0800: 78°26.07' N, 011°56.0' E

Wind: NW 3 Sea: smooth Weather: partly cloudy Temperature: 5°C



The day dawned calm and sunny, and what a perfect day to conclude our cruise from Europe to Svalbard! The sun of course hadn't set in several days, nevertheless, the early morning light illuminating Prins Karls Forland was beautiful as we sailed towards Poolepynten.

It had been a wonderful trip, starting in summertime Netherlands, where we walked around in tshirts, to what felt like springtime Arctic. There was still snow in reasonable quantities on the ground here, and although it would melt soon, the migratory birds were starting to arrive. As we watched walrus in the morning, some counting trash pieces for the study of Arctic beach plastic litter, Purple Sandpipers skittered around our feet, displaying to their mate.





As we cruised under the blue sky around Ymerbukta, we were able to catch a few great sightings of King Eiders, also displaying to their mates. Even on the way to Ymerbukta, the Blue whales that we saw were...not displaying to their mates. Anyway, it's good to see the whales back again this year after several blue whales spent the majority of last summer in the area outside of Longyearbyen.

Soon the snow will melt, and the hills of Spitsbergen will turn green and the flowers will bloom. Summer comes quickly in the Arctic and lucky are those who get to experience it.





## Day 12: Wednesday, 31st May 2017 Longyearbyen

GPS position at 0800: 78°14.0' N, 015°36.7' E

When *Ortelius* arrived at the port of Longyearbyen it was hard to believe all those days had passed since we had left Vlissingen – it seemed like yesterday, yet also a long time ago. We had sailed the North Sea and the North Atlantic, we had been in what had felt almost like summer on Fair Isle and in the ice far north. We had explored beautiful places in Scotland, set foot on Jan Mayen and travelled under the midnight sun. Of all our lucky and truly amazing wildlife sightings, the most special ones certainly had been the Polar Bear mother with her cubs, the Orcas and the elusive Ross's Gull. Even our last morning on board *Ortelius* proved to be expedition-like: it had us disembarking into the zodiacs, being shuttled to the small pier of Longyearbyen.

After our unforgettable trip to the North we were rich in memories and knowledge about the Arctic and its wildlife. It was sad to say goodbye to the ship and crew and to the new friends we had made during this trip. But we were also full of anticipation and looking forward to returning to the high latitudes soon – the polar bug clearly had gotten hold of us. This trip will last us a lifetime – in our memories, in our imaginations, and in our dreams. And for those who would stay on for the next voyage, new adventures were just a few hours away ...

Thank you all for such a wonderful voyage, for your company, good humour and enthusiasm. We hope to see you again in the future, wherever that might be!

#### **Total distance sailed on our voyage:**

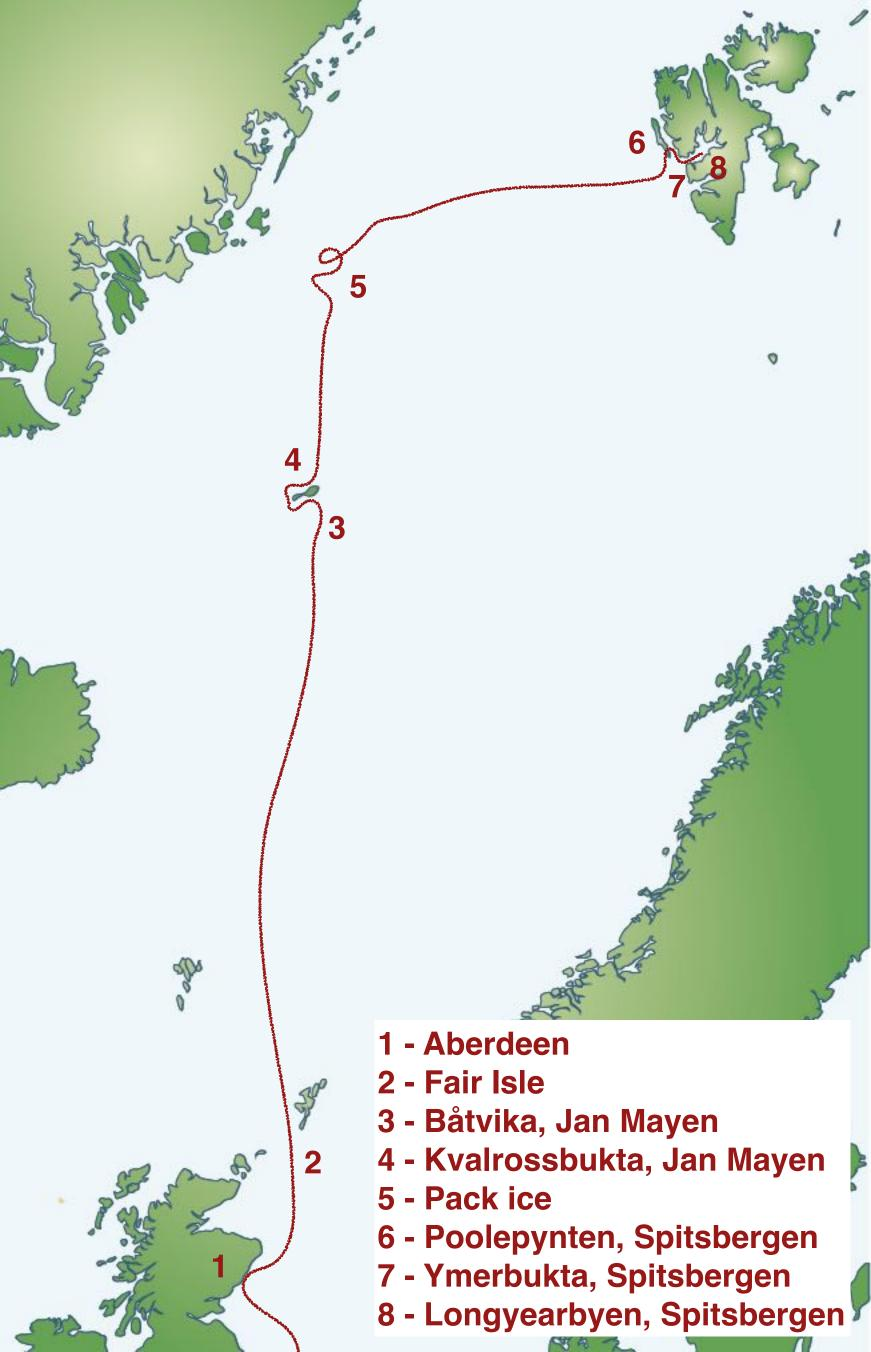
1.620 nautical miles (3.000 km)

Furthest North: 78°26.4′ N / 011°54.9′ E

On behalf of Oceanwide Expeditions, Captain Mika Appel, Expedition Leader Jan Belgers, Hotel Manager Dejan Nikolic and all the crew and staff, it has been a pleasure travelling with you.



World's Leading Polar Expedition Operator



English Name	Latin	Dutch
Northern Fulmar	Fulmarus glacialis	Noordse stormvogel
Gannet	Sula bassana	Jan van Gent
Shag	Phalacrocorax aristotelis	Kuifaalscholver
Tufted duck	Aythya fuligula	Kuifeend
Common eider	Somateria mollisima	Eider
Ruff	Philomachus pugnax	Kemphaan
Oystercatcher	Haematopus ostralegus	Scholekster
Redshank	Tringa totanus	Tureluur
Dunlin	Calidris alpina	Bonte Strandloper
Golden plover	Pluvialis apricaria	Goudplevier
Ringed plover	Charadrius hiaticula	Bontbekplevier
Purple sandpiper	Calidris maritima	Paarse Strandloper
Common snipe	Gallinago gallinago	Watersnip
Great skua (Bonxie)	Stercorarius skua	Grote Jager
Parasitic (Arctic) skua	Stercorarius parasiticus	Kleine Jager
Greater black backed gull	Larus marinus	Grote Mantelmeeuw
Herring gull	Larus argentatus	Zilvermeeuw
Common gull	Larus canus	Stormmeeuw
Kittiwake	Rissa tridactyla	Drieteenmeeuw
Arctic tern	Sternapardisea	Noordse Stern
Common guillemot	Uria aalge	Gewone Zeekoet
Black guillemot	Cepphus grylle	Zwarte Zeekoet
Razorbill	Alca torda	Alk
Puffin	Fratercula arctica	Papegaaiduiker
Swift	Apus apus	Gierzwaluw
Rock dove	Columba livia	Rotsduif
Skylark	Alauda arvensis	Veldleeuwerik
Barn Swallow	Hirundo rustica	Boerenzwaluw
House martin	Delichon urbica	Huiszwaluw
White Wagtail	Motacilla alba	Witte Kwikstaart
Yellow wagtail	Motacilla flava	Gele Kwikstaart
Pied wagtail	Motacilla alba	Rouwkwikstaart
Rock pipit	Anthus petrosus	Oeverpieper
Tree pipit	Anthus trivialis	Boompieper
Meadow Pipit	Anthus pratensis	Graspieper
Wren	Troglodytes troglodytes	Winterkoning
N Wheatear	Oenanthe oenanthe	Tapuit
Blackbird	Turdus merula	Merel
Common redstart	Cercomela melanura	Gekraagde Roodstaart
Robin	Erithacus rubecula	Roodborst
Willow warbler	Phylloscopus trochilus	Fitis
Chiffchaff	Phylloscopus collybita	Tjiftjaf
Common Whitethroat	Sylvia communis	Grasmus
Blackcap	Sylvia atricapilla	Zwartkop
Red backed shrike	Lanius collurio	Grauwe Klauwier
Starling	Sturnus vulgaris	Spreeuw
Magpie	Pica pica	Ekster
Twite	Carduelis flavirostris	Frater
House sparrow	Passer domesticus	Huismus

#### Birds and Mammals of N Atlantic & Svalbard 20-31 May 2017

English Name	Latin	Dutch	20-mei	21-mei	22-mei	23-mei	24-mei	25-mei	26-mei	27-mei
Great Northern Diver	Gavia immer	ljsduiker					х			
Red-throated diver	Gavia stellata	Roodkeelduiker								
Northern Fulmar	Fulmarus glacialis	Noordse stormvogel		х	х	Х	х	х	х	х
Manx shearwater	Puffinus puffinus	Noordse Pijlstormvogel		х						
Northern Gannet	Sula bassana	Jan-van-gent	х	х	х	Х	х	х		х
Shag	Phalacrocorax aristotelis	Kuifaalscholver			х					
Spoonbill	Platalea leucorodia	Lepelaar	х							
Whooper Swan	Cygnus cygnus	Wilde zwaan								
Bean Goose	Anser fabalis	Taigarietgans								
Pink-footed Goose	Anser brachyrhynchus	Kleine rietgans								
Barnacle Goose	Branta leucopsis	Brandgans								
White-fronted Goose	Anser albifrons	Kolgans								
Greylag Goose	Anser anser	Grauwe gans				Х			х	
Brent Goose	Branta bernicla	Rotgans								
Snow Goose	Chen caerulescens	Sneeuwgans								
Eurasian Wigeon	Anas penelope	Smient								
Eurasian Teal	Anas crecca	Wintertaling								
Mallard	Anas platyrhynchos	Wilde eend				Х				
Northern Pintail	Anas acuta	Pijlstaart								
Tufted Duck	Aythya fuligula	Kuifeend				Х	х			
Common Eider	Somateria mollissima	Eidereend			х	Х			х	
King Eider	Somateria spectabilis	Koningseider								
Steller's Eider	Polysticta stelleri	Stellerseider								
Long-tailed Duck	Clangula hyemalis	Ilseend							х	
Black Scooter	Melanitta nigra	Zwarte zee-eend								
Common Goldeneye	Bucephala clangula	Brilduiker								
Gyrfalcon	Falco rusticolus	Giervalk								
Rock Ptarmigan	Lagopus mutus hyperboreus	Spitsbergen Sneeuwhoen								
Eurasian Oystercatcher	Haematopus ostralegus	Scholekster	Х		х	Х	х			
Ringed Plover	Charadrius hiaticula	Bontbekplevier				Х			х	
European Golden Plover	Pluvialis apricaria	Goudplevier				Х	Х			
Sanderling	Calidris alba	Drieteenstrandloper								
Pectoral Sandpiper	Calidris melanotos	Gestreepte strandloper								
Purple Sandpiper	Calidris maritima	Paarse strandloper				Х			Х	
Red Knot	Calidris canutus	Kanoetstrandloper								х

Dunlin	Calidris alpina	Bonte strandloper	Х			Х				
Whimbrel	Numenius phaeopus	Regenwulp			х	х				х
Common Redshank	Tringa totanus	Tureluur				х				
Ruddy Turnstone	Arenaria interpres	Steenloper				х			х	х
Common snipe	Gallinago gallinago	Watersnip				х	х			
Grey Phalarope	Phalaropus fulicarius	Rosse franjepoot								
Red-necked Phalarope	Phalaropus lobatus	Grauwe franjepoot								
Pomarine Skua	Stercorarius pomarinus	Middelste jager						Х	х	х
Arctic Skua	Stercorarius parasiticus	Kleine jager				Х			х	
Long-tailed Skua	Stercorarius longicaudus	Kleinste jager					х	х		х
Great Skua	Stercorarius skua	Grote jager		х		х	х	х		х
Sabine's Gull	Xema sabini	Vorkstaartmeeuw								
Black-headed Gull	Larus ridibundus	Kokmeeuw	х		Х		Х		х	
Common/Mew Gull	Larus canus	Stormmeeuw			Х	Х			х	
Glaucous Gull	Larus hyperboreus	Grote Burgemeester							х	х
Iceland gull	Larus glaucoides	Kleine burgemeester								
Herring Gull	Larus argentatus	Zilvermeeuw	Х	х	х	Х				
Lesser black-backed Gull	Larus fuscus	Kleine mantelmeeuw		x		х	х		х	
Great black-backed Gull	Larus marinus	Grote mantelmeeuw	Х	х	х	х			х	
Kittiwake	Rissa tridactyla	Drieteenmeeuw		x	Х	Х	Х	х	х	х
Ross' Gull	Rhodostethia rosea	Rossmeeuw								
Ivory Gull	Pagophila eburnea	Ivoormeeuw								х
Common tern	Sterna	Visdief	Х		Х					
Arctic Tern	Sterna paradisaea	Noordse stern			Х	Х			х	х
Sandwich tern	Sterna sandvicensis	Grote Stern	X		Х					
Little tern	Sterna albifrons	Dwergstern	Х							
Common Guillemot	Uria aalge	Zeekoet		х	Х	Х		Х		
Brunnich's Guillemot	Uria lomvia	Kortbekzeekoet							х	х
Razorbill	Alca tadorna	Alk		х	х					
Black Guillemot	Cepphus grylle	Zwarte zeekoet				Х			х	х
Little Auk	Alle alle	Kleine alk							х	х
Puffin	Fratercula arctica	Papegaaiduiker			Х	Х			х	
Collared dove	Streptopelia decaocto	Turkse Tortel		х		Х				
Rock dove	Columbia livia	Rotsduif			х	х				
Swift	Apus apus	Gierzwaluw				Х				
Skylark	Alauda arvensis	Veldleeuwerik			Х	х				
Barn Swallow	Hirundo rustica	Boerenzwaluw		х	Х	Х				
Sand martin	Riparia riparia	Oeverzwaluw			Х					
House martin	Delichon urbica	Huiszwaluw			х	х				

White Wagtail	Motacilla alba	Witte Kwikstaart			х		х	
Rock pipit	Anthus petrosus	Oeverpieper		х	х			
Meadow Pipit	Anthus pratensis	Graspieper			х			
Pied wagtail	Motacilla alba	Rouwkwikstaart		Х	х			
Stonechat	Saxicola torquata	Roodborsttapuit			х			
Wren	Troglodytes troglodytes	Winterkoning		х	х			
Dunnock	Prunella modularis	Heggemus		Х	Х			
Wheatear	Oenanthe oenanthe	Tapuit			Х		Х	
Blackbird	Turdus merula	Merel		х	х		Х	х
Common redstart	Phoenicurus phoenicurus	Gekraagde Roodstaart			Х			
Robin	Erithacus rubecula	Roodborst		х	х			
Reed warbler	Acrocephalus scirpaceus	Kleine Karekiet	х					
Willow warbler	Phylloscopus trochilus	Fitis			Х			
Chiffchaff	Phylloscopus collybita	Tjiftjaf			Х			
Common Whitethroat	Sylvia communis	Grasmus			х			
Starling	Sturnus vulgaris	Spreeuw		Х	Х			
Snow Bunting	Plectrophenax nivalis	Sneeuwgors						х
Redpoll	Carduelis flammea	Barmsijs						
Lapland longspur	Calcarius Iapponicus	ljsgors						
Fieldfare	Turdus pilaris	Kramsvogel						
Redwing	Turdus iliacus	Koperwiek						
Magpie	Pica pica	Ekster		Х	Х			
Raven	Corvus corax	Raaf		Х				
Twite	Carduelis flavirostris	Frater			х			
Linnet	Carduelis cannabina	Kneu		Х				
Yellowhammer	Emberiza citrinella	Geelgors		Х				
Brambling	Fringilla montifringilla	Keep						

#### MAMMALS

English	Latin	Dutch				
Walrus	Odobenus rosmarus	Walrus				
Bearded seal	Erignathus barbatus	Baardrob				
Ringed seal	Phoca hispida	Ringelrob				
Harp seal	Pagophilus groenlandicus	Zadelrob				х
Hooded seal	Cystophora cristata	Klapmuts				

Common /Harbour seal	Phoca vitulina	Gewone zeehond	х	х	х				
Grey seal	Halichoerus grypus	Grijze Zeehond	х						
Minke Whale	Balaenoptera acutorostrata	Dwergvinvis	х				х	х	х
Sei Whale	Balaenoptera borealis	Noordse vinvis							
Blue Whale	Balaenopentera musculus	Blauwe vinvis							
Fin Whale	Balaenoptera physalus	Gewone vinvis				Х			
Humpback Whale	Megaptera novaeangliae	Bultrug							
Bowhead whale	Balaena mysticetus	Groenlandse walvis							
Sperm Whale	Physeter macrocephalus	Potvis							
Narwhal	Monodon monoceros	Narwal							
Long finned pilot whale	Globicephala melas	Griend				х			
Northern Bottlenose Whale	Hyperoodon ampullatus	Butskop				х	Х		x
Orca (Killer Whale)	Orcinus orca	Orka					х		х
White-beaked Dolphin	Lagenorhynchus albirostris	Witsnuitdolfijn					Х		
Bottle nosed dolphin	Tursiops trunctatus	Butskop		х					
Beluga	Dephinapterus leucas	Beloega							
Polar Bear	Ursus maritimus	ljsbeer							х
Arctic Fox	Alopex lagopus	Poolvos							
Spitsbergen Reindeer	Rangifer tarandus platyrhynchus	Rendier							
Sibling vole	Microtus rossiaemeridionalis	Oostelijke veldmuis							
Short tailed Vole	Microtus agrestis	Aardmuis							

28-mei	29-mei	30-mei
Х	Х	Х
	Х	Х
		х
	х	х

		Х
х		
x x		Х
х	х	Х
х	х	х
х		
x x x		
х	х	х
х	х	х
x x	x x	х
		х
·		

х	х	х
х	х	х
х	х	х
х	х	х
x	X	x
X	X	x
X	X	x
X	X	X
X	X	X
X	X	X
X	X	X
X	X	X
X	X	X
X	X	X
X	X	X

	Х
	Х
	Х
Х	
Х	

	Х
	Х
Х	
	Х
·	Х



## PHOTOGRAPHY CONTEST 2017

# Your chance to win a € 1000 gift voucher for your next polar adventure.

EVERYONE KNOWS A PICTURE IS WORTH A THOUSAND WORDS, BUT DID YOU KNOW THAT YOUR PHOTOS MIGHT NOW ALSO BE WORTH A € 1000 GIFT VOUCHER?

#### Share your experience!

Did you catch a rare seabird on the fly? Do you have a panorama of the Northern Lights filling the sky? Did you get up close and personal with a penguin? Did you capture a look of awe or wonder on a fellow passenger's face?

If you've been a passenger on any one of our past voyages we want to see your pictures.

You're free to send in as many pictures as you wish. The best pictures are the ones that capture what it's like to take one of our special expeditions to the remote and beautiful ends of the Earth.



### **UPLOAD YOUR PHOTO AT**

## WWW.OCEANWIDE-EXPEDITIONS.COM/GALLERY

The size of your photo should be between 2MB and 8MB. Our lucky winners will be contacted by e-mail and Facebook by January 15, 2018.

Read the terms and conditions of the contest on www.oceanwide-expeditions.com/page/contest-terms





# TRAVEL WRITING COMPETITION 2017

# Your chance to win a \$ 1000 gift voucher for your next polar adventure.

FANCY YOURSELF AS A TRAVEL WRITER? ENTER OUR ANNUAL TRAVEL WRITING COMPETITION AND YOU JUST MIGHT WIN YOURSELF A \$ 1000 GIFT VOUCHER FOR YOUR NEXT POLAR ADVENTURE.

#### Write about your experience!

What was it like to camp out under the Antarctic sky? Was it scary when you encountered a polar bear? Was this your first cruise and were you nervous about crossing open waters?

After all, how your expedition made you feel is what you're going to carry with you for the rest of your life. If you share your experience you just might win yourself a \$ 1000 gift voucher for your next polar adventure.

#### Here's what you need to do:

- 1. Write a post (600 1200 words) in Dutch, English, or German about what excited you the most on your Oceanwide Expeditions cruise. The topic is entirely up to you.
- 2. Make sure you add tiles and subtitles to the story.

- 3. Create a hyperlink or two inside of your post that links back to the particular trip you took as found on our website. The link could connect to the ship's page, the trip itinerary, the particular destination's page, or perhaps a page related to one of the activities you enjoyed.
- 4. Add 3 to 5 pictures (they should be 2 MB minimum in size, in landscape format and attached separately when you decide to send your entry to us).
- 5. Post it online and send us the URL where your story is published. **OR** send your post to us at marketing@oceanwide-expeditions.com. Either way, make sure you include your full name and e-mail address.
- 6. Spread the word!



## ENTRIES CLOSE DECEMBER 31

Our lucky winners will be contacted by e-mail and Facebook by January 15, 2018

Read the full terms and conditions on oceanwide-expeditions.com/page/contest-terms



## Jan Belgers - Expedition Leader



Belgers, from the Ian Netherlands, has been guiding Polar voyages for many years now. His first experience with the Polar Regions was in 1990 when he joined a scientific expedition from Iceland Kapp Farvell in Greenland for the World Ocean Circulation Experiment (WOCE). In 1992 he ioined another scientific expedition, the Winter Weddell Gyre Study (WWGS) into the

remote Weddell Sea, and wintered there. During these expeditions Jan got bitten by the Polar Bug and he therefore has been coming back frequently. Jan's professional background is in marine ecology, to be precise macro-benthic ecology, but he quitted science years ago and now works full-time as a professional guide and expedition leader in the high northern and southern latitudes. Besides guiding on Ortelius, Jan is regularly guiding on sailing vessels such as Noorderlicht.

## Arjen Drost - Guide & lecturer



When Arjen arrived in Spitsbergen for the first time in 1999 as a biology student, he fell in love with the Arctic. After three summers of research on Barnacle Geese in Ny Ålesund, Spitsbergen he started guiding in small expedition cruise ships for Oceanwide Expeditions. Here he loves to share his passion for the Polar Regions with others.

Arjen was born in the Netherlands and soon started watching birds. Many hours were spent finding and watching birds in the local neighbourhood and enjoying nature. His choice to start studying biology came to no surprise for anybody. During this study he specialized in ecology, especially the interaction between herbivores and plants.

For ten years Arjen has combined guiding in the Arctic with a full time teacher job at a secondary school in the Netherlands, where he taught biology. Now he gave up his teaching job to become a fulltime expedition guide.

In his spare time Arjen is a keen nature and wildlife photographer, giving photo workshops and lectures and is co-author of several Dutch books on nature photography.

Arjen speaks English, Dutch and German.

## Biography – Bob Brown



Bob Brown was brought up in Sussex, as a child getting soaked exploring for marine beasts and birds. University in Belfast and a PhD on mollusc ecology and oystercatcher feeding, led to research in Sweden, before moving to Jamaica to develop oyster farming based on mangrove systems, as well as lecturing, rearing hawksbill turtles and discovering the diverse butterfly life.

Back in Northern Ireland, for about ten years he managed the National Trust's Strangford Lough Wildlife for its birds and marine wildlife, writing a widely acclaimed book on them. In 1991 he became Director of RSPB's operations in N Ireland, working on the Province's most important birds and their habitats. In 2004 he because Chair of the Northern Ireland Biodiversity Group; and for nine years contributed to the work of Northern Ireland's Council for Nature Conservation and the Countryside. For many years he has been a member of the UK's Joint Nature Conservation Committee, chairing their Marine Protected Areas working group.

He also travels widely, notably in the Arctic, Antarctic, and Patagonia as well as other parts of South America, where he leads natural history tours. His main interests are the rich bird life (particularly seabirds), whales and other sea mammals, and the wealth different habitats to be found. In 2004 he was awarded an OBE for services to nature conservation.

**Alex Chavanne** 

Born: Oakland California

**Home: Lofoten Islands, Norway** 



With an academic background in the natural sciences, and nearly a decade of experiencing leading groups through wilderness settings, Alex feels at home outdoors. His work as guide, expedition leader and logistics manager, and his passion for the outdoors has taken him around the world.

He has begun living the endless summer, travelling and working from pole to pole. Alex has been a kayak guide in Chilean Patagonia, spent the night on bear watch for scientists in NE Greenland, and through it all has found a fascination in lichen. While also interested in other cryptogams, the ubiquity and color of lichen has fed his addiction for travel and photography. When not nestled in the miniature forests of lichen, he can be found skiing, hiking and paddling at home in the north of Norway.

## Sandra Petrowitz - Guide & lecturer



From early on, Sandra has been a dedicated naturalist, traveler and photographer. Fueled by curiosity and a deep passion for being out and about, her extensive journeys have led her (and her camera) across the globe. When visiting the polar regions for the first time she immediately fell for the high latitudes' nature and light. So besides stories and photos, she brought home the polar bug. She has been returning frequently to the Arctic and Antarctica ever since.

Holding a degree in journalism, Sandra has a background in working as an editor, free-lance journalist and writer for more than 15 years. An avid nature, wildlife and travel photographer, she has a wide interest in all kinds of nature and wildlife observations. Sandra leads specialized photo trips to the polar regions but also to places like Botswana and Jordan, and has published two books on travel photography. A third is in the making.

### Iain Rudkin



A love for travel alongside a passion for mountains, wild places and photography has allowed lain to fulfil many a childhood dream. Equally at home in his native Scottish mountains as in the polar regions, lain has been fortunate enough to be able to combine his enthusiasm for the wilderness with a real life job - a privilege not lost on him!

This 'work' has led him to over winter three times in Antarctica, explore and climb unclimbed peaks as well as getting covered head to toe in penguin guano...it's not all glamorous!

lain has a broad general knowledge of many subjects from polar history and travel through to wildlife and photography so feel free to grab him on board with your questions!



## **Bill Maclean Smith**

Bald, blue-eyed, patriotic but not fanatical, tartan-clad, hairy-chested, yellow wellie and kilt wearing, energised, fun loving Scotsman.

50 years teaching / 36 years Head of Art and Design Ellon Academy, Artist / Designer / Illustrator / Cartoonist 50 years experience in Adventure Education

Royal Yachting Association Advanced Powerboat Instructor Royal Yachting Association Senior Sailing Instructor Royal Yachting Association Windsurfing Instructor British Association of Ski Patrollers First Aid Trainer UK and the Alps. British Canoe Union Open Canoe Instructor British Caving Association Cave Leader.

Depute Leader Glenshee Ski Patrol Team – Skis everyday during the winter Member of the Federation Internationale de Patrolles De Ski Avalanche Committee

President of Lochinver Highland Games Committee Crofter – Assynt, North West Highlands

### **Safety Expert**

Oceanwide Expeditions Guide Arctic / Antarctic Adventure Sports –Windsurfing / Sailing / Powerboating / Skiing / Canoeing Loves excitement - art and design, mountains and the sea

#### Lectures

A Taste of Scotland – History of Whaling Arctic – History of Whaling Antarctic Paintings of the sea

## Aad Wever from The Netherlands.

With parents born in the small "Zuiderzee" villages in West-Friesland, the Netherlands it was only natural that an interest in the Dutch whaling history arose with Aad at an early age. In those days it was still politically correct to deal with whaling in the Dutch curriculum...

The first visit to the Arctic was a 10-day visit to the Norwegian island of Jan Mayen. The bleak volcanic

island, the snow storms covering the black lava made a lasting impression, as did the journey back to Bodø in Norway aboard *M/V Lance* in gale force 12.

Svalbard followed quickly. Its history, nature, wildlife but above all the splendid light of the Arctic have produced a great fan of this very special part of the world. This year is Aad's 12<sup>th</sup> season at Svalbard. Aad recently retired from teaching at Saxion University of Applied Science in Enschede, The Netherlands.

During this expedition cruise we hope to turn you into fans of the Arctic!

