ORDINANCE 2023-01

AN ORDINANCE OF THE CITY OF MADEIRA BEACH, FLORIDA, ADOPTING THE MADEIRA BEACH JOHN'S PASS VILLAGE ACTIVITY **CENTER PLAN; PROVIDING FOR AN INTRODUCTORY STATEMENT OF PLAN PURPOSE AND OVERVIEW; PROVIDING FOR BACKGROUND** HISTORY AND COMMUNITY ENGAGEMENT; PROVIDING FOR THE PLAN AREA, EXISTING AND PROPOSED USES AND DENSITY/INTENSITY STANDARDS, AND DISTINCT CHARACTER DISTRICTS; PROVIDING FOR TRANSPORTATION IMPACTS AND CONNECTIVITY: PROVIDING FOR COASTAL HIGH HAZARD AREA **CONSIDERATIONS; PROVIDING FOR PLANNING AND URBAN DESIGN PRINCIPLES: PROVIDING FOR IMPLEMENTATION STRATEGIES:** PROVIDING FOR TRANSMITTAL TO, AND CONSIDERATION BY, FORWARD PINELLAS AND THE COUNTYWIDE PLANNING AUTHORITY; PROVIDING FOR TRANSMITTAL TO THE FLORIDA STATE DEPARTMENT OF ECONOMIC OPPORTUNITY FOR THEIR **REVIEW AND COMMENT: PROVIDING FOR THE FILING OF THIS** AMENDMENT IN THE OFFICE OF THE CITY CLERK; PROVIDING FOR **CONFLICT; PROVIDING FOR SEVERABILITY; AND PROVIDING FOR** AN EFFECTIVE DATE.

- **WHEREAS,** the John's Pass Village Activity Center Plan is a comprehensive attempt to memorialize the character and function of this tourist, commercial, residential and cultural center, and to provide for its future enhancement and revitalization; and
- **WHEREAS,** the John's Pass Village Activity Center Plan will establish the standards and means to preserve and enhance the existing character, uses, and desired density/intensity of this important economic and community focal-point; and
- WHEREAS, John's Pass Village serves as an important tourist and visitor destination for the City of Madeira Beach, Pinellas County and the surrounding area; and
- **WHEREAS**, the John's Pass Village Activity Center Plan will reconcile inconsistencies between existing land use characteristics and standards of the City and Countywide Future Land Use Plans; and
- **WHEREAS**, the John's Pass Village Activity Center Plan has been prepared consistent with and in furtherance of the City of Madeira Beach Comprehensive Plan; and

- **WHEREAS**, the John's Pass Village Activity Center Plan has been prepared consistent with the Activity Center Plan Category of the Pinellas County Countywide Rules, Section 2.3.3.15, the purpose of which is to "recognize those areas of the county within each local government jurisdiction that have been identified and planned for in a special and detailed manner, based on their unique location, intended use, appropriate density/intensity, and pertinent planning considerations," and
- WHEREAS, the John's Pass Village Activity Center Plan has been prepared consistent with the Countywide Rules, Article 2, DIV. 2.3, and Article 6, DIV. 6.2 in order that it may be submitted and considered for approval as an amendment to the Countywide Plan as a Community Center Subcategory Activity Center that will enable the City Future Land Use Map and Countywide Plan Map to be consistent with one another.

NOW THEREFORE BE IT ORDAINED by the Board of Commissioners of the City of Madeira Beach that;

Section 1. The John's Pass Village Activity Center Plan is hereby approved and adopted as set forth in Exhibit A attached hereto and hereby made a part of this Ordinance,

Section 2. For the purposes of this ordinance, the John's Pass Village Activity Center Plan shall be applicable to and govern that area designated in the legal description attached hereto as Exhibit B and hereby made a part of this ordinance,

Section 3. The John's Pass Village Activity Center Plan as approved and adopted be transmitted to Forward Pinellas and the Countywide Planning Authority for their consideration and approval of the following:

- a) Amendment of the Countywide Plan Map, Exhibit C, from Retail & Services, Resort, Recreation/Open Space, and Residential Medium to Activity Center to add the John's Pass Village Activity Center to the map; and
- b) Amendment of the Countywide Land Use Strategy Map, Exhibit D, to add the John's Pass Village Activity Center as a Community Center Subcategory to the map.

Section 4. The John's Pass Village Activity Center Plan as approved and adopted be transmitted to the Florida Department of Economic Opportunity; and

Section 5. That the John's Pass Village Activity Center Plan shall be filed in the office of the City Clerk in accordance with the provisions of this ordinance.

Section 6. All ordinances or parts of ordinances in conflict herewith are hereby repealed to the extent of such conflict.

Section 7. In the event a court of competent jurisdiction finds any part or provision of the ordinance unconstitutional or unenforceable as a matter of law, the same shall be stricken and the remainder of the ordinance shall continue in full force and effect.

Section 7. This ordinance shall be in full force and effect from and after its adoption and approval in the manner approved by law.

PASSED AND ADOPTED BY THE BOARD OF COMMISSIONERS OF THE CITY OF MADEIRA BEACH, FLORIDA, THIS _____ day of _____, 2023.

John B. Hendricks, Mayor

ATTEST:

Clara VanBlargan, MMC, MSM, City Clerk

APPROVED AS TO FORM:

Thomas J. Trask, City Attorney

PASSED ON FIRST READING:

PUBLISHED:

PASSED ON SECOND READING:

PUBLISHED:

EXHIBIT A

JOHN'S PASS VILLAGE ACTIVITY CENTER PLAN

Madeira Beach

TO MATE IS IS

-



Board of Commissioners

John B. Hendricks, Mayor Doug Andrews, Vice Mayor/Commissioner District 3 Dave Hutson, Commissioner District 4 Ray Kerr, Commissioner District 2 David Tagliarini, Commissioner District 1

Planning Commission

Michael Wyckoff, Chairman Anne-Marie Brooks, Vice-Chair Chuck Dillion, Second Vice-Chair John Connolly Matthew LaRue John Meagher Mike Noble

City Staff

Robin Gomez, City Manager Linda Portal, Community Development Director Jenny Rowan, Senior Planner Andrew Morris, Planner/GIS Technician

Dave Healey, Consultant

TABLE OF CONTENTS

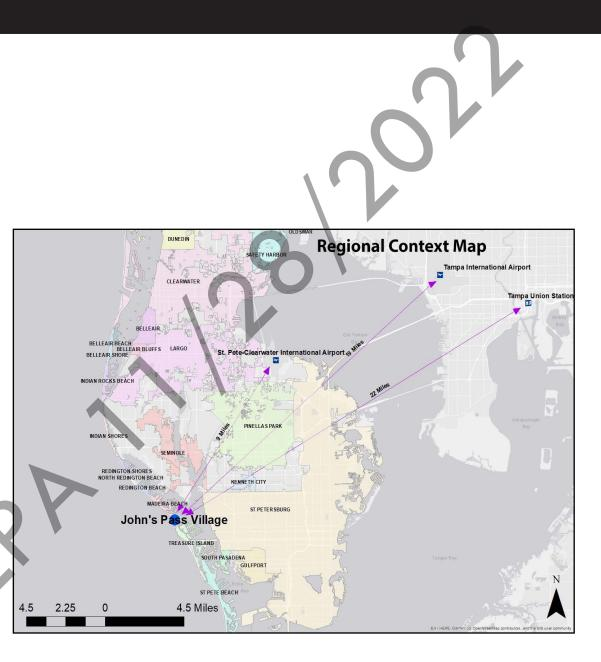
	IAPTER ONE TRODUCTIONPage 4
	IAPTER TWO CKGROUND & CONTEXTPage 8
CH TH	IAPTER THREE IE PLANPage 17
	IAPTER FOUR ANSPORTATIONPage 34
	IAPTER FIVE DASTAL HIGH HAZARD AREA CONSIDERATIONSPage 45
	IAPTER SIX ANNING & URBAN DESIGN PRINCIPLESPage 51
	APTER SEVEN PLEMENTATION STRATEGIESPage 66

INTRODUCTION

Chapter One

PREFACE

The City of Madeira Beach is a barrier island community consisting of a mix of low-density residential development medium-density tourism-oriented to commercial, multifamily residential, and temporary lodging accommodations. At the south end of Madeira Beach lies the center of tourism for the city, John's Pass Village. While this area is recognized as an important tourist destination for the Tampa Bay Metro Area, it has been underutilized and saddled with an inconsistent land use policy for decades. The John's Pass Village Activity Center Plan accounts for the existing development and encourages compatible design for future growth.



An Activity Center designation will maintain the character of the area through tailored land use and zoning policies, with a focus on tourism and multi-modal connectivity, and foster a pedestrian-friendly environment in John's Pass Village.

PURPOSE

The John's Pass Village Activity Center Plan recognizes, protects, and enhances this unique and important area. The purposes of the Activity Center Plan are as follows:

1) Establish the standards and means to preserve and rebuild the existing character, uses, and density/intensity of John's Pass Village in the event of a disaster.

2) Reconcile inconsistencies among existing land use characteristics in the City Comprehensive Plan and The Countywide Rules Standards.

3) Provide for consistency and enhancement in the Activity Center for future improvement, revitalization, and potential redevelopment within the Village.

The proposed Activity Center Plan does not establish a new, significantly different, or undeveloped center, but recognizes and provides for the long-term viability of this established tourist and commercial center.

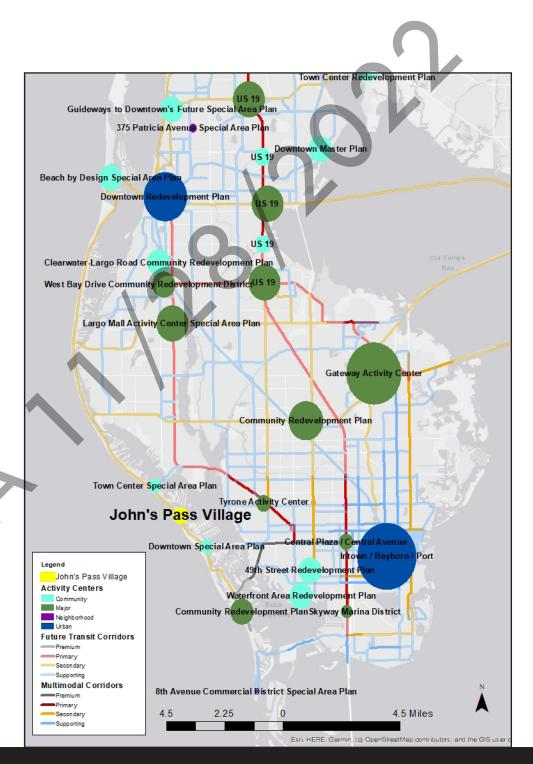
PLAN OVERVIEW

The John's Pass Village Activity Center Plan is a comprehensive attempt to memorialize the character and function of this tourist, commercial, and cultural center, and to provide for future enhancement and revitalization. The Plan documents the purpose, background, existing and proposed land use characteristics, transportation and sustainability considerations, design principles, and implementation strategies. The John's Pass Village Activity Center encompasses approximately 27 acres of land as shown on the accompanying map.



The John's Pass Village Activity Center (JPVAC) is comprised of six distinct Character Districts to better reflect existing and proposed land use and density/intensity. The density/intensity standards as provided for in the Countywide Rules for a Community Center Activity Center are reduced through these Character Districts. The characteristics and standards for each Character District are described further in Chapter Three of this plan.

The Countywide Rules indicate Activity Center land use designations are areas of the county that are the focal point of a community and served by enhanced transit commensurate with the type, scale, and intensity of use. Within the JPVAC, Gulf Boulevard has more dense concentrations of development compared to the lower density residential areas of the city. Gulf Boulevard is designated as a future secondary transit corridor and already has multiple Activity Centers located along the corridor. The area within the proposed John's Pass Village Activity Center is a tourist hub with a clustering of cultural, employment, and business development. John's Pass Village definitely meets the criteria for an Activity Center designation.



PLAN IMPLEMENTATION


The process to adopt and implement the John's Pass Village Activity Center Plan includes the following steps:

- Amend the Future Land Use Element of the City Comprehensive Plan to establish an Activity Center Future Land Use Plan map category.
- Adopt the Activity Center Plan and corresponding amendment of the Future Land Use Map to place the Activity Center category on the map.

• Amend the Countywide Plan Map to establish the Activity Center (Community Center) Plan Category on the Countywide Plan Map and the Land Use Strategy Map.

• Amend the City's Land Development Code to establish Activity Center and Character District zoning standards to administer and implement the Activity Center Plan.





BACKGROUND & CONTEXT Chapter Two

BEGINNING 1910-1950

In 1912, George Roberts established the first homestead in Madeira Beach on 140 acres north of John's Pass. The area, then called Olive Island, was sold in 1914 to Noel Mitchell, who replaced



the homestead with Mitchell's Beach Hotel. That same year, Mitchell also made plans to develop the island for over 1,000 residents and filed a large subdivision of 40-foot-wide lots over the area now known as John's Pass Village. With no road connections to the mainland, those initial development plans were abandoned by the end of World War I and the subdivision was amended over time.

In 1927, the Corey Causeway opened between St. Pete Beach and the mainland (replacing the old wooden McAdoo Bridge toll road) and another bridge was built to span Blind Pass. The original John's Pass Bridge opened in 1927, resulting in the establishment of a commercial fishing industry on both sides of the Pass. By the mid-1930s, automobiles could travel from the Sand Key area north of Indian Rocks all the way to Pass-a-Grille.




Madeira Beach remained an integral part of the growing commercial development along the beaches. John's Pass grew in popularity as a prime fishing destination and small businesses at the pass provided services to recreational fishermen and industrial fleets. The Little House Restaurant opened in 1937 on the north side of the pass. Gulf Boulevard connected various hotel and casino destinations in Redington, Treasure Island, St. Pete Beach, and the Madeira Beach Amusement Park. The Bay Pines Veterans Center was under development in the mid-1930s.

Madeira Beach was divided into

subdivisions in the early 1930s, and by the 1950s the fill islands were approved and developing. Commercial activities mixed with residential, fishing, and tourist uses, continued to develop along Gulf Boulevard, as did the Town Center in the area first developed as the amusement park around 150th Avenue. In 1947, Madeira Beach was incorporated as a city. Over time, John's Pass remains the city's highest concentration of mixed-use development and the city's economic engine.

Between 1934 and 1947, the areas in Madeira Beach now known as John's Pass Village and South Beach were developed to include a bridge tender's home and office, a fishing camp, a gas station, a real estate office, and the only post office between Pass-a-Grille and Indian Rocks Beach. The area was promoted as a destination for holiday fishing with postcards and advertisements featuring men fishing from the John's Pass Bridge. The area continued to develop during the 1950s and 1960s as a fishing and holiday destination with both sides of the pass featuring bait shops, curio shops,



restaurants, vacation rental cottages, and charter boat excursions. In the 1950s, hotels and various tourist attractions were located near John's Pass.

CONSTRUCTION AND Land USE Planning 1960-2008

In 1971, a new twin-span bridge was constructed across John's Pass. This improvement included moving the access closer to the Gulf and away from Village Boulevard. The move allowed Madeira Beach to reclaim Village Boulevard as a local business street, spared from the pressure of traffic and roadway expansion that doomed small town commercial districts all over the country. The reconstructed street, Village Boulevard, was narrowed to local street standards, leaving extra right-of-way for sidewalks and parking. In 1972, merchants along the right-of-way were allowed by city action to expand the balconies and upper walkways fourteen

feet to cover the expanded pedestrian area. Parking was added in lots and on-street public parking spaces. The main street, traditional development pattern of the area was thus preserved. In fact, many of the original buildings, although expanded and altered in use, remain today.

During the 1970s and 1980s, many of the former fishing and holiday cottages in John's Pass Village were converted to commercial use or removed. This transition continued to current times with many cottages being replaced by parking to accommodate the needs of daily tourists. By the mid-1980s



the boardwalk running along the Madeira Beach side of the pass extended from the point of the old bridge to East End Lane. Recreational boating businesses replaced much of the industrial fishing fleet located near the pass.

As stated previously, Madeira Beach was originally developed as an amusement, holiday, recreational and commercial fishing destination. However, as the residential areas developed, the area grew to require regulation for compatibility and service provision. The first zoning map and regulations were adopted in 1964. The John's Pass area was given designations specific to its purpose and historic character. Along the boardwalk and seaward, the area was designated for C-4 Marine Commercial use. The remaining area was designated as C-1 Tourist Commercial, which provided for continuing the intense, but low scale mixed-use character historically built in the pass.

In the early 1980s, the city undertook major amendments to the local land development code, adopting setbacks

and other site regulations more typical of a suburban location. These regulations had the effect of rendering numerous structures non-conforming in the John's Pass area. Since the structures predated the codes, they continued to be used and improved as grandfathered structures and lots. In the 1980s. the boardwalk along the pass was extended along the second-floor height and buildings expanded upward to take advantage of direct access to the boardwalk.

In 1989, the city adopted its first

comprehensive plan, noting in policy that John's Pass Village was an Activity Center, but not including a definition of Activity Center characteristics or a distinct map designation for the use. The area was instead classified with a unique designation of John's Pass Village and administered as Commercial General land use, with a row of lots along Boca Ciega Bay identified as Residential Medium. In 1992, the Rules concerning the administration of the Countywide Future Land Use Plan were amended to require that local governments' future land use plans be consistent with the Countywide Plan categories and Map.

While amendments to the City's plan were made between 1993 and 2006 that addressed certain of the standards applicable to John's Pass Village, the issue of consistency with the Countywide Plan was not fully resolved.

LAND USE AND CURRENT STATUS 2008-2022

In 2008, a consultant facilitated by the Pinellas County Planning Council on behalf of Madeira Beach completed an Evaluation and Appraisal Report. This report was used to amend the City's Future Land Use Plan. The designation of John's Pass Village as an "Activity Center" was removed from the plans policy, leaving the area designated as Commercial General and assigning it a new floor area ratio (FAR) of 1.2.

Thus, while the updated plan recognized the nature of John's Pass as a mixed use, commercial anchor, and in a state of ongoing redevelopment, it did not address its unique characteristics that typify an "Activity Center." Further, the 1.2 FAR that was assigned to the Commercial General plan category was apparently a misapplication of a Countywide standard for temporary lodging use and rendered this aspect of the new plan inconsistent with the Countywide Plan.

Though the City Plan has been updated since the 2008 edition, and the land use plan designated for other areas amended, the designation and FAR for the John's Pass Village area have not changed. Today, this largely commercial area of John's Pass Village is classified as Retail & Services under the Countywide Plan and allows for maximum FAR of 0.55, whereas the corresponding City Plan designation of Commercial General allows for a maximum FAR of 1.2.

While the City both desires and is obligated to adopt a plan that is consistent with the Countywide Plan, it must do so in a manner that reflects both the existing, and desired future, development pattern for John's Pass Village.

To this end, the city began a community planning process and review of the current Countywide Plan categories to determine the best and most responsible designation for this important focal point in the city. The Countywide Plan was updated in 2015 and now provides for an Activity Center plan category that is intended for "areas of the county that are the focal point of the community and served by enhanced transit commensurate with the type, scale, and intensity of use." This category appears well-suited to meet the needs of the John's Pass Village area and at the same time achieve consistency with the Countywide Plan.

The City is now undertaking the community planning process to define the appropriate use of that new

category, as applied to the John's Pass area, and to request an amendment of each the City Plan and Countywide Plan to recognize the area as an Activity Center.

COMMUNITY ENGAGEMENT

The city held two public meetings and one workshop, and conducted surveys to receive public input for potential options to move forward with continued Comprehensive Plan development and revision within the guidelines of the Countywide Plan. The city sought public input to develop a plan to present to Forward Pinellas.

The city created and posted an online survey to obtain community feedback on future development of Gulf Boulevard and John's Pass Village. The survey was comprised of nine questions and 169 residents responded. Most of the respondents were 55 years or older and had lived in the city for more than five years. Most agreed that parking is an issue in the community; however, they were divided on increasing the Suncoast Beach Trolley frequency. Overall, the community responded that the maximum height of buildings in John's Pass Village and the west side of Gulf Boulevard should be four to five stories, while responses were split regarding the east side of Gulf Boulevard, feeling the heights



could be more than five stories.

The community response from the survey continued through the efforts to engage businesses, residents, and owners in John's Pass Village on the potential direction of an updated plan that would better serve their interests and those of the city as a whole. This Activity Center Plan is a comprehensive attempt to reflect the long-term interests of the city to recognize, protect and enhance the character and contributions of John's Pass Village to the city and Pinellas County.

In June 2021, the city held two public meetings and one workshop to identify two proposed



alternatives to present to Forward Pinellas with regard to the Countywide Plan Amendment. The purpose of these meetings was to inform the business owners in John's Pass Village, as well as city residents, of the need to update the land use policies and development regulations to bring the city into conformance with the Pinellas Countywide Plan.

On Wednesday, June 2nd, 2021, the city presented options to the John's Pass Village business leaders. Over 15 business leaders, Board of Commissioners, and interested parties attended the presentation.

The proposal included designating John's Pass Village as a Community Activity Center. This option would raise maximum residential dwelling units from 24 to 90, temporary lodging units from 40 to 100, and maximum Floor Area Ratio from 0.55

to 3.0 in John's Pass Village under the Countywide Plan. The land use strategy would contain Activity Centers at each end of the future secondary corridor, Gulf Boulevard, with development to support all modes of transportation in between. Another suggested option sought to extend the existing activity center in Town Center to include the Gulf Boulevard Corridor down to John's Pass Village. This plan proposed the same changes to maximum densities and floor area ratio and was proposed to enhance community connections.

After hearing concerns from the community about increasing the amount of development along Gulf Boulevard north of John's Pass Village, the study area for the Activity Center was scaled down to just John's Pass Village and areas near John's Pass Village along Gulf Boulevard. The Community Planning staff modified the Activity Center Plan to establish this designation, while at the same time defining Character Districts and distinct density/intensity standards that would allow for more refined development within the City and protect nearby residential areas.





THE PLAN

Chapter Three

OVERVIEW AND CONTENT

This chapter examines the proposed JPVAC area, the existing land use relationships, and a comparison of current City and Countywide Future Land Use designations and standards. Each of these considerations has informed and given direction to the proposed Activity Center Plan, its Character Districts and standards, and their relationship to an amended Countywide Plan that recognizes the John's Pass Village Activity Center.

PROPOSED ACTIVITY CENTER AREA

The proposed Activity Center area is identified on the map above. The area encompassed within the Activity Center is approximately 27 acres. The Activity Center extends from the properties west of Gulf Boulevard to Boca Ciega Bay on the east, and from John's Pass north to 133rd Avenue East.



The designated Activity Center area includes the traditional tourist business uses located along the east side of Gulf Boulevard, Village Boulevard, and the Boardwalk area; the mix of residential and temporary lodging uses on the west side of Gulf Boulevard; the transitional residential and temporary lodging uses on the east and west sides of Gulf Boulevard north of the traditional village business area; and the mix of residential and temporary lodging uses on the east side of Pelican Lane. The Activity Center designation does not include any portion of a parcel that extends west of the Coastal Construction Control Line.

EXISTING USES AND DENSITIES

The existing land uses within the Activity Center include a mix of residential, temporary lodging, and commercial uses, many of which focus on or are related to the tourism industry. Parcel size varies, but the typical lot size is quite small averaging approximately one-quarter acre. Densities and intensities in the area vary considerably and, in some cases,

exceed current standards. The a c c o m p a n y i n g exhibits illustrate the essential features of the existing land use, parcel size, and density/intensity pattern.



The tables below identify the approximate percentage of use by major type for the Activity Center as a whole, as well as within the six Character Districts proposed to recognize these distinct sub-areas within the Activity Center.

TABLE 3.1 EXISTING **USES FOR JOHN'S PASS VILLAGE ACTIVITY CENTER (JPVAC)**

TABLE 3.2 **EXISTING LAND USES PER CHARACTER DISTRICT**

ţ

VILLAUL AUTIVIT			¥	cial	S	sity	nal	lar
Type of Use	Percentage of Type of Use for JPVAC	Type of Use	Boardwal		John's Pass Resort	Low Intensity Mixed-Use	Tradition Village	Transitional
Vacant Residential	5.9%	Vacant Residential	0	0	6%	24%	0	6%
Single Family Residentia	ıl 6.1%	Single Family Residential	0	0	12%	7%	0	8%
Multifamily & Temporar Lodging	50.7%	Multifamily & Temporary Lodging	0	0	78%	69%	2%	82%
Vacant Commercial	6.1%	Vacant Commercial	2%	29%	0	0	12%	0
Tourist & General Commercial	29.5%	Tourist & General Commercial	88%	71%	4%	0	86%	0
Marine Commercial	1.6%	Marine Commercial	10%	0	0	0	0	4%
	100%		100%	100%	100%	100%	100%	100%

TABLE 3.3 EXISTING FAR AND DENSITY RANGE

The current intensity of development, as measured by Floor Area Ratio (FAR), frequently exceeds the current FAR standard of 0.55 in the areas designated Retail & Services on the Countywide Plan. These examples of higher density/intensity are consistent with the characteristics and standards of the proposed individual Character Districts of the Activity Center Plan. They are also consistent with or well below the maximum permitted standards of the Countywide Plan for a Community Center Activity Center.

Character District	Residential Density Range (UPA)	Temporary Lodging Density Range (UPA)	FAR Range
Boardwalk	0	0	0.4 - 1.3
Commercial Core	14.5	12.4	0.2 - 1.1
John's Pass Resort	4.8 - 70	36.4	0.1 - 1.6
Low Int. Mixed Use	9.4 - 37.7	17.5 - 34.0	0.2 - 0.7
Traditional Village	10.9	0	0.03 - 1.7
Transitional	8.3 - 45.5	42 - 58.9	0.2 - 1.3
Vacant 001 - 0.20 0.20 - 0.40 0.40 - 0.60 0.60 - 0.80 0.80 - 1.0 1.0 - 1.2 1.2 - 1.4 1.4 - 1.6 1.8 - 2.0 John's Pass Village Activity Centerre Madeira Beach Roads 0.075 0.0375 0		ALLA BARNESS CONTRACTOR OF CON	ANTH ALC

TABLE 3.4AVERAGE LOT SIZES IN EACH CHARACTER DISTRICT

Character District	Average Lot Size (Square Feet)	Average Lot Size (Acres)
Boardwalk	6,419.2	0.15
Commercial Core	7,964.9	0.18
John's Pass Resort	17,542.2	0.40
Low Int. Mixed Use	7,478.4	0.17
Traditional Village	8,822.0	0.20
Transitional	12,401.8	0.28
John's Pass Activity Center	11,720.5	0.27



The average lot size of approximately one-quarter acre, which varies somewhat by Character District, is relatively small and reflects the original platting of this area. Lot size is relevant to both the types of use that can be accommodated and the resultant density/intensity that can be achieved.

EXISTING PLAN DESIGNATIONS AND STANDARDS

The following exhibits show the existing City and Countywide Future Land Use Plan categories in the John's Pass Village Activity Center area, the land area and percentage of total area attributable to each, and their respective density/intensity standards.

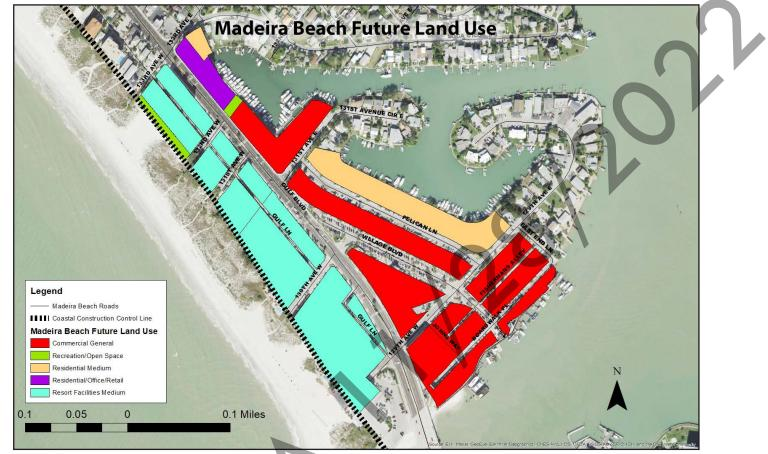


TABLE 3.5 EXISTING MADEIRA BEACH FUTURE LAND USE CATEGORY DENSITY AND INTENSITY MAXIMUMS

Future Land Use Category	Residential UPA	Temporary Lodging UPA	Floor Area Ratio	Acres	Future Land Use Category Percentage of Total Acres
Commercial General	15	60	1.2	11.28	41.7%
Recreation/Open Space	0	0	0.25	0.46	1.7%
Residential Medium	15	0	0.65, 0.8	3.36	12.4%
Residential/Office/Retail	18	45	1.0	0.88	3.2%
Resort Facilities Medium	18	45, 60, 75*	1.0, 1.5, 2.0*	11.06	40.9%
* Demande en land eine				27.04	100%

* Depends on land size



TABLE 3.6 EXISTING COUNTYWIDE FUTURE LAND USE CATEGORY DENSITY AND INTENSITY MAXIMUMS

Future Land Use Category	Residential UPA	Temporary Lodging UPA	Floor Area Ratio	Acres	Future Land Use Category Percentage of Total Acres
Recreation/Open Space	0	0	0.25	0.46	1.7%
Residential Medium	15	0	0.5	3.36	12.4%
Resort	30	50	1.2	11.06	40.9%
Retail & Services	24	40	0.55	12.16	45%
				27.04	100%

Most of the area east of Gulf Boulevard is currently designated Commercial General, with a small portion at the northeast corner of the proposed Activity Center designated Residential/Office/Retail on the City Future Land Use Map. The Countywide Plan Map designates this area as Retail & Services. These areas east of Gulf Boulevard are approximately 12 acres of the 27 acres, or 45 percent of the Activity Center. These categories represent the traditional center and focal point of John's Pass Village.

The area west of Gulf Boulevard has a City Future Land Use Map designation of Resort Facilities Medium. The Countywide Plan Map category for this area is Resort. This area is some 11 acres or 41 percent of the Activity Center. These "Resort" classifications consist of a mix of residential and temporary lodging uses that form the western edge and are an integral part of John's Pass Village.

The final two existing plan categories are located in the Transitional district, which includes a small 0.46-acre area of Recreation/Open Space that is part of private development along Gulf Boulevard on the inland side of the Coastal Construction Control Line. The Recreation/ Open Space designation on the east side of Gulf Boulevard is due to a utility easement that traverses the property. Properties designated as Residential Medium on the Future Land Use maps of both the City and Countywide Plans are located along the east side of Pelican Lane, characterized by a mix of residential and temporary lodging uses.

The existing City and Countywide Plan categories and their respective density/intensity standards illustrate three fundamental issues that are problematic to the long-term viability and enhancement of John's Pass Village. These three issues are:

1. The density/intensity standards in the respective City and Countywide Plans are not consistent – particularly between the City's Commercial General category and the Countywide Plan's Retail & Services category.

2. The existing plan categories do not sufficiently reflect the distinct characteristics of the uses within, and their relationship to, the overall area.

3. The density/intensity standards do not accurately reflect or provide support for either the existing density/intensity of, or the future potential to, revitalize and enhance John's Pass Village.

The composition and key features of the proposed Activity Center Plan described in the following section are designed to address these fundamental issues.

PROPOSED ACTIVITY CENTER Plan

Plan Categories and Standards

The proposed plan designates the area shown on the accompanying map as an Activity Center on both the Madeira Beach Comprehensive Plan Map and the Countywide Plan Map.

The City's Activity Center designation will further differentiate the six

Character Districts within the Activity Center, with each district recognized as part of the approved plan for both the City and Countywide Plans.

Each of the Character Districts is intended to recognize the distinct location, use, and density/intensity features of these components of John's Pass Village and provide for their future continuation and enhancement.



Character Districts

The following provides a description of the purpose, characteristics, and guidelines for development and revitalization of each of these districts within the Activity Center. The density and intensity standards for each Character District in the Activity Center are to be employed as dual standards; wherever applicable, both the unit count and the floor area maximums must be complied with.

Traditional Village

The character of this district is defined by the massing, rhythm, minimal setbacks, orientation of buildings to the street, and active ground-level retail. An elongated arcade envelops part of the wide sidewalk to create a separate public space sheltered from the sun and an opportunity for sidewalk business activity. Village Boulevard is a tree-lined street consisting of mostly palm trees and low shrubbery in designated landscape areas.

Surface parking will only be allowed in the rear of buildings. All uses are required to meet parking standards at onehalf the required parking standards otherwise required in the City, and shared or contracted parking is encouraged.



Stand-alone structured parking will not be allowed in this district. Land Development Regulations will provide specifics regarding buildto lines, parking requirements, outdoor uses, unified signage, architectural articulation, and design guidelines.

Allowed Uses: Residential, Temporary Lodging, and Commercial.

Density: Residential 15 UPA, Temporary Lodging 45 UPA.

Intensity: FAR 2.5, and FAR 3.0 with a Development Agreement.

Commercial Core

The character of this district is defined by the orientation of buildings to the street, wide sidewalks, ground-level and upper-level commercial, business access, build-to lines, and upper-level tourist facilities. Sites will be planned and buildings designed to respect adjacent residential use, with design and massing techniques to minimize any incompatibility. Parking will be designed in small integrated lots or in structured parking facilities with ground-level commercial to camouflage the parking structure. Land Development Regulations will provide specifics regarding the build-to lines, architectural articulation, height, parking requirements, outdoor uses, unified signage, and design guidelines.

AllowedUses:Residential,TemporaryLodging,andCommercial.

Density: Residential 15 UPA, Temporary Lodging 75 UPA, and Temporary Lodging 100 UPA with Development Agreement.

Intensity: FAR 2.5, and FAR 3.0 with Development Agreement.





Boardwalk District

This district's character is defined by the rustic, unfinished "fishing village" style of commercial buildings accessible from the second floor along the boardwalk. The boardwalk wraps around the district overlooking John's Pass. The ground floor level, under the boardwalk, is mostly open air and commonly used for tourist services and commercial fishingrelated businesses. There are no setbacks from the boardwalk and minimal setbacks between buildings, and along the sidewalk adjacent to Boardwalk Place. The docks adjacent to the boardwalk are used primarily for boat charters



and seating for restaurants. All buildings are within the Flood Insurance Rate Map (FIRM) designation of Coastal A. The mix of commercial fishing, recreational fishing, and tourism-related retail and services are allowed and compatible in this district. Land Development Regulations will provide specifics regarding the architectural articulation, height, parking requirements, outdoor uses, unified signage, buffering, and design guidelines.

Allowed Uses: Commercial, Commercial Recreation, and Services.

Density: Residential and Temporary Lodging 0 UPA.

Intensity: FAR 1.5, and FAR 2.0 with Development Agreement.

Low Intensity Mixed Use

The character of this district is defined by the mix of residential and temporary lodging uses of various tenure and type. The district sits directly behind the commercial activity in the Traditional Village District. Historically, this district was the site of tourist cottages, rooming houses, and retirement homes. Development needs to be sensitive in nature and limited in scale given the presence of single-family residential units and temporary lodging immediately adjacent to and located between the service side of the Traditional Village District and Boca Ciega Bay. Small lots and pedestrian activity will be supported in the Land Development Regulations with the inclusion of build-to lines, curb cut limitations, height,



shared refuse collection sites in Traditional Village District, and sidewalk requirements.

Allowed Uses: Residential, Temporary Lodging, and Commercial only up to 20 percent of the building floor area.

Density: Residential 18 UPA, Temporary 45 UPA and 60 UPA with Development Agreement.

Intensity: FAR 1.5, and 2.0 with Development Agreement.

John's Pass Resort

The character of this district is defined by a mix of residential development, tourist accommodations, and limited business activities. The John's Pass Resort District is situated on the east side of the beach along Gulf Boulevard. Building scale varies and includes large scale, multi-story residential, and temporary lodging uses with large ground-level parking lots, and multi- and single-family homes. The Land Development Regulations will include setbacks, landscaping, and height.

Allowed Uses: Residential, Temporary Lodging, and Commercial only up to 20 percent of the building floor area.

Density: Residential 24 UPA, Temporary Lodging 75 UPA, and Temporary Lodging 100 UPA with a Development Agreement.

Intensity: FAR 2.0, and FAR 2.5 with Development Agreement.



Transitional

This district serves as a buffer from higher intensity/density to lower intensity/density. The district has the potential for redevelopment to mixed-use buildings with residential uses above the base flood elevation plus freeboard, while single-use buildings remain a development option. Traditional setback lines are to be replaced by build-to lines to make better use of the shallow lot depth, and encourage access and parking designs that provide maneuvering and queuing away from the traffic on Gulf Boulevard. Mixed uses are encouraged in this district. The Land Development Regulations

will include setbacks, landscaping, and height.

Uses:

Allowed

Residential, Temporary Lodging, and Commercial only up to 20 percent of building floor area on the west side of Gulf Boulevard.

Density: Residential 24 UPA, Temporary Lodging 50 UPA, and Temporary Lodging 75 UPA with Development Agreement.

Intensity: FAR 1.5, and FAR 2.0 with Development Agreement.



RELATIONSHIP TO COUNTYWIDE PLAN

The adoption of an amendment to the City's Future Land Use Plan, establishing the Activity Center for John's Pass Village, requires approval of a corresponding amendment to the Countywide Plan. The amendment of the Countywide Plan will create the Activity Center designation on the Countywide Plan Map.

The Countywide Plan provides for a hierarchy or subcategories of Activity Center, based on their location, size and function. In the case of John's Pass Village, the appropriate sub-classification under the Countywide Rules is a "Community Center." The City Activity Plan standards must be consistent with the overall standards of the Countywide Plan for a Community Center level Activity Center designation.

It is the intent of the Activity Center Plan and the maximum density and intensity standards of each Character District that the maximum density and intensity standard shall not be exceeded absent an amendment to the Activity Center Plan to provide for any such change. The Activity Center Plan further stipulates that any such amendment to the maximum density and intensity standards for each Character District shall also require a corresponding amendment of the Countywide Plan approving any such amendment.

> As illustrated in the tables on the next page, the overall average density/intensity that could be achieved under the City's Activity Center Plan, based on the proportionate acreage in each Character District and their respective standards, is substantially less than the maximum permitted under the Countywide Plan.

TABLE 3.7 John's Pass Activity center character district maximum density and Intensity standards								
	character District	Resident	tal Temporation	UPA FAR	Actes D	strict rateof		
	Boardwalk	0	0	1.5/2.0*	1.33	4.9%		
	Commercial Core	15	75/100*	2.5/3.0*	3.84	14.2%		
	John's Pass Resort	24	75/100*	2.0/2.5*	7.25	26.8%		
	Low Int. Mixed Us	e 18	45/60*	1.5/2.0*	3.09	11.4%		
	Traditional Village	15	45	2.5/3.0*	4.25	15.7%		
	Transitional	24	50/75*	1.5/2.0*	7.29	26.9%		
					27.04	100%		
*Bonus Standards are available only through a Development Agreement TABLE 3.8 JOHN'S PASS VILLAGE ACTIVITY CENTER AVERAGE DENSITIES AND INTENSITIES STANDARDS AS COMPARED TO COUNTYWIDE MAXIMUM STANDARDS								
	Comprehensive	Countywide Plan Existing Average Standards	Activity (Commu	vide Plan Center inity Center) m Standard	Highest Standards in JPVAC	Average Standards in JPVAC	Average Bonus* Standards in JPVAC	
Residential UPA	16.07	24.92	(90	24	19.44	19.44	
Temporary Lodging	JPA 51.02	38.43	1	50	100	56.44	75.14	
FAR	1.24	0.80		3.0	3.0	1.93	2.43	

*Bonus Standards are available only through a Development Agreement



TRANSPORTATION

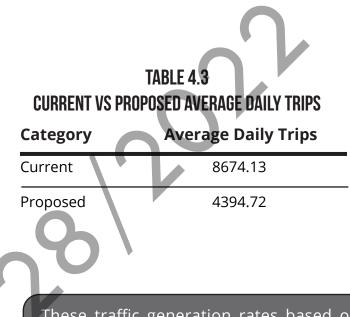
Chapter Four

TRAFFIC GENERATION RATES AND IMPACTS

In Section 6.2.5 of the Countywide Plan, proposed Activity Centers that are ten acres or larger require a transportation impact analysis to compare traffic generation rates of the existing future land use categories with those of the proposed Activity Center. The Countywide Plan includes traffic generation characteristics for each Future Land Use category based on average daily trips (ADT) per acre. The traffic generation rate for an existing future land use category is calculated by multiplying average daily trips per acre by the total number of acres.

Most of John's Pass Village Activity Center currently has a future land use designation of Retail & Services. This category is focused on suburban style retail commercial and employment centers along major transportation facilities that generate a large number of vehicle trips. The traffic generation rate for Retail & Services is 433 average daily trips (ADT) per acre (see Table 4.1).

TABLE 4.1 Existing future land use traffic generation rate یخ									
EXISTING FUTURE L	Acres	Traffic ration	Average Trips						
Recreation/Open Space	0.46	3	1.39						
Residential Medium	3.36	96	322.9						
Resort	11.06	279	3086.45						
Retail & Services	12.16	433	5263.39						
	27.04		8674.13						



These traffic generation rates based on the Countywide Plan Standards, illustrate that the average daily trips projected to occur as a result of the reclassification of the Countywide Plan to Activity Center will not increase, and in fact may be reduced.



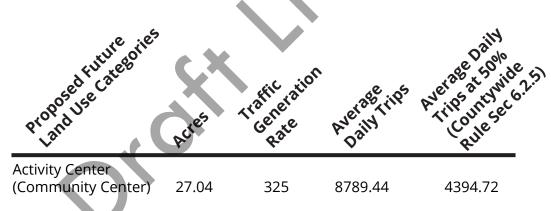


TABLE 4.4 GULF BOULEVARD 2018 ANNUAL AVERAGE DAILY TRAFFIC (AADT) AND LEVEL OF SERVICE (LOS) Volume V: Cap Ratio Facility LOS Facility Length (mi) Signals per **2018 AADT Physical** mile Capacity Gulf Blvd/State Road 699 Treasure Island Cswy to 1.758 23950 1065 1960 D 2.95 0.543 Madeira Beach **TABLE 4.5** GULF BOULEVARD 2020 ANNUAL AVERAGE DAILY TRAFFIC (AADT) AND LEVEL OF SERVICE (LOS) 2020 AADT Signals per Volume V: Cap Ratio Facility LOS Facility Length (mi) Physical mile Capacity Gulf Blvd/State Road 699 2.95 Treasure Island Cswy to 1.758 21500 940 1960 0.48 D Madeira Beach These annual average daily traffic counts and level of service ratings indicate that Gulf Boulevard operates at an acceptable level of service and adequate carrying capacity in relationship haš traffic current and projected generation to attributable to the John's Pass Village Activity Center.

The future land use category for the proposed John's Pass Village Activity Center is a Community Center Activity Center. This category has a traffic generation rate of 325 average daily trips (ADT) per acre. The Activity Center future land use category is focused on pedestrian, cyclist, and transit user-friendly areas compared to the Retail & Services future land use category, which is more automobile oriented. The Countywide Rules note that the total traffic generation rate for Activity Centers is multiplied by 50 percent. Based on this formula, the total traffic generation rate for the proposed John's Pass Village Activity Center is 4394.72 average daily trips (ADT) (see Table 4.2). Since the proposed John's Pass Village Activity Center average daily trips (ADT) are less than the current future land use categories' average daily trips (ADT), no additional

transportation assessment is required pursuant to the Countywide Rules submittal requirements.

EXISTING PUBLIC Transit in John's Pass Village

The Suncoast Beach Trolley and PSTA bus routes serve Madeira Beach. The Suncoast Beach Trolley connects John's Pass Village with the other barrier island communities in Pinellas County and connects to the Park Street Terminal in downtown Clearwater. This route joins John's Pass Village with three



Community Center Activity Centers (Madeira Beach Town Center, Treasure Island Downtown Special Area Plan, and Clearwater Beach by Design), a Major Center Activity Center (St. Pete Beach Community Redevelopment Plan), and an Urban Center Activity Center (Clearwater Downtown Redevelopment Plan). Park Street Terminal in downtown Clearwater functions as a transit hub that connects the Suncoast Beach Trolley with various Core, Frequent Local, Supporting Local, and Trolley PSTA routes. In St. Pete Beach, the Suncoast Beach Trolley will connect with PSTA's SunRunner Bus Rapid Transit in September 2022, which will provide high frequency bus service between St. Pete Beach and downtown St. Petersburg. The Suncoast Beach Trolley is PSTA's sixth busiest route with 585,183 total trips in 2019 (PSTA, 2020). The Suncoast Beach Trolley currently operates with 30-minute headways seven days a week, making it one of PSTA's more frequent routes (PSTA, 2020).

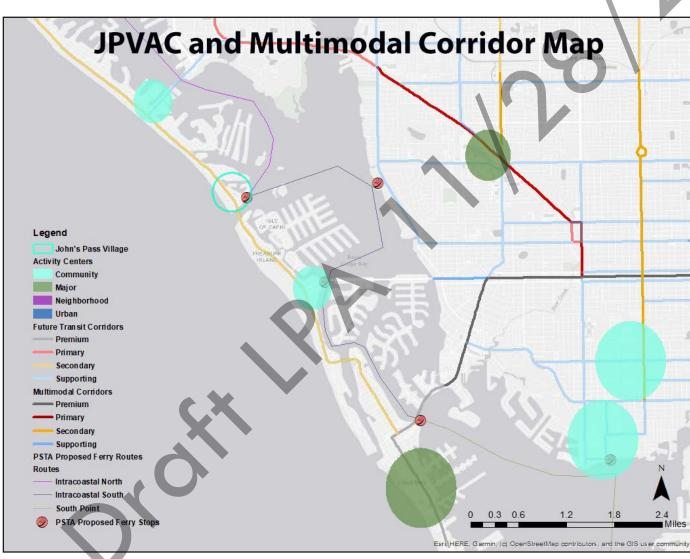
Route 68 is a Supporting Local route that serves as a connection among the transit hub at Tyrone Square Mall, Madeira Beach Town Center, and John's Pass Village. The transit hub at Tyrone Square Mall is served by twelve bus routes, which connect it to the rest of Pinellas County. Route 68 serves two Activity Centers: a Major Center (Tyrone Activity Center) and a Community Center (Madeira Beach Town Center). PSTA's Route 68 ridership is 64,580

trips a year and has 60-minute headways (PSTA, 2020).

Within the proposed John's Pass Village Activity Center, there are five existing bus stops. One stop is exclusively served by Route 68, one stop is exclusively served by the Suncoast Beach Trolley, and three stops are served by both routes. These three collaborative bus stops have nearby crosswalks to allow riders to safely cross the street to the stop. While all three bus stops have benches, only two have bus shelters.

EXISTING ACTIVITY CENTERS, EXISTING Multi-Modal Corridors, and Future Transit Corridors Near John's Pass Village

PSTA's Transit Development Plan proposes to expand the frequency for both routes that serve Madeira Beach (Suncoast Beach Trolley and Route 68) and proposes increasing the Suncoast Beach Trolley to 15-minute headways (PSTA, 2020). Increasing the frequency of service would help make public transit to and from John's Pass Village more attractive, since riders would have minimal wait times for the next trolley. Tourists staying in nearby beach communities along Gulf Boulevard may be more apt to ride the Suncoast Beach Trolley to John's Pass Village, which would reduce the pressure on existing roads and parking facilities. PSTA would like to increase the frequency of Route 68 to 30-minute headways for weekdays and 60-minute headways for weekends to increase ridership (PSTA, 2020). Doubling the frequency of service for Route 68 could potentially raise weekday ridership by 85.8% in PSTA's Optimal Plan Scenario (PSTA, 2020). Increasing the service frequency for Route 68 would provide transit-dependent riders and choice riders better access from Pinellas County's

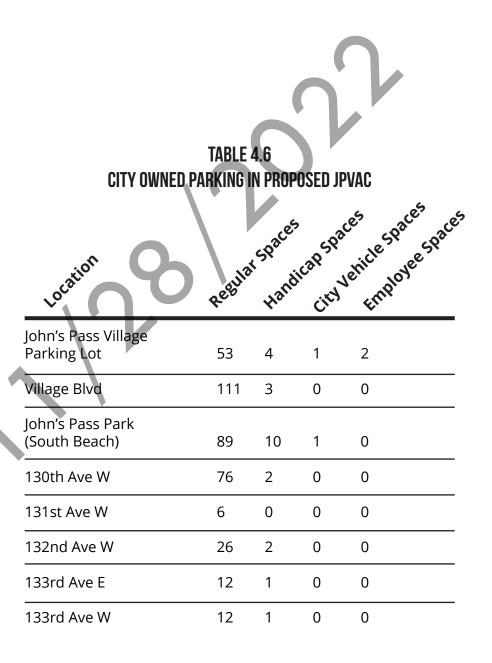


inland communities to John's Pass Village for recreation and employment.

In the Forward Pinellas Countywide Plan Land Use Strategy Map, the section of Gulf Boulevard the proposed within John's Pass Village Activity Center is designated as a Secondary Future Transit Corridor. This category is for a corridor that could support investment in frequent transit services for local or regional connectivity. A major goal for the Land Use Strategy Map is to focus Activity Centers along roadway

corridors that are planned to receive future transit investment. Gulf Boulevard already has multiple activity centers, including Madeira Beach Town Center.

The Forward Pinellas Waterborne Transportation Committee is having PSTA study expanding ferry service in the Tampa Bay Metro Area. Forward Pinellas is developing a revised waterborne transportation section in their Advantage Pinellas: Long Range Transportation Plan. In their System Plan Vision, there are two routes proposed to connect to John's Pass Village. The North Intra-coastal Route would travel from North Beach Clearwater Marina with stops at Sand Key, Belleair Bluffs, Indian Rocks Beach, and John's Pass Village. The South Intra-coastal Route would travel from John's Pass Village and connect to Jungle Prada, Treasure Island, and St. Pete Beach. John's Pass Village is the fifth highest scoring waterborne stop in the Proposed Countywide Waterborne Policy Framework. Any proposed route in the System Vision Plan would require a local funding match for capital and operating expenses.



RELATED TRAFFIC AND PARKING Considerations

Gulf Boulevard, also known as State Road 699, is the only arterial road that crosses through the proposed John's Pass Village Activity Center. It is a signalized arterial road with four lanes (two lanes in each direction) and a divided median. The right-of-way width of Gulf Boulevard varies between 80 and 100 feet within the proposed Activity



Center. The speed limit through the proposed Activity Center is thirty-five miles per hour, and traffic lights are currently located in the proposed Activity Center. In 2019 and 2021, Forward Pinellas released Annual Level of Service Reports related to state and county roads within Pinellas County. Gulf Boulevard has a Level of Service of D, which is acceptable for an arterial road in an urbanized area. Gulf Boulevard is not projected to have capacity issues in the near future.

Within the proposed John's Pass Village Activity Center are city-owned public parking spaces located on the street, at the beach access points, and at surface parking lots. There are 385 regular spaces, twenty-three handicap spaces, two city vehicle spaces, and two employee spaces. In the Madeira Beach Code of Ordinances Sec. 110-954.
Special parking areas, John's Pass Village has a special parking area designation that reduces the required parking to be 50% of the otherwise required minimum number of parking spaces. This reduction of required parking is because John's Pass Village is a compact, interrelated mix of commercial uses that leads to some internal capture of vehicle trips.

PEDESTRIAN AND BICYCLE CONNECTIVITY AND CIRCULATION

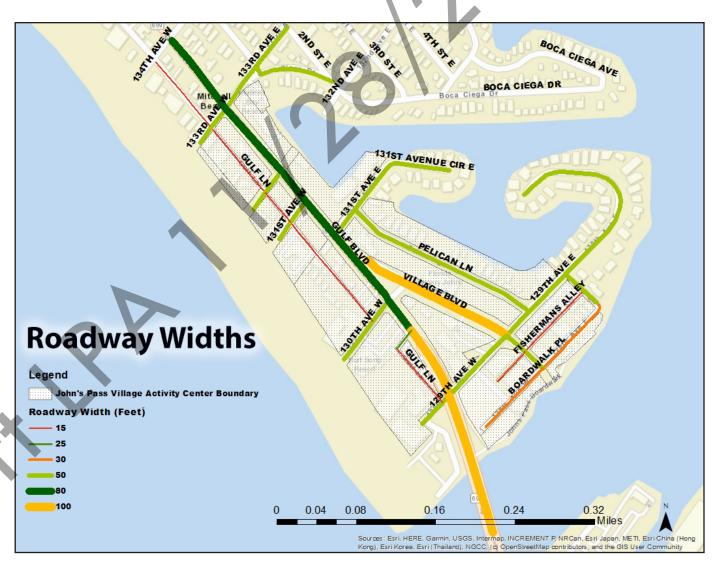
The section of Gulf Boulevard located in the proposed John's Pass Village Activity Center has bike lanes and sidewalks on both sides of the corridor. Four Rectangular Rapid Flashing Beacon-equipped crosswalks connect the condominiums



and tourist-oriented development on the beach side of Gulf Boulevard to John's Pass. There is an additional pedestrian connection under John's Pass Bridge that allows pedestrians travel to between South Beach Park and John's Pass Village without having to cross Gulf Boulevard. Within the Proposed Activity Center, Beach Access Points are located at 133rd Ave W, 132nd Ave W, 131st Ave W, 130th Ave W, and South Beach Park.

The boardwalk is a unique pedestrian amenity in John's Pass Village. The boardwalk runs along the waterfront of John's Pass Village and is exclusively for pedestrians. Different types of businesses are located along the boardwalk, which focus on catering to tourists visiting John's Pass Village and marinerelated uses. Many businesses have their entrances located directly on the boardwalk.

Some challenges exist expanded related to pedestrian and bicycle connectivity within proposed John's the Village Activity Pass Center. Outside of Gulf Boulevard and Village Boulevard, many streets within the proposed Activity Center lack sidewalks or only have a sidewalk on one side of the street. The right-ofway of many local streets within the proposed Activity Center is very constrained, making sidewalk installations on both sides of the street impractical. Gulf Lane Fisherman's Alley and





have the most restricted rights-of-way at only fifteen feet wide. Boardwalk Place has a right of way that is thirty feet wide with a sidewalk on one side of the street. The narrow right-of-way also restricts the potential to install bike lanes within these minor internal streets.

CONCLUSION

John's Pass Village is well-connected and served by Pinellas County's multi-modal transportation system. The proposed John's Pass Village Activity Center sits along Gulf Boulevard, which connects it to other Activity Centers within Pinellas County. John's Pass Village is currently served by two PSTA routes (Suncoast Beach Trolley and Route 68); both routes are proposed to receive more frequent service in PSTA's Transit Development Plan. Improving pedestrian and bicycle access within John's Pass Village will be an important priority where right-of-way allows. The proposed Activity Center Plan for John's Pass Village will complement and further the Countywide Land Use Strategy Map for Future Transit Corridors, PSTA's Transit Development Plan, and current efforts at enhancing waterborne ferry service.







COASTAL HIGH Hazard Area Considerations

Chapter Five

BACKGROUND AND CONTEXT

The entire City of Madeira Beach is within the Coastal High Hazard Area (CHHA). All the barrier island communities in Pinellas County – many of which have prepared and approved similar special area plans (Treasure Island, St. Pete Beach, Madeira Beach, and Clearwater) - are also located in the CHHA and Special Flood Hazard Area (SFHA). It is therefore important to identify the special challenges, considerations and opportunities inherent in preparing and implementing this special area plan for John's Pass Village in the context of its location within the CHHA. The definition and requirements of the Coastal High Hazard Area are found in Section 163.3178 F.S. and the Countywide Rules, Article 4 - Plan Criteria and Standards, and Article 8 – Terms and Definitions. The CHHA is defined as follows:

"The area below the elevation of the Category 1 storm surge line as established by a Sea, Lake, and Overland Surges from Hurricanes (SLOSH) computerized storm surge model."

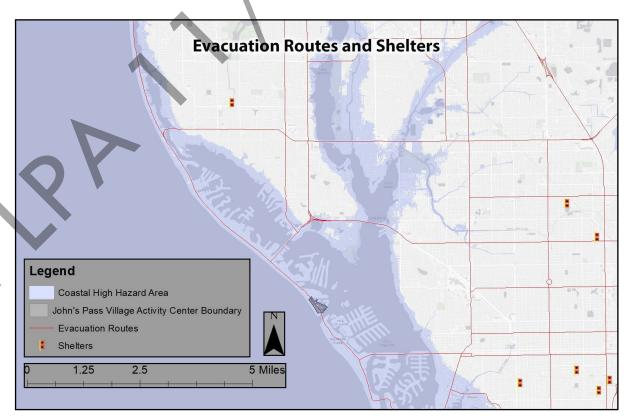
The City's Comprehensive Plan has been prepared and found consistent with the applicable provisions of Section 163.3178; and the proposed amendment to the Comprehensive Plan and the Countywide Future Land Use Map embodied in this Activity Center Plan has been prepared consistent with the provisions of Section 163.3178(8)(a) and the Countywide Rules, Article 4, Section 4.2.7. The City of Madeira Beach participates in the Community Rating System (CRS) and continuously adopts higher regulatory standards for building in the floodplain.

The policies, procedures and standards set forth in the Activity Center Plan for John's Pass Village, and the corresponding

development regulations to be adopted to assist in the administration and implementation of the Plan, include the following important objectives:

• To promote the sustainability, both economically and environmentally, of existing and planned development.

• To allow for needed infrastructure improvements that serve the existing and future built environment and enhance its function and resiliency.

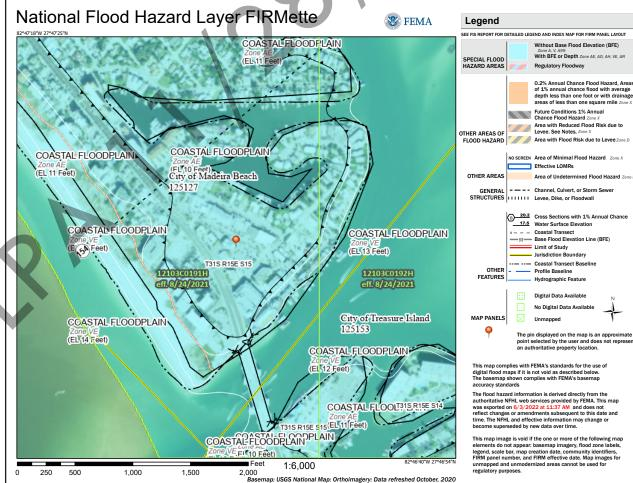


APPLICABLE FLOODPLAIN MANAGEMENT PROVISIONS

The Coastal A Zone (CAZ) is defined by the Limit of Moderate Wave Action (LiMWA) line. Locations within the CAZ can expect to get wave heights from 1.5 to 3 feet during a base flood event. Therefore, the CAZ has higher standards for construction than a regular AE zone. In Madeira Beach Coastal A Zones are regulated like V Zones. A portion of the John's Pass Village Activity Center is located within the CAZ; these areas include most areas west of Gulf Boulevard, the Boardwalk Character District, and small portions of the Commercial Core Character District. Development is allowed to floodproof commercial areas on the ground floor in the CAZ with a letter from an engineer showing and

stating that the flood velocity does not exceed five feet per second and showing that conformance with certain human intervention limits can be achieved.

Locations within the floodplain only allow commercial areas to be floodproofed and no living space is allowed below base floodelevationplusfreeboard. Madeira Beach's freeboard is four feet to account for future sea level rise and takes into consideration the vulnerability assessment provided by Pinellas County.



COUNTYWIDE PLAN AND RULE Considerations

Countywide Plan Goals Pertinent to the Coastal High Hazard Area

The Countywide Plan Strategies set forth goals and strategies that serve as the basis for the Countywide Plan, including the Plan Map and Implementing Rules. The goals and strategies are organized under three main components – Land Use, Transportation, and Intergovernmental Coordination.

The goals and strategies particularly relevant to the Activity Center Plan and its location in the Coastal High Hazard Area are the following:

• Land Use Goal 3.0: *Land Use Strategy Map* - by directing future development consistent with the Land Use Strategy Map and the Locational Criteria for Activity Center Subcategories as proposed in this plan amendment.

• Land Use Goal 6.0: *Transit-Oriented Plan Categories* by utilizing the Activity Center category to recognize those areas of the county within each local government jurisdiction that have been identified and planned for in a special and detailed manner, based on their unique location, intended use, appropriate density/intensity, and pertinent planning considerations. • Land Use Goal 10.0: *Tourism* - by recognizing that tourism is, and will remain, a significant part of the city and county economy and providing for its retention and revitalization, including provision for higher temporary lodging use densities in appropriate locations.

• Land Use Goal 13.0: *Coastal High Hazard Area* - by addressing the specific criteria for evaluating density/ intensity increases in the Coastal High Hazard Area as set forth in Article 4, Section 4.27 of the Countywide Rules as set forth below, including ensuring that any proposed density increases for temporary lodging use are consistent with disaster plans pursuant to Pinellas County requirements.

• Land Use Goal 16.0: *Planning and Urban Design Principles* - by addressing the specific design strategies enumerated under this goal as set forth in Chapter Six of this Activity Center Plan.

Countywide Rule Criteria for Consideration of Countywide Plan Map Amendments in the Coastal High Hazard Area (CHHA)

Article 4, Section 4.2.7 of the Countywide Rules identifies the factors that may be considered in evaluating any amendment that has the potential to increase density/ intensity in the CHHA. Specifically, the Planning Council and Countywide Planning Authority may approve such an amendment at their discretion, based on balancing the following criteria determined to be applicable and significant:

• Access to Emergency Shelter Space and Evacuation Routes

- The two closest causeways that connect Madeira Beach to the mainland are the Tom Stuart Causeway and Treasure Island Causeway. There are four shelters under eight miles from the John's Pass Village Activity Center and seven shelters under nine miles from the Activity Center. The Activity Center mainly increases the density of commercial uses (retail, services, and tourist accommodations). All temporary lodging facilities will be required to comply with the County's Emergency Management provisions of Chapter 34, Article III

• *Utilization of Existing and Planned Infrastructure*- given that the proposed Activity Center designation for John's Pass Village largely reflects what has been in place for many years, it will be served by the existing infrastructure system and the planned improvements to be addressed on an on-going basis through the City's Capital Improvement Program.

• *Utilization of Existing Disturbed Area* - the proposed amendment applies to existing "disturbed," built areas and no natural areas that buffer existing development

from coastal storms will be altered.

• *Maintenance of Scenic Qualities and Improvement of Public Access to Water* - existing scenic qualities will be maintained and enhanced wherever there is an opportunity to do so. The overall plan for the Activity Center will enhance public access and visibility to and through the Village, as well as encouraging new opportunities to view and access the surrounding waterfront through revitalization and redevelopment activities.

• *Water Dependent Use* - a significant and unique feature of the John's Pass Village Activity Center is the variety of water-dependent uses located along John's Pass. The Activity Center Plan recognizes and provides for the continuation of these uses.

• *Part of Community Redevelopment Plan* - the Activity Center Plan is an important part of the City of Madeira Beach Comprehensive Plan, is consistent with the provisions for a "community redevelopment plan" and "redevelopment area" as defined by Section 163.340 F.S., and is specifically prepared to be consistent with the Countywide Plan and Rules.

• Overall Reduction of Density or Intensity - the proposed amendment to Activity Center on each the City and Countywide plans may, in certain cases, increase density

and/or intensity on a given parcel within the Activity Center. In this instance, there will not be, and in fact cannot be, any corresponding reduction to the overall density/intensity in the surrounding CHHAsince the Activity Center, the City as a whole and the surrounding barrier island area are in the CHHA. The potential increase in density for residential and temporary lodging use as compared to the existing City Plan standards is minor. Conversely, and significantly, there will be an overall reduction in permitted density for residential use compared to existing Countywide Plan standards. The proposed increase in floor area intensity standards in each the City and Countywide Plan will better reflect existing floor area ratios, the desire to promote mixed use, and in furtherance of the objective to foster the concentration of activity within the limited area of the Activity Center that will support public transit and pedestrian utilization.

The proposed density/intensity standards for the Activity Center better reflect the existing and desired future development characteristics and distinguish the type of use and density/intensity among the six Character Districts.

• *Clustering of Uses* - since the entire city, including the area encompassing the Activity Center, is within

the CHHA, there is no opportunity or ability to cluster uses outside the CHHA.

• Integral Part of Comprehensive Planning Process - the Activity Center Plan has been prepared as an important part of the City's comprehensive planning process; and is provided for in, and is consistent with, its Comprehensive Plan. The John's Pass Village Activity Center Plan represents the expressed objective of the city to recognize and provide for the preservation and enhancement of this vital tourist, business, and residential component of the city.

In summary, this Activity Center Plan has been prepared consistent with, and based on full consideration of, the provisions of the Countywide Rules, Section 4.2.7 and the criteria in Section 4.2.7.1 A-I.

4.2.7.2 The creation of the John's Pass Village Activity Center does not allow permitted uses of hospitals, nursing homes, convalescent homes, adult living facilities, recreational vehicles and mobile homes.

4.2.7.3 As stated above, the overall allowable density and intensity in the proposed activity center is based on the present development patterns and plans for future tourism development, and is established to be consistent with the criteria set forth in the Countywide Plan Rules.



Chapter Six

PASS BOARDWALK

PURPOSE AND APPLICABILITY OF DESIGN PRINCIPLES

This Chapter is consistent with the Urban Design Principles detailed in Section 6.2.6 of the Countywide Plan requirements and Land Use Goal 16.0 in the Countywide Plan Strategies. These design principles are particularly relevant to the Activity Center plan designation in relation to current and future transit service and the other multi-modal facilities that will serve the Activity Center. This section evaluates all the Countywide Plan Urban Design Principles (Section 6.2.6), which includes location, size, density/ intensity, connectivity, site orientation, public realm enhancements, ground floor design and use, and transition to neighborhoods. The preservation and enhancement of John's Pass Village's unique character will be identified and memorialized in the urban design principles.

The Madeira Beach Comprehensive Plan supports the recognition and enhancement of John's Pass Village through several policies:

- Policy 1.9.6 The City shall recognize John's Pass Village for its unique focal points of tourism, employment, commerce, and housing and shall encourage redevelopment/revitalization and assist in maintaining the beach community theme.
- Policy 1.9.8 Redevelopment within the area adjacent to John's Pass Village and east of Pelican Lane shall be of a type that is in character with the overall design theme of the area.
- Policy 1.9.9 The City shall allow zero lot line, cluster, or other nontraditional lot layout or site design for John's Pass Village.

EXAMINATION OF PLANNING AND URBAN DESIGN STRATEGIES

The purpose, objectives, and application of these design strategies are set forth below.

Location, Size, and Density/Intensity Standards

The location, size, and density/intensity standards proposed for John's Pass Village Activity Center are consistent with the purpose and objectives of this strategy. The density/intensity recommendations for the Activity Center do not exceed the standards or conflict with Urban Design Principles.

• The area is bounded by John's Pass and the Intra-coastal Waterway on the south and east, and the Gulf of Mexico on the west.

• Gulf Boulevard, the main north-south artery on the Gulf beaches, is identified as a "Future Secondary Transit Corridor" on the Countywide Land Use Strategy Map. Gulf Boulevard serves as the primary transit corridor for the John's Pass Village Activity Center. The Pinellas Suncoast Transit Agency bus and beach trolley services use Gulf Boulevard and directly serve the proposed Activity Center. Through the development of the Activity Center,

densities and intensities will be located along and near the future secondary transit corridor.

• The "Village" is located along and within a walking distance of ¼ to ½ mile from existing transit stops.

• The area's small size is dictated by both its geophysical boundaries and its traditional core and peripheral development pattern, which are distinguished by the six character districts with unique density/intensity standards.

• Future development will promote internal circulation for pedestrians and bicyclists and connectivity to transit service. These specific features will be examined and enhanced as part of the project review process. One of the design objectives is to better separate and direct pedestrian and vehicular movement within the "Village" for both safety and efficiency purposes.

The Madeira Beach Comprehensive Plan states the following regarding density and intensity standards:

• Policy 1.5.3 Ensure the scale of proposed development shall be appropriate to the level of accessibility with more intensive development located in those areas with high accessibility.





Connectivity

Connectivity improvements are a major objective for the Special Area Plan. Gulf Boulevard is the main artery of the Pinellas County barrier islands and links John's Pass Village to other barrier island Activity Centers. These Activity Centers provide for and encourage growth with additional transit use. The challenge and a key initiative of the Activity Center Plan is to locate and design the transit connections on Gulf Boulevard to achieve the following:

• A more visible, direct and safe connection for pedestrians to and from the Village.

• An improved connection to off-street parking to reduce automobile traffic within the Village and provide improved connection to the transit system for both automobile and bicycle travel.









Additional external access and connectivity can be achieved by providing for sidewalk and bicycle lane improvements through redevelopment - both within and peripheral to the Activity Center which will be facilitated by the proposed mixed-use and density/ intensity standards of the Plan. Internal connectivity is a focal point of the Plan and a key to its ultimate success. Among the relevant considerations to be addressed are the following:

- To establish a clear and consistent way-finding system to avoid unnecessary confusion and conflict among modes of travel.
- To establish a clear circulation pattern for automobile travel through the Village to avoid congestion and conflict.

• To recognize and provide a clear distinction through signage and entry features that will avoid unintended traffic into and through the residential neighborhoods at the east end of 129th and 131st Avenue East.

The combination of these measures will improve connectivity to and within the Village and enhance the attractiveness and utilization of public transit on Gulf Boulevard as a "Secondary Transit Corridor."

The Madeira Beach Comprehensive Plan states the following regarding connectivity:

• **Policy 1.5.5:** Promote pedestrian-oriented areas within concentrated development and activity areas.

• **Policy 1.5.7:** Minimize existing and potential traffic hazards by coordinating land use and traffic circulation decisions.

• **Objective 1.9:** Redevelopment shall be designed and constructed as orderly, planned, mixed-use development featuring pedestrian friendly design and protection of the natural environment.

Site Orientation

Site orientation is a strength of John's Pass Village – particularly along Village Boulevard and the Boardwalk. The purpose of focusing on site orientation is to create a convenient, safe, and comfortable pedestrian experience in relationship to the buildings that adjoin the public right-of-way or building entryway.

Many buildings in the Traditional Village, Boardwalk, and Commercial Core Character Districts are oriented towards the pedestrian. The photos on this page show an example of a pedestrian-oriented front facade with parking on the ground level and limited business and temporary lodging access through the alley in the back of the building. This is an ideal example of site orientation. The pedestrian is unaware of the parking in the back of the building and is able to interact with the ground level of the building. Most buildings within the Traditional Village have ground-level and some secondlevel commercial businesses with limited parking in the rear of the property and public street parking in the front of the building. Pedestrians are encouraged to visit stores through the wide tree-lined sidewalks. In the Boardwalk Character District, the ground level is mainly reserved for boating and open restaurant use, while the second level commercial opens on the boardwalk. This encourages pedestrians to walk along the boardwalk

and visit shops. See the next page with examples of site orientation within the Traditional Village, Boardwalk, and Commercial Core Character Districts.

The resort residential area along Gulf Boulevard has good visual access from this main travel corridor, while its individual buildings are more frequently interrupted by automobile access and parking – a characteristic that







Traditional Village: shaded walking area, wide sidewalks, parking in rear and public parking in front.



Boardwalk: access on the boardwalk with restaurant seating along Boardwalk: shops and restaurant access on the boardwalk and the boardwalk.



Commercial Core: pedestrian activity surrounding a camouflaged parking garage



docks with restaurant seating and boating excursions. Page 57

detracts from its site orientation. Its improvement will be the focus of future redevelopment project review.

Additional attention will be given to the relationship of the uses in the Commercial Core District on 129th Avenue West and the "back" or east side of the uses in the Traditional Village District that abuts the Low Intensity Mixed Use District. Future redevelopment projects in the Commercial Core and Traditional Village Districts will need to recognize and seek to improve their orientation – both visual and physical – to the Boardwalk District and the John's Pass waterfront.

Overall, the scale and size of the development pattern in John's Pass Village contributes positively to building orientation, pedestrian connectivity, and the reduction in the need for on-site automobile use and parking.

The Madeira Beach Comprehensive Plan states the following regarding connectivity:

• **Policy 4.1.5.5:** Promote pedestrian-oriented areas within concentrated development and activity areas.

• **Objective 4.1.9:** Redevelopment shall be designed and constructed as orderly, planned, mixed-use development featuring pedestrian friendly design and protection of the natural environment.



Pelican Lane: rear of Traditional Village District contains dumpsters that overlook residential and resort uses in the Low Intensity Mixed Use District.





Public Realm Enhancements

The public realm refers to the publicly owned space – the public street and walkways – as well as privately owned space adjoining the rights-of-way that can be accessed and used by the public. Its purpose is to facilitate safe and convenient travel of a multi-modal nature and to create opportunities for identity and place-making.

In relationship to multi-modal travel, a strategically located transit hub that provides for transit connections to parking, bicycle and pedestrian facilities would be of great assistance in establishing the "point of entry" from the Gulf Boulevard corridor to the Village.

Within the Village, pedestrian safety and comfort will be achieved by maintaining an unobstructed means of accessing both the Traditional Village and Commercial Core Districts.

In any redevelopment initiative, the opportunity to enhance small, public landscape, and seating areas will be considered. In particular, two key focal points – one at the main pedestrian point of access to Village Boulevard, and one at the

southern terminus of Village Blvd. at 129th Avenue West – are identified as having significant place-making potential and the establishment of way-finding, public

seating and landscaping to enhance the public realm.

In the past there was an effort to create unified public realm improvements. Wayfinding signs, lights, street signs, and other features were designed









with a "fishing village" aesthetic. Some of these features still remain in the Village. There are an assortment of light features, benches, signs, and trash receptacles within the Activity Center. Efforts for a cohesive public realm are important to create a sense of place.

The Madeira Beach Comprehensive Plan states the following regarding public realm enhancements:

• **Policy 1.10.1:** The city entranceway areas shall reflect the beach community character of the community, water-related activities, and include mixed uses.

• **Policy 1.10.2:** As part of a beautification effort, the City shall cooperate with service providers and Pinellas County to establish a plan that calls for the eventual burial of all existing utility lines.

• **Policy 1.10.3:** The City shall coordinate with the Florida Department of Transportation to install landscaped medians within the Gulf Boulevard right-of-way.



A walkway to the beach in JPV Activity Center.




An example of landscaped median on Gulf Boulevard with bike lanes and a pedestrian crosswalk.

Ground Floor Design and Use

The objective of considering ground floor design and use is to provide for continuity of interaction between the public right-of-way and adjoining private use – particularly where such use is designed to serve and be oriented to the pedestrian. The utilization of ground floor space is directly related to and intended to work in concert with the previously discussed design principles of "connectivity" and "site orientation."

The current development pattern in John's Pass Village



achieves the desired objective and provides for direct, uninterrupted access and use of the ground floor of the existing structures.

Future challenges to maintain this positive feature will arise during redevelopment that involve one or more of the following characteristics:

• A building of more than one or two stories where the upper floors are to be used for purposes such as residential or temporary lodging and that will require a more public mixed use on the ground floor.

• The need to address required flood elevation and flood-proofing requirements in recognition of the Coastal High Hazard Area and flood zone designations applicable in the Village.

Given the existing development pattern and predominant ground floor design and use, new or altered development will be reviewed and required to maintain this desirable characteristic as part of the Activity Center Plan and its implementation procedures.

Transition to Neighborhoods

This planning and urban design principle is directed at recognizing and protecting the character of adjacent neighborhoods. In John's Pass Village, where the existing development pattern has been in place for many years, much of the

area on its periphery is well-established and reflects the change in type and density of use that is desirable.

To further this design principle, the Activity Center Plan has specifically provided for the Transitional District as part of the Activity Center along Gulf Boulevard at its northern terminus. This character district provides for a step-down in temporary lodging use density, as well as non-residential floor area intensity from the John's Pass Resort District.

The adjoining uses north of the Activity Center are now, or proposed to be, designated for the types of use and density/intensity governed by the existing Resort plan category and accompanying zoning standards.

Two areas warrant additional consideration as to the transition principle. The first is within the Activity



Center itself between the back or east side of the Traditional Village District that abuts Pelican Lane and the Low Intensity Mixed Use District. One means of addressing the physical appearance of the backside of the Traditional Village District uses will be to require any renovation or redevelopment of those uses to improve the building finishes and the unified collection, location, and screening of appurtenant structures and equipment. To the extent feasible in the limited space



available, landscape screening would also be desirable. Similarly, the existing and any proposed new or changed use in the Low Intensity Mixed Use District should reflect the need to distinguish and appropriately landscape the frontage along Pelican Lane from the west side of the street.

The second significant point of transition to receive additional consideration includes the exclusively residential areas at the eastern edge of the Activity Center on 129th,131st, and 133rd Avenue East. These are especially challenging locations given that their sole points of entrance/exit are through or at the northern edge of the Activity Center. The transition from the Activity Center to these residential neighborhoods will require sensitive treatment, including the type,

density/intensity, and building scale, of new or changed use at the eastern edge of the Low Intensity Mixed Use, Commercial Core and Transitional Character Districts. This transition would be further aided by a clear delineation through signage and entry features that will signify their entrance to residential neighborhoods with no separate exit. This should help reduce unintended tourist or visitor traffic into the neighborhood and the resultant traffic inefficiencies and confusion on the part of the non-resident visitors.





The Madeira Beach Comprehensive Plan states the following regarding neighborhoods, residential and commercial areas of the city:

• **Policy 1.7.3:** The City shall ensure that existing residential land uses are protected from the encroachment of incompatible activities; likewise, other land uses shall be protected from the encroachment of incompatible residential activities.

• **Policy 1.7.4:** Land development patterns shall recognize and support the preservation of neighborhoods.

• **Policy 1.7.6:** Residential land uses shall be compatible with the type and scale of surrounding land uses.

• **Policy 1.8.2**: The City shall ensure that within any mixed-use development proper separation and buffering shall be required and maintained between residential and nonresidential land uses and shall be installed when a change of use or increase in intensity occurs.

• Policy 1.8.3: The City shall promote commercial

development in areas where a projected demand for those uses exists, where the use is compatible with the surrounding area, and where existing or programmed facilities will not be overburdened by matching planned commercial land uses to the projected demand.

• **Policy 1.8.4:** Commercial land uses shall be located, in a manner which ensures the compatibility with the type and scale of surrounding land uses and where existing or programmed public facilities shall not be degraded beyond the adopted level-of-service.

• **Policy 1.8.6:** Commercial development west of Gulf Boulevard shall be limited to only those uses associated with seasonal tourist accommodations, excluding general retail uses.

• **Policy 1.8.7**: The City shall encourage touristrelated development and redevelopment to reflect the beach community character of the City.

• **Policy 1.8.10:** Ancillary commercial uses may be incorporated into the Resort Facilities Medium and Resort Facilities High land use plan categories.

• **Policy 1.8.13**: The City shall encourage the concentration and/or clustering of commercial development.

Implementation of Planning and Urban Design Principles

The foregoing planning and design principles will be applied through a combination of measures that will include the following:

The Activity Center Plan

The plan itself has articulated the general purpose, features and overall design strategies to be pursued through the adoption of the Plan and its corollary means of achievement.

Activity Center Zoning Districts


New zoning districts will be established to be consistent with and help to achieve the Plan. The new zoning districts will be established concurrent with or within one (1) year of Plan adoption and will contain more detailed and specific guidelines for new or changed development within John's Pass Village Activity Center on a project-byproject basis.

The City's Site Plan Review Process

As set forth in the zoning regulations, this review process will provide an additional means of detailed review for the urban design strategies for projects of a certain size or composition. Development Agreements will be required for density or intensity bonuses. These must go before the local Land Planning Agency (Planning Commission) and Board of Commissioners for approval.

Future Design Concept Plan

It is recommended as part of the Activity Center Plan, that a future design study be authorized to suggest specific design prototype opportunities and their composition that will address multi-modal objectives, internal vehicular and pedestrian circulation, and public realm enhancements (e.g., matching lights, way-finding signage, benches, trash receptacles).



IMPLEMENTATION STRATEGIES Chapter Seven

PLAN ADOPTION AND AMENDMENT STEPS

There are several major steps or action items that are required to adopt and implement the John's Pass Village Activity Center Plan. These major steps are outlined below.

Amendment of the City's Comprehensive Plan to Establish the Activity Center Plan Category

To adopt an Activity Center Plan and subsequently create it on the City's Future Land Use Map, the Activity Center category must first be established in the Future Land Use Element of the Comprehensive Plan. The first step in this process is to bring forward and consider an ordinance to establish the Activity Center Plan category within Section 3.3, Future Land Use Element, Policy 1.1.2 as a new Mixed-Use category of the Comprehensive Plan.

Adoption of John's Pass Village Activity Center Plan; and

Amendment of the City's Future Land Use Map to Place the Activity Center Plan Category on the Plan Map.

These two separate items require, and are comprised of the subparts or incremental steps that include the following:

> • Recommendation by the Local Planning Agency and action by the City Commission on first reading of an ordinance to adopt the Activity Center Plan.

> • Recommendation by the Local Planning Agency and action by the City Commission on first reading of an ordinance to amend the Future Land Use Map to designate the Activity Center Plan category on the Map.

> • Receipt and consideration of any comment by the State Department of Community Affairs on the two ordinances transmitted for review.

> • Recommendation by Forward Pinellas and action by the Countywide Planning Authority on the City's

application to approve the Activity Center Plan as the basis for an amendment to establish the Activity Center (Community Center) designation on the Countywide Plan Map and the Land Use Strategy Map.

• Approval by the City and final reading of an ordinance to adopt the John's Pass Village Activity Center Plan; and an ordinance to amend the City's Future Land Use Map to place the Activity Center Plan category on the Future Land Use Map.

AMENDMENT OF THE CITY'S CODE OF Ordinances to establish the John's Pass Village Zoning District(s)

To establish a zoning district(s) that corresponds to and assists in the administration of the Activity Center Plan, an ordinance to amend the Zoning Map and provide for the uses, standards and procedures applicable to the district will be prepared and brought forward for consideration as an amendment to Chapter 110, Zoning, Article V – Districts, of the Code of Ordinances.

Land Development Regulation/Zoning Amendment (Ordinance)

These amendments will be written and considered by the City subsequent to, and within one (1) year of adoption of the Activity Center Plan and amendment of the City's Future Land Use Plan Map, to support the implementation of the Activity Center Plan.

Transmittal to Forward Pinellas

Upon adoption of the John's Pass Village Zoning Districts, the ordinance will be sent to Forward Pinellas in fulfillment of the requirements of Sec. 6.2.3.2 of the Countywide Rules.

PROJECT REVIEW AND COORDINATION

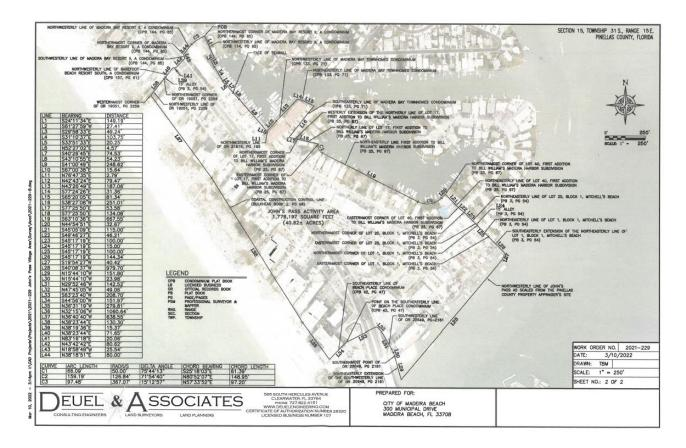
In addition to the adoption of the plan amendment and accompanying zoning regulations, an important component of the implementation process will be both individual privately - initiated redevelopment projects and public initiatives and infrastructure improvements.

Private Redevelopment Initiatives

The review and coordination of individual private development and redevelopment projects pursuant to the procedures and standards of the Activity Center Plan and the Activity Center Zoning District(s) will be an important implementation measure.

Public Initiatives and Coordination

The consideration and coordination of public investment needs and opportunities through the City's Capital Improvement Program, in conjunction with county and state resources where available, and in concert with private sector project initiatives, will be pursued as appropriate.



LEGAL DESCRIPTION:

A PORTION OF LAND LYING WITHIN SECTION 15, TOWNSHIP 31 SOUTH, RANGE 15 EAST, PINELLAS COUNTY, FLORIDA, BEING MORE PARTICULARLY DESCRIBED AS FOLLOWS:

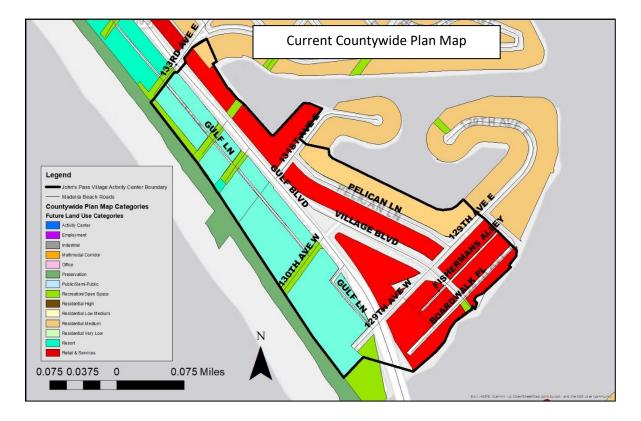
BEGIN AT THE NORTHERNMOST CORNER OF MADEIRA BAY RESORT 11, A CONDOMINIUM, AS SHOWN ON THE MAP OR PLAT THEREOF RECORDED IN CONDOMINIUM PLAT BOOK 144, PAGE 65, OF THE PUBLIC RECORDS OF PINELLAS COUNTY, FLORIDA; THENCE S24"11'34"E, ALONG THE NORTHWESTERLY LINE OF SAID MADEIRA BAY RESORT II, A DISTANCE OF 149.19 FEET TO THE FACE OF AN EXISTING SEAWALL; THENCE ALONG SAID FACE OF SEAWALL THE FOLLOWING NINE (9) COURSES: 1) S61'27'59"W, A DISTANCE OF 27.41 FEET; 2) S29"58'33"E, A DISTANCE OF 49.24 FEET; 3) S31'10'37"E, A DISTANCE OF 103.75 FEET; 4) S33'51'33"E, A DISTANCE OF 20.25 FEET; 5) N52'27'02"E, A DISTANCE OF 4.57 FEET; 6) S40'26'45"E, A DISTANCE OF 74.53 FEET; 7) S43'10'55"E, A DISTANCE OF 54.23 FEET; 8) S41'00'49"E, A DISTANCE OF 0F 248.62 FEET; 9) S67'00'38"E, A DISTANCE OF 15.64 FEET TO A POINT ON THE NORTHWESTERLY LINE OF THE PROPERTY DESCRIBED IN OFFICIAL **RECORDS BOOK 21876, PAGE 195, OF THE PUBLIC RECORDS OF PINELLAS** COUNTY, FLORIDA; THENCE N76'47'35''E, ALONG SAID NORTHWESTERLY LINE, A DISTANCE OF 2.79 FEET TO A POINT ON THE NORTHWESTERLY LINE OF MADEIRA BAY TOWNHOMES CONDOMINIUM AS SHOWN ON THE MAP OR PLAT THEREOF RECORDED IN CONDOMINIUM PLAT BOOK 133, PAGE 71, OF THE PUBLIC RECORDS OF PINELLAS COUNTY, FLORIDA; THENCE ALONG SAID NORTHWESTERLY LINE THE FOLLOWING TWO (2) COURSES: 1) N42'43'24"E, A DISTANCE OF 79.47 FEET; 2) N43'26'49"E, A DISTANCE OF 187.06 FEET TO THE NORTHEASTERLY LINE OF SAID MADEIRA BAY TOWNHOMES CONDOMINIUM; THENCE ALONG SAID NORTHEASTERLY LINE THE FOLLOWING TWO (2) COURSES: 1) S77'24'26''E, A DISTANCE OF 31.36 FEET; 2) S65'20'05''E, A DISTANCE OF 81.34 FEET TO A POINT ON THE SOUTHEASTERLY LINE OF SAID MADEIRA BAY TOWNHOMES CONDOMINIUM; THENCE S38'27'08"W, ALONG SAID SOUTHEASTERLY LINE, A DISTANCE OF 251.01 FEET TO A POINT ON THE WESTERLY EXTENSION OF THE NORTHERLY LINE OF LOT 17, FIRST ADDITION TO BILL WILLIAM'S MADEIRA HARBOR SUBDIVISION AS SHOWN ON THE MAP OR PLAT THEREOF RECORDED IN PLAT BOOK 25, PAGE 67, OF THE PUBLIC **RECORDS OF PINELLAS COUNTY, FLORIDA; THENCE S77'25'50''E, ALONG SAID** WESTERLY EXTENSION, A DISTANCE OF 53.58 FEET TO THE NORTHERNMOST CORNER OF SAID LOT 17; THENCE CONTINUE S77'25'50"E, ALONG THE NORTHERLY LINE OF SAID LOT 17, A DISTANCE OF 134.08 FEET TO THE EASTERNMOST CORNER OF SAID LOT 17, SAID POINT ALSO BEING ON THE NORTHEASTERLY LINE OF SAID FIRST ADDITION TO BILL WILLIAM'S MADEIRA HARBOR SUBDIVISION; THENCE ALONG SAID NORTHEASTERLY LINE THE FOLLOWING FOUR (4) COURSES: 1) ALONG THE ARC OF A CURVE CONCAVE TO THE NORTHEAST AN ARC LENGTH OF 66.09 FEET, SAID CURVE HAVING A RADIUS OF 50.00 FEET, A CENTRAL ANGLE OF 75'44'13", AND A CHORD BEARING S25'18'03"E, A DISTANCE OF 61.39 FEET; 2) S63'10'36"E, A DISTANCE OF 667.55 FEET; 3) ALONG THE ARC OF A CURVE CONCAVE TO THE NORTH AN ARC LENGTH OF 159.19 FEET, SAID CURVE HAVING A RADIUS OF 126.84 FEET, A CENTRAL ANGLE OF 71'54'40", AND A CHORD BEARING N80'52'07"'E, A DISTANCE OF 148.95 FEET; 4) N44'54'51 "E, A DISTANCE OF 32.67 FEET TO THE NORTHERNMOST CORNER OF LOT 40 OF SAID FIRST ADDITION

TO BILL WILLIAM'S MADEIRA HARBOR SUBDIVISION; THENCE S45'05'09"E, ALONG THE NORTHEASTERLY LINE OF SAID LOT 40, A DISTANCE OF 115.00 FEET TO THE EASTERNMOST CORNER OF SAID LOT 40; THENCE S49'46'27"'E, A **DISTANCE OF 46.21 FEET TO THE NORTHERNMOST CORNER OF LOT 20, BLOCK** 1, MITCHELL'S BEACH, AS SHOWN ON THE MAP OR PLAT THEREOF RECORDED IN PLAT BOOK 3, PAGE 54, OF THE PUBLIC RECORDS OF PINELLAS COUNTY, FLORIDA; THENCE S45' 17' 19"E, ALONG THE NORTHEASTERLY LINE OF SAID LOT 20, A DISTANCE OF 100.00 FEET TO THE EASTERNMOST CORNER OF SAID LOT 20; THENCE CONTINUE S45'17'19"E, ACROSS THE 15 FOOT ALLEY BETWEEN LOT 20 AND LOT 1, BLOCK 1 OF SAID MITCHELL'S BEACH, A DISTANCE OF 15.00 FEET TO THE NORTHERNMOST CORNER OF SAID LOT 1; THENCE \$45'17'19"E, ALONG THE NORTHEASTERLY LINE OF SAID LOT 1, A DISTANCE OF 100.00 FEET TO THE EASTERNMOST CORNER OF SAID LOT 1; THENCE S45'17'19"E, ALONG THE SOUTHEASTERLY EXTENSION OF THE NORTHEASTERLY LINE OF SAID LOT 1, A DISTANCE OF 144.34 FEET TO THE NORTHWESTERLY LINE OF JOHN'S PASS AS SCALED FROM THE PINELLAS COUNTY PROPERTY APPRAISER'S WEBSITE; THENCE ALONG SAID NORTHWESTERLY LINE THE FOLLOWING TWO (2) COURSES: 1) S19'54'27''W, A DISTANCE OF 40.42 FEET; 2) S40'08'37"W, A DISTANCE OF 979.70 FEET TO A POINT ON THE SOUTHEASTERLY EXTENSION OF THE SOUTHWESTERLY LINE OF THE **PROPERTY DESCRIBED IN OFFICIAL RECORDS BOOK 20649, PAGE 2161, OF THE** PUBLIC RECORDS OF PINELLAS COUNTY, FLORIDA; THENCE N15'44'10"W, ALONG SAID SOUTHEASTERLY EXTENSION, A DISTANCE OF 151.80 FEET TO THE SOUTHERNMOST CORNER OF PROPERTY RECORDED IN SAID OFFICIAL **RECORDS BOOK 20649, PAGE 2161; THENCE ALONG THE SOUTHWESTERLY** LINE OF THE PROPERTY DESCRIBED IN SAID OFFICIAL RECORDS BOOK 20649, PAGE 2161, THE FOLLOWING THREE (3) COURSES: 1) N15'44'10"W, A DISTANCE OF 23.98 FEET; 2) N29'52'46"W, A DISTANCE OF 142.52 FEET; 3) N47'45'05"W, A DISTANCE OF 49.06 FEET; THENCE DEPARTING SAID SOUTHWESTERLY LINE, S63'23'40"W, A DISTANCE OF 208.70 FEET TO A POINT ON THE SOUTHEASTERLY LINE OF BEACH PLACE CONDOMINIUM AS SHOWN ON THE MAP OR PLAT THEREOF RECORDED IN CONDOMINIUM PLAT BOOK 42, PAGE 47, OF THE PUBLIC RECORDS OF PINELLAS COUNTY, FLORIDA; THENCE S44'56'00"W, ALONG SAID SOUTHEASTERLY LINE, A DISTANCE OF 151.97 FEET TO A POINT

ON THE COASTAL CONSTRUCTION CONTROL LINE AS RECORDED IN BULKHEAD BOOK 2, PAGE 98, OF THE PUBLIC RECORDS OF PINELLAS COUNTY, FLORIDA; THENCE ALONG SAID COASTAL CONSTRUCTION CONTROL LINE THE FOLLOWING THREE (3) COURSES: 1) N36'31'19"W, A DISTANCE OF 279.81 FEET; 2) N32'15'06''W, A DISTANCE OF 1060.64 FEET; 3) N36'40'40''W, A DISTANCE OF 638.55 FEET TO THE WESTERNMOST CORNER OF THE PROPERTY DESCRIBED IN OFFICIAL RECORDS BOOK 19051, PAGE 2259, OF THE PUBLIC **RECORDS OF PINELLAS COUNTY, FLORIDA; THENCE N38'23'44''E, ALONG THE** NORTHWESTERLY LINE OF THE PROPERTY DESCRIBED IN SAID OFFICIAL RECORDS BOOK 19051, PAGE 2259, A DISTANCE OF 130.30 FEET TO THE NORTHERNMOST CORNER OF SAID PROPERTY; THENCE N38'19'36''E, ACROSS A 15' ALLEY BETWEEN LOT 10 AND LOT 11, BLOCK 6, MITCHELL'S BEACH AS SHOWN ON THE MAP OR PLAT THEREOF RECORDED IN PLAT BOOK 3, PAGE 54, OF THE PUBLIC RECORDS OF PINELLAS COUNTY, FLORIDA, A DISTANCE OF **15.37 FEET TO A POINT ON THE NORTHWESTERLY LINE OF BAREFOOT BEACH** RESORT SOUTH, A CONDOMINIUM, AS SHOWN ON THE MAP OR PLAT THEREOF **RECORDED IN CONDOMINIUM PLAT BOOK 157, PAGE 61, OF THE PUBLIC RECORDS OF PINELLAS COUNTY, FLORIDA; THENCE ALONG SAID** NORTHWESTERLY LINE THE FOLLOWING TWO (2) COURSES: 1) N38'23'44"E, A DISTANCE OF 71.65 FEET; 2) N83'16'18"'E, A DISTANCE OF 20.06 FEET; THENCE DEPARTING SAID NORTHWESTERLY LINE, N43'42'42"E, A DISTANCE OF 80.62 FEET TO A POINT ON THE SOUTHWESTERLY LINE OF MADEIRA BAY RESORT II, A CONDOMINIUM AS SHOWN ON THE MAP OR PLAT THEREOF RECORDED IN CONDOMINIUM PLAT BOOK 144, PAGE 65, OF THE PUBLIC RECORDS OF **PINELLAS** COUNTY, FLORIDA; **THENCE** N18'58'49''W, ALONG SAID SOUTHWESTERLY LINE, A DISTANCE OF 25.54 FEET TO THE WESTERNMOST CORNER OF SAID MADEIRA BAY RESORT II; THENCE ALONG THE NORTHWESTERLY LINE OF SAID MADEIRA BAY RESORT II THE FOLLOWING TWO (2) COURSES: 1) N38' 18'51 "E, A DISTANCE OF 80.00 FEET; 2) ALONG THE ARC OF A CURVE CONCAVE TO THE SOUTHEAST AN ARC LENGTH OF 97.48 FEET, SAID CURVE HAVING A RADIUS OF 367.07 FEET, A CENTRAL ANGLE OF 15'12'57", AND A CHORD BEARING N57'33'52"E, A DISTANCE OF 97.20 FEET TO THE POING OF BEGINNING.

CONTAINING 1,778, 197 SQUARE FEET, (40.82 ACRES) MORE OR LESS.

EXHIBIT C



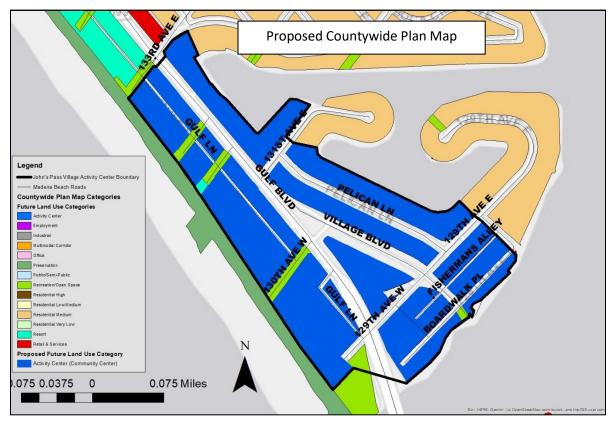


EXHIBIT D

