
# Detention Basin Site Tours


# HIRAM LEWIS PARK, WINDSOR CA & LAKE PARK, NAPA CA

FRIDAY, OCTOBER 25, 2013


# Hiram Lewis Park (HLP): Windsor, CA




## HLP: Entry from Parking Lot




# HLP: Ball field Backstop




# HLP: View from infield across park




#### HLP: Field with berms and houses




#### HLP: Perimeter Berm & Houses




#### HLP: Creek next to Park and the Overflow basin



#### HLP: Inflow from Creek to Field




## HLP: Playing Fields, Tennis Courts, berm, houses




## HLP: Path transition along berm




# Lake Park (LP) Detention Basin: Napa, CA



## LP: Stepped levels=typically dry playground area




#### LP: View from basin floor to street level



## LP: Drainage Basin Warning Signage




## LP: Children in Basin Field Below Playground




## LP: Intake Pipe to Pump Station (behind)



### LP: 2 Steps from Basin Floor to Street Level




### LP: 2 Steps from Basin Floor to Street Level



### LP: 1 Step from Basin Floor to House Level (5/1)



# LP: Top of Berm Looking to Floor (5/1 slope)



## LP: Top of Berm Looking Across Park

